# ANNUAL REPORT 2014-2015





# BIRBAL SAHNI INSTITUTE OF PALAEOBOTANY, LUCKNOW

An Autonomous Institute under Department of Science & Technology Government of India, New Delhi We are grateful to The Department of Science and Technology, Government of India, New Delhi, to the Governing Body and the Research Advisory Council of the Institute for continued support and guidance



# BIRBAL SAHNI INSTITUTE OF PALAEOBOTANY, LUCKNOW

An Autonomous Institute under Department of Science & Technology Government of India, New Delhi

#### © BIRBAL SAHNI INSTITUTE OF PALAEOBOTANY, LUCKNOW - 226 007, (U.P.), INDIA

#### Published by

The Director Birbal Sahni Institute of Palaeobotany 53, University Road Lucknow-226 007, Uttar Pradesh INDIA

Phone	:	+91-522-2740470/ 2740439/ 2740011/ 2740865
Fax	:	+91-522-2740485/ 2740098
E-mail	:	director@bsip.res.in; directorbsip@gmail.com
		bsip_rpcc@yahoo.in
Website	:	http://www.bsip.res.in
ISSN No	:	0972 - 2726

Compiled & Edited by	:	Dr. B.D. Singh
Support	:	Mr. Madhukar Arvind, Mr. S. Rashid Ali Administration
Visuals	:	Scientists & Photography Unit

Cover :

Khalsi palaeolake sequence, Ladakh Trans-Himalaya. 34°20.03'N, 76°52.54'E; Altitude 3287 m, 20 m lacustrine deposit at ~150m from the present day Indus river level (~14690 yr to 5000 yrs BP). Soft-sediment deformation structure recorded at 11020 yrs BP.

&







Prof. Birbal Sahni, FRS established the Institute in the year 1946 for development of the science of palaeobotany visualizing its potential to understand the origin and evolution of plant life, and to use the knowledge of fossil plants in resolving various geologic problems, including exploration of fossil fuels. The institute is named after him as the Birbal Sahni Institute of Palaeobotany (BSIP). It is devoted to develop both basic and applied aspects of palaeobotany, and has adopted an integrated and multidisciplinary approach for fulfilling its aims and objectives:

- > to develop palaeobotany, including palaeopalynology, in all its botanical and geological aspects,
- > to constantly update the data for interaction with allied disciplines,
- to co-ordinate with other knowledge centres in areas of mutual interest, such as early life, exploration of fossil fuels, vegetation dynamics, climatic modelling, conservation of forests, etc., and
- > to disseminate palaeobotanical knowledge.

BSIP's main mission is to achieve excellence in R&D work through a dedicated scientific team and continuous development of palaeobotany through integrated scientific approach with innovative ideas in basic and applied research; interpret the data gathered in relation to plant life evolution and geological processes, and to understand environmental evolution through time.

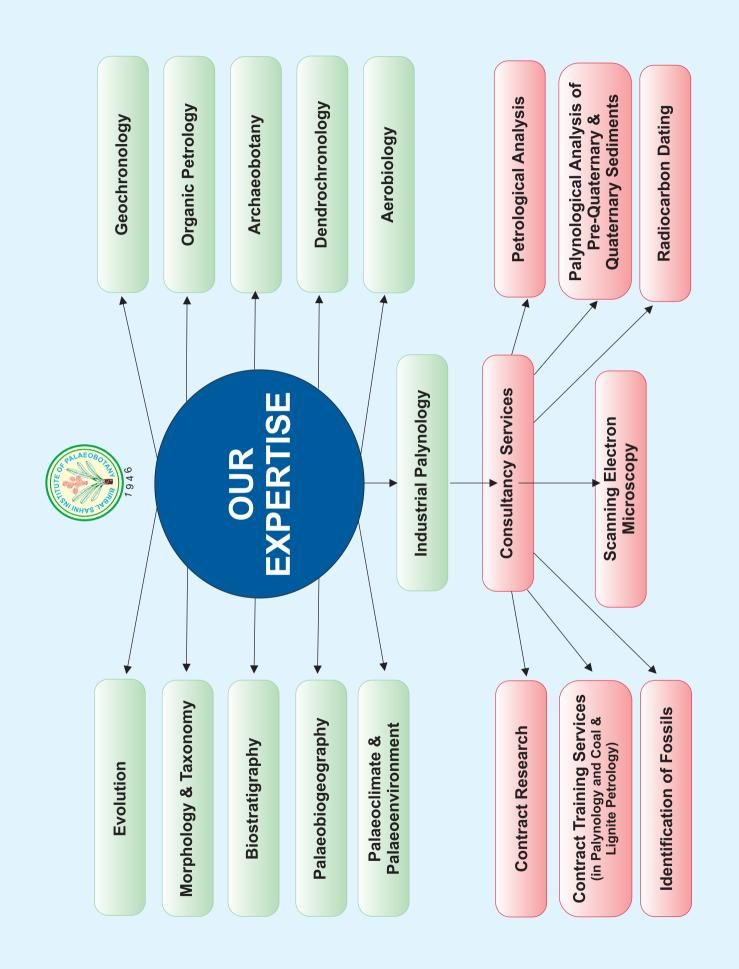
Initially, the Institute laid emphasis on fundamental aspects of Indian fossil floras. Later, the research activities were diversified to include biostratigraphic dating, correlation of surface and subsurface sediments, and exploring areas favourable for fossil fuel deposits. The main research work is concerned with the understanding of plant evolution through geological time. Emphasis has been laid to derive knowledge about the diversification of Precambrian life, diversity, distribution and inter-basinal correlation of Gondwana and Tertiary floras, coal/lignite quality and to understand the interaction between the climate and change of vegetation in Quaternary Period.

The palaeofloristic scenarios of bygone eras help us figuring out the past climatic and environmental changes. But it is important to tag these climate change events to a time scale. Scientists also study tree-rings to deduce palaeomonsoon/climate. Dating and study of samples of archaeobotanical interest is critical to understand the evolution of culture and civilization. Work is also done on the organic petrology to evaluate the quality of lignites/ coals for their economic utilization, besides depositional conditions. The samples for all these studies are collected from all over the globe including polar (Arctic/Antarctic) regions.

The museum of the Institute is a rich repository of fossils collected from India and received from all over the world. A special attraction is the foundation stone with 77 fossils embedded by Prof. Sahni which was laid by Pt. Jawaharlal Nehru in 1949. The Institute boasts of one of the richest collection of literature on the subject. It has a herbarium for offering comparison between the past and present vegetation. It also has the radiocarbon dating laboratory, the only such national facility in the country. The TL/OSL system has recently been added for precise dating of archaeological artefacts and Quaternary sediments. The Institute holds national/international scientific meets from time to time, and publishes catalogues, atlases, etc. on special occasions, besides an international journal *The Palaeobotanist* periodically.

The Institute is presently functioning as an autonomous research organization under the Department of Science and Technology (DST), Ministry of Science and Technology, Government of India.

"here we study not only fossil plants but also the rocks in which they are found" – Birbal Sahni (April 03, 1949)



# CONTENTS

Forewordi				
Research Highlightsii				
Foundation Day1				
Founder's Day2				
Conference on Quaternary Climate Change				
Conference on Gondwana Evolution				
Outreach Activities				
Research				
Project Work9				
Work other than Institute Projects				
Collaborative Work				
Sponsored Projects60				
Research Papers Published				
General Articles/Reports Published				
Papers presented at Conferences/Seminars/Workshops73				
Deputation to Conferences/Seminars/Workshops				
Training/Study Visits				
Workshop on Phylogenetic Biology				
Lectures Delivered				
Consultancy/Technical Support Rendered				
Recognition				
Representation in Committees/Boards				
Ph.D. Programmes				
Units				
Publication100				
Knowledge Resource Centre101				
Museum102				
Electronic Data Processing103				
Scanning Electron Microscopy103				
Section Cutting Workshop103				
Distinguished Visitors				
Activities in Official Language				
Governing Body1				
Research Advisory Council				
Finance & Building Committee				
Staff11				
Appointments				
Reservations and Concessions112				
Obituary113				
Auditor's Report				



**Central Public Information Officer** Dr. B.D. Singh, Scientist-F Vigilance Officer Dr. C.M. Nautiyal, Scientist-E (till 03.11.2014) Dr. Mukund Sharma, Scientist-F (w.e.f. 01.12.2014) **Women's Forum** Dr. Alpana Singh, Scientist-F

# Foreword



I am immensely pleased to present the 2014-15 Annual Report of the Birbal Sahni Institute of Palaeobotany (BSIP), a unique Institute solely dedicated to research in palaeosciences with a focus on the evolution of plants, ecosystems, climates and other related aspects. This document provides a glimpse of our achievements and growth trajectory, and the future directions.

The challenge ahead is to transform BSIP into a thriving, global centre of research in palaeosciences. I am confident that the recent and ongoing efforts will bring about the long-felt transformational changes in BSIP that are in tune with the times and that will offer exciting and diverse research opportunities in the vast field of palaeosciences. Owing to its strong interface with a number of disciplines, the spectrum of scientific issues and themes in palaeosciences is truly vast and to achieve this potential fully is not easy. With available resources and constraints, BSIP is striving hard to successfully deal with this challenge. A major current thrust is on addressing research problems in palaeosciences with multi- and interdisciplinary approaches and, to this end, sincere efforts are currently being made to develop a variety of new analytical facilities at BSIP. Efforts in this direction will continue, and I hope to develop in-house expertise even in areas as diverse as magnetic stratigraphy, molecular phylogenetics and modelling. With support from our technical and administrative staff, I am quite certain that BSIP, with its large, hard-working and enthusiastic workforce of scientists will go from strength to strength in the coming months and years.

I record my sincere thanks and acknowledgement for the dedicated efforts made by the Research Development and Coordination Cell (RDCC) of the Institute with generous support from other scientists as well as the technical and administrative sections of the Institute, in producing this document. I also extend my sincere thanks for the constant encouragement and support I received from the Department of Science and Technology (DST), Govt. of India and the Governing Body and Research Advisory Council of the Institute. I am especially grateful to Prof. Deepak Pental, Chairman, Governing Body for unstinted support and personal attention both in administrative and scientific matters of the Institute. On behalf of BSIP, I look forward to the continued support from all of the above in days to come.

Inail

(Sunil Bajpai) Director

# **Research Highlights**

Birbal Sahni Institute of Palaeobotany (BSIP), established in 1946, is devoted to development of both fundamental and applied aspects of Palaeobotany and allied Earth System Sciences, especially focusing on past plant life, palaeoclimate and palaeobiogeography. Research on Palaeobotany and allied disciplines is being conducted on sedimentary sequences from Archaean to Recent (3200 Ma to 400 AD) with an integrated and multidisciplinary approach. To achieve the targets of the XII Five Year Plan, 14 research projects have been initiated under the umbrella of eight identified Thrust Areas, besides documentation and digitization of data. Some of the significant outcome of scientific research during the year 2014-2015 is summarized as under:

#### 1. Early life and environment: Evidence from Indian Precambrian basins

- Indication of the presence of cm-sized Ediacaran age seaweed in the Marwar Supergroup, based on the study of enigmatic tubular structures closely associated with the Microbially Induced sedimentary structures on the bedding planes of Sonia Sandstone (Rajasthan).
- Record of large sized coccoidal microfossils from the Salkhan Limestone of Semri Group (Vindhyan Supergroup); suggesting the morphological shift in the biosphere in prokaryotic forms around Late Palaeoproterozoic to Early Mesoproterozoic.
- 2. Phanerozoic terrestrial and coastal ecosystems: Biostratigraphical, palaeoenvironmental, palaeoecological and palaeobiogeographical aspects
  - Reconstruction of Late Permian ecosystems from the Jhingurdah Colliery of Singrauli Coalfield (MP) indicates that semi-arid climatic conditions did not allow the Glossopterids to blossom as is evidenced by the fact that the entire flora is completely devoid of fructifications.
  - Investigation of megafloral assemblage from the Pali Formation (near Pali village, MP) indicates the presence of both pteridophytes and gymnosperms including the orders Filicales and Glossopteridales.
  - Record of pteridophytes (sphenopsid order Equisetales) and gymnosperms (Glossopteridales) megafloral assemblage from the Weller Formation of Allan Hills (Antarctica) shows close similarity with the Late Permian assemblages of India, South Africa and Australia.
  - Discovery of *Sahniophyllum* gen. nov. with ribbon shaped leaves arranged in rosette with parallel venation from the Gangapur Formation (Pranhita-Godavari Graben) substantiates evolution of angiosperms on Indian sub-continent.
  - Identification of two new permineralised gymnospermous woods- *Araucarioxylon wagadensis* and *Podocarpoxylon gangtabetensis* from the Gangta bet (Kachchh).
  - First unequivocal report of insect-plant interactions (as disc-like galls on corystosperm leaf– *Dicroidium hughesii*) from the Triassic succession (Parsora Formation) of peninsular India.
  - Documentation of the spores-pollen assemblages from the Palaeozoic sequences of Godavari Valley (AP), Ib-River (Odisha), Jharia (Jharkhand), Sohagpur and Johilla (MP), and Ramkola-Tatapani (Chhattisgarh) coalfields in order to work out their significance in biostratigraphical and palaeoenvironmental interpretations.
  - Record of the conspicuous spheroidal inclusions in saccate gymnosperm pollen grains from the Late Permian (±253-275 Ma) sediments of the Godavari Valley indicates that those pollen grains represent highly likely host substrates and habitats for microorganisms.
  - First report of palynoassemblage from the Fenestella Shale Formation (Carboniferous) of Gund village (Banihal, Kashmir); showing dominance of monosaccates grains, and comparable with the Early Permian palynoassemblages of peninsular India.
  - Record of microscopic charcoal from the sediments exposed along the Khari Nadi (near Bhuj, Gujarat) provides direct evidence of wildfire on the vegetation existed during the Early Cretaceous.
  - First report of fossil leaves, one identified as *Bauhinia* (family Fabaceae), in amber from NE India collected

from the Bhuban Formation (Early-Middle Miocene) of Surma Group exposed in Thingdawl Hmar Veng quarry, Mizoram.

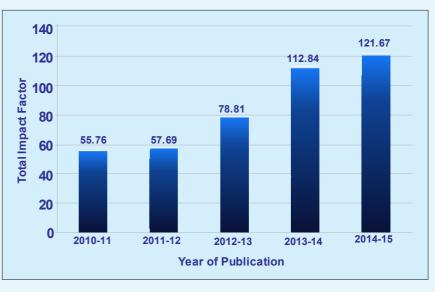
- Description of a fossil fruit *Cocos (Cocos nucifera* L.) of the Arecaceae from the Early Eocene sediments of Tarkeshwar lignite mine, Cambay Basin (Gujarat). It supports the equatorial position of Indian subcontinent at the time of deposition, and coastal conditions in the region in contrast to arid to semi-arid climate prevailing there at present.
- Discovery of around 65 million years old palm leaves (Sabalites dindoriensis) from Dindori district (MP).
- Indication of the presence of the Thanetian-Ypresian boundary, due to the appearance of dinoflagellate cyst- *Apectodinium homomorphum*, whereas the appearance of *Homotryblium floripes* may point to the Ypresian-Lutetian boundary in the lower part of Panandhro lignite mine succession (Kachchh Basin).
- Abundant record of a colonial alga *Botryococcus braunii* from the lignite-bearing successions of Gurha (Rajasthan) and Surkha (Gujarat) mines helps in recognizing petroliferous organic deposits in western India.
- Documentation of Maastrichtian fresh water diatom genera from the Naskal Intertrappean bed reflects evolutionary shift of the habitat from saline to the freshwater environment.
- 3. Integrative marine micropalaeontology: Focus on high resolution biostratigraphy, sea level changes, palaeo-oceanographic and palaeoclimatic events
  - Demarcation of a distinct vegetational turnover from palm dominated rain forest during the pre-CIE to highly diversified dicotyledonous megathermal rain forest during the 'body' of the CIE and post-CIE interval, based on continental palynomorphs from the Palaeocene-Eocene succession of Jathang, East Khasi Hills (Meghalaya).
  - Assignments an Oxfordian-Upper Kimmeridgian age to the Katrol Formation exposed in Gangeshwar dome (Kachchh Basin), based on calcareous nannofossils.
  - Identification of Rhodoliths formed by Sporolithoid, Mastophoroid and Melobesioid non-geniculate coralline red algae, in thin section of the samples from late Middle Miocene (Long Formation) of Hut Bay, Little Andaman Island.
- 4. Organic petrology: Characterization of solid fossil fuel for depositional and utilizational aspects
  - Characterization of the Tertiary lignites from Khadsaliya (Saurashtra Basin) and Matasukh (Rajasthan Basin) mines, and Permian coal from Ashtona area (Yeotmal district, Wardha Basin).
  - Indication of the potential of lignite-bearing sequences to produce oil/gaseous hydrocarbons, based on the types of organic matter and TOC contents.

#### 5. Quaternary palaeoclimate reconstructions, vegetation dynamics and relative sea level changes

- Recognition of four distinct phases of vegetation succession, contemporary climate and human occupation in Karimganj district situated at Indo-Bangladesh border for the last 5,000 yrs BP (covering the Mid-Holocene), based on the palyno-chronological records.
- Documentation of the vegetation shifts and concurrent climatic events in the region of southern MP since the last 7,467 cal yr BP, based on the pollen, organic/inorganic carbon ratio and moisture content analyses of sediments profile from Simariya Tal (Chhindwara district).
- Evidence showing the mangrove/estuarine ecosystem since 6-3 ka in the north-eastern part of present day Krishna River Delta; indicating palaeo-shoreline about 8-10 km inland from the present shoreline.
- Recovery of *Melastoma* pollen along with cerealia and *Brassica* indicates the forest deterioration and human activity in the Garobada area of west Garo Hills (Meghalaya).
- Recognition of three phases of lake formation in the 136 km stretch between Nimo and Batalik along the Indus River in Ladakh, as Lamayuru, Rizong, and Khalsi-Saspol palaeolakes, having the highest lake levels. The lake formation is attributed to deglaciation after the LGM and Holocene warming.
- Comparison between monsoonal rainfall, MAT and palaeoatmospheric  $CO_2$  with floral dynamics since last ~50 ka of the Darjeeling foothill region, eastern Himalayas indicates that the fluctuations in plant succession were mainly driven by monsoonal variations.

- Reconstruction of standardized precipitation index (SPI), a drought index using tree-ring width chronologies of Himalayan cedar (*Cedrus deodara*) prepared from two ecologically homogeneous settings in Kumaun region, extending 7-month SPI of May (SPI7-May) back to 1720 CE.
- Preparation of 180 years long tree-ring width chronology (spanning A.D. 1824-2003) of *Toona ciliata* Roem. (Toon) from the subtropical wet hill forests of Kalimpong, Eastern Himalaya.
- 6. Domestication of plants, early farming and ecosystem dynamics during Holocene/ Anthropocene
  - Evidence for the exploitation of botanical resources by ancient settlers through remains from ancient site Maner (Patna district, Bihar) and from Rajdhani (Maharajganj district, UP) in Ganga Plain.
- 7. Geochronological and geochemical parameters for high resolution dating, correlation, palaeoclimatic, tectonic and provenance studies
  - Dating of sediment samples from the archaeological sites and lake shores and also the standard and background samples.
  - Installation of the Thermo Luminescence/Optically Stimulated Luminescence (TL/OSL) system, useful for dating of the Quaternary sediments and archaeological artefacts.
- 8. India-Asia collision and Himalayan uplifts: palaeobotanical and associated biotic signatures from sedimentary records of western Himalaya
  - Recovery of foraminifers, palynomorphs and certain microfaunal elements from the rocks of Indus Tsangpo Suture Zone.

Integrated collaborative research activities in several spheres with institutions in India and abroad (Brazil, China, Germany, Nepal, Netherlands, UK, USA, etc.) have helped to expand scientific knowledge. The collective research efforts are expressed in the form of 104 published papers. Three Ph.D. degrees were awarded during the year. Three scientists were deputed abroad (China, Germany) under Inter-academy Exchange Programme of INSA, and two scientists under Indo-Brazilian DST sponsored project. One scientist was awarded Post-Doctoral Fellowship to work at the Geosciences Institute, University of Sao



Cumulative Impact Factor of Published Research Papers

Paulo (Brazil). Eleven scientists were deputed for attending various conferences abroad (in Canada, China, France, Japan, Nepal, New Zealand, Russia, Spain, USA and Vietnam). Thirty-five scientists, 3 Birbal Sahni Research Scholars, and 5 Project Fellows were deputed to attend various national and international conferences/ workshops held in the country. About 135 research papers were presented in these scientific meetings at different centers of India and abroad.

An international conference on *Current Perspectives and Emerging Issues in Gondwana Evolution* was successfully organized during February 2015. The conference was attended by scientists from seven countries. A national conference on *Quaternary Climate Change: New Approaches and Emerging Challenges*" was also successfully hosted during December 2014 in which researchers from seventeen institutions of the country were participated. It also included two foreign delegates from Nepal and Bangladesh. Besides, a workshop on *Phylogenetic Biology* was also organized in the Institute, conducted by Prof. R. Geeta of Department of Botany, University of Delhi during March 2015. Under a MoU between Indira Gandhi National Centre for Arts (New Delhi) and BSIP, a one day multidisciplinary *Orientation Workshop on Rock Art* was conducted in December 2014.



### **Foundation Day**

The Institute observed its 68<sup>th</sup> Foundation Day on September 10, 2014. On this occasion Chief Guest Shri Harbans Singh, Director General, Geological Survey of India (GSI), Kolkata praised the unique contribution of Prof. Birbal Sahni in the form of this Institute and said that in this age of inter-disciplinary sciences, palaeobotanical data are becoming extremely useful in interpreting the past climate changes. He added that we can learn a lot from the acquired knowledge about the past vegetation which can also guide us in choosing the suitable agricultural practices for the given circumstances. He said that all scientific disciplines are interlinked today and this relationship is essential to achieve the common goal of all the sciences which is welfare of the society, country and the world. Shri Singh invited BSIP to come up with more proposals of collaboration with GSI.

Shri S.K. Sharma, Dy. Director General and Head of the Northern Region GSI, Lucknow briefed about the International Geological Congress (IGC). GSI is a big stakeholder in this event to be held in Noida in 2020 which will be 56 years after the last time it was held in India in 1964. He informed that the IGC is held every 4<sup>th</sup> year and it was in 2012 meeting at Brisbane, Australia that India's bid was accepted. The event is being coordinated by the Ministries of Mines and of Earth Sciences. Many guests and scientists from outside the Institute attended the function.





## **Founder's Day**

The Institute celebrated its Founder Professor Birbal Sahni's 123<sup>rd</sup> birth anniversary on November 14, 2014. On this day, the Institute's staff and distinguished guests from other organizations offered *Pushpanjali* on the *Samadhi* of Prof. Birbal Sahni, FRS in the campus. Same day following Memorial Lectures were organized:

Prof. Nicole J. Butterfield of the Department of Earth Sciences, University of Cambridge, UK delivered

the "44<sup>th</sup> Birbal Sahni Memorial Lecture" entitled Inventing the Eukaryotic Biosphere– Convergence of Evolutionary Contingencies.

Prof. Joseph G. Meert of the Department of Geological Sciences, University of Florida, USA delivered the "60<sup>th</sup> Sir Albert Charles Seward Memorial Lecture" entitled *Rapid changes in Magnetic Field Polarity during the Late Ediacaran–Trigger for the Substrate Revolution and the Demise of the Ediacaran Fauna.* 





His Excellency Governor of Uttar Pradesh Shri Ram Naik presided over the function, who admired the multidisciplinary growth of the Institute. Dr. H.S. Das, Principal Secretary, Department of Science & Technology, Govt. of Uttar Pradesh and Director General, UP Council of Science & Technology was the Guest of Honour on the occasion. Many guests and scientists from outside the Institute attended the function. On this occasion, a number of Institute's medals were awarded to staff members.





### **Conference on Quaternary Climate Change**

A National Conference on *Quaternary Climate Change: New Approaches and Emerging Challenges*" was organized at BSIP during December 15-16, 2014. Prof. S.K. Tandon, MoES Chair Professor, Department of Earth Science, IIT Kanpur was the Chief Guest of the conference and Dr. Rupak De, Principal Chief Conservator of Forest (Wild Life) was the Guest of Honour. In all, 120 delegates participated from 17 universities/colleges from all over the country. It also included two foreign delegates from Nepal and Bangladesh.



The conference was held under six themes– 1) Vegetation succession and long-term climatic variability, 2) High-resolution palaeoclimatic change, 3) Geology and geomorphology, 4) Sea-level change and coastal environment, 5) Extreme climatic events of the past, and 6) Human habitation and cultural history. A total number of 45 papers were presented orally, and the remaining (64) papers were presented as posters on two days of the conference. Prof. Tandon, in his Plenary lecture on the topic *Twentieth Century Climate Change–Present, Past and Future* gave comprehensive account on the climate change and global warming in context to significant increase in green house gases in the atmosphere due to escalating human activities, including the widespread use of fossil fuel during the last century. He stressed on the need to reconstruct the long- and short-term climatic sequences of the past on millennial, centennial and decadal time scales using multidisciplinary approach.



Two keynote lectures were delivered by A.K. Singhvi, FNA, Physical Research Laboratory, Ahmedabad and I.B. Singh, FNA, Lucknow- two eminent scientists of the country. Prof. Singhvi emphasized on the proxy studies and the unrealistic one to one correlation of the marine and the continental records. He alerted the delegates on the mis-interpretation of the results by such one to one correlation as different depositional environments react differently to the climatic phenomena







at different spatial and temporal scales. Prof. Singh delivered his keynote on the topic "*Geoarchaeology of the middle Ganga Plain*". According to him, this vast alluvial tract was formed during the Late Pleistocene-Holocene by fluvial processes as a result of climatic variability, base-level change and tectonics.

In the recommendations, it was emphasized to undertake joint research work by the Geologists, Quaternary Palynologists, Archaeobotanists and Archeologists in collaboration with Archaeological Survey of India, State Archeology Departments, and Universities already perusing such studies. This joint venture will provide valuable information in unfolding the cultural history, initiation of agriculture practice and state of course as well as the change vegetation scenarios and landform eolution and climatic variability of the past.

A one day post-Conference field excursion highlighting the geomorphology and archeology of Lucknow region was also conducted under the expertise



of Prof. I.B. Singh, and officers of UP State Archeological Dept. All along the day, Prof. Singh explained the geomorphological processes responsible for the landscape evolution of the Lucknow region showing field evidences of  $T_1$  and  $T_2$  river terrace surfaces, signatures of palaeochannel, sedimentological characteristics of exposed cliff sections and happily satisfied queries of the participants. The last point of the excursion was Hulaskhera Archeological site wherein cultural history of past 3,000 years showing evidences of 5 different settlements including Sunga-Kushana, Gupta and post Gupta and Early-Late Medieval is preserved.

The conference was a grand success, an elite gathering of the stalwarts in Quaternary sciences all over India and the budding Quaternary scientists in making. With the recommendations of the delegates were well taken in and with the help of our sponsors, university and institutions collaborative efforts these recommendations will be made true in the coming years.





# **Conference on Gondwana Evolution**

An International Conference on *Current Perspectives and Emerging Issues in Gondwana Evolution* was successfully hosted by BSIP during February19-20, 2015 followed by post-Conference field trip from February 21-25, 2015. The Conference was attended by around 90 scientists from different countries, namely Brazil, USA, South Africa, UK, Germany and Nepal, and different parts of India including Aligarh, Amrawati, Bengaluru, Bhandara, Chandigarh, Chennai, Dehradun, Dhanbad, Ghazipur, Gwalior, Hyderabad, The first session on 'Gondwana assembly and fragmentation' included keynote lectures by Sankar Chatterjee (USA), O.P. Pandey, and Ulf Linnemann (Germany). Forest fires have lately proved to be of immense significance in palaeoclimatic interpretation and evolution of new floras. Andre Jasper's (Brazil) keynote address in Session-2 on 'Gondwana climate, sedimentation patterns and palaeoenvironments' provided an insight to the palaeobotanical approach on the Late Palaeozoic Gondwanan palaeo-wildfires. In the session, Prosenjit



Itanagar, Kharagpur, Kolkata, Nagpur, Navi Mumbai, New Delhi, Sangli, and Lucknow including Institute scientists to contribute their research findings. About 90 abstracts were published. Chief Guest Dr. S.K. Acharyya, Ex-Director General, GSI delivered Inaugural lecture on *Gondwana basin development and stratigraphy in Indian subcontinent*. There were 6 keynote lectures, 46 oral presentations distributed in four sessions and a poster session including 43 poster presentations.



Ghosh and his colleagues emphasized significance of isotopic studies in palaeoclimatic reconstructions, whereas R. Subin Prakash provided clue to the clay mineralogy and geochemistry of fine-grained clastic sediments of the Terani Formation, Cauvery Basin with implications on palaeoclimate and provenance. Abdulla Khan's presentation included sedimentological information of Denwa and Bagra formations of Satpura Gondwana Basin.



www.bsip.res.in





On Day 2, an interesting paper was presented by Etiene Fabbrin Pires (Brazil) on Geotouristic sites of Parnaíba Basin, Tocantins indicating protection of fossil sites followed by presentations by V.A. Mendhe and his team on different aspects of energy resources in Session-3. Session-4 on 'Biodiversity during Gondwana Period' was divided into three parts since there were 20 presentations in this session including both on Palaeobotany and Vertebrate Palaeontology. This session included a keynote address by Chris Cleal (UK) on plant biodiversity in deep time- a Gondwana perspective. Presentations by Rosemary Prevec provided an insight to the morphological diversity of South African glossopterid fructifications, and implications for their homologies and evolution. David Dilcher (USA) gave an account of a new monocot from Early Cretaceous of Brazil. An elaborate account of Indian Glossopteris flora was provided by A.K. Srivastava. The session also included presentations on Charophytes from Lameta Formation of Jabalpur, foraminifers from Jurassic sequence of Kutch, Late Jurassic-Early Cretaceous wood



from Nepal, and Late Cretaceous mammalian fauna from central India by Ashu Khosla, S.M. Wasim, Khum Paudayal and Omkar Verma, respectively. Ashok Sahni's keynote lecture on a unified perspective of terrestrial Jurassic and Cretaceous vertebrates from the Indian subcontinent was followed by presentations of Sanghmitra Ray and her team, Debarati Mukherjee, Saradee Sengupta, Debaji Dutta and Mohd. Shafi Bhat on Triassic vertebrates.

A post-Conference field trip was organized to the South Rewa Gondwana Basin to visit the classical sections of Late Permian Pali Formation, Anisian-Ladinian Karki Formation, Late Triassic Tiki and Parsora formations, Early Cretaceous Jabalpur Formation and Late Cretaceous Lameta Formation. The field excursion stops were Patbaba Ridge, Bara Simla, Chui Hills and Lameta Ghat, Jabalpur area; Karki, Tiki and Beohari villages, Shahdol area; and Birsinghpur Pali village and Dhaurai Hill, Birsinghpur Pali area.





# **Outreach Activities**

A multidisciplinary Orientation Workshop on Rock Art was conducted at the Institute on December 13, 2014. The workshop was a joint venture, under a MoU between Indira Gandhi National Centre for the Arts (IGNCA), New Delhi and BSIP, Lucknow. Welcoming the guests, Prof. Sunil Bajpai, Director said that rock art presents a lively example of a multidisciplinary field where BSIP can provide valuable inputs. He added that exploration and documentation is the initial step which will lead to further

investigations. The workshop was inaugurated by Dr. H.S. Das, Principal Secretary, Science and Technology, Uttar Pradesh who highlighted the significance of rock art as archive of the evolution of human race. He said that the rock art is valuable heritage and it is everyone's duty to work towards conserving rock art in our state and bring it to the knowledge of the authorities where action was needed.

The keynote address was delivered by Prof. Adiga Sundara of Mysore, who exposed the audience to the tremendous potential that rock art holds in the study of human evolution. He stated that India has

the richest collection of rock art in the world, and good work can be done if people from various disciplines get together. Dr. B.L. Malla, Project Director, Rock Art at IGNCA, gave an enlightening introduction to the subject of rock art and stated that Bhimbedka in MP is a UNESCO Heritage site, but UP may be the richest of all Indian states. He informed that 12 states are already active and UP has also now joined the stream. Dr. C.M. Nautiyal, coordinator of the workshop, outlined the plan for the workshop for UP. He said that Sonbhadra, Mirzapur, Shankargadh, Banda, Chandauli are just a few of many places in UP with sites full of rock and shelter art created by the primitive men which need documentation and scientific study.

During the technical session, Dr. Malla outlined the project. Prof. K.K. Agarwal opined that help from GSI can be valuable as they are usually the first to reach the places considered inaccessible. Prof. D.P. Tewari from Lucknow University shared his experience in rock art in the Vindhyans. In his lecture, Dr. Nautiyal introduced the radiocarbon and uranium series dating and said that with advent of AMS dating and other sophisticated equipments, it is possible to make measurements even with minute quantities of samples obtained by scraping the paint or the deposited calcite on rocks or that in the engraving. Among others who attended the workshop included Dr. Jitendra K. Singh, a rock art enthusuast from Sonbhadra, research scholars and scientists from BSIP and over three dozen PG and doctoral students from local institutions– LU and Mahila PG College at Geology, History, Anthropology departments.



The Science Day was celebrated on February 27th as Open House and with a popular lecture by Dr. Rajeev Mohan, Director (Offtg.), UP Remote Sensing Agency. Dr. Mohan spoke on Remote Sensing: For the Society. In his very well-illustrated lecture, the speaker explained the basic principles of remote sensing, and citing from the field of survey, agriculture, disaster management and wild life protection and forestry to monitor implementation of schemes, he highlighted the role of remote sensing from the societal angle. The students of Lucknow and near-by areas were also invited for the Science Day declaring it as Open House. Students and people from all walks of life visited the museum and laboratories on this day. Institute's museum continued to remain an attraction and a large number of students visited museum as well as the radiocarbon laboratory and scanning electron microscope section all through the year. Institute scientists interacted with students at various forums and delivered lectures in institutions in several cities. The scientists also participated in many events organized under state and central government programmes in UP and elsewhere spreading knowledge about science, in general, and Earth Science including Palaeobotany in particular.



Research

**Thrust Areas and Projects** 

# ThrustArea 1:EARLY LIFE AND ENVIRONMENT: EVIDENCE FROM INDIAN<br/>PRECAMBRIAN BASINS


#### **Precambrian Palaeobiology Group**

#### Project- 1.1: Palaeobiological, biostratigraphical and evolutionary aspects of the Precambrian biota: Evidence from Neoproterozoic basins of India

Investigators: Mukund Sharma, S.K. Pandey, A.H. Ansari & Bandana Dimri

Enigmatic tubular structures found on the bedding planes of the Sonia Sandstone of the Marwar Supergroup exposed in the Sursagar area, Jodhpur (Rajasthan) have been investigated. These structures are closely associated with the Microbially Induced Sedimentary Structures. Detailed morphological features, biogenecity, affinity, statistical analysis, population index, depositional environment, palaeoecology, and taphonomic interplay have been documented. Block models are constructed demonstrating the environment of deposition of the tubular enigmatic structure. On the basis of study of these components, a plausible interpretation on the origin and affinity of tubular bedding plane structure is suggested to be of benthic seaweed. These structures indicate the presence of centimeter sized Ediacaran age seaweed in the Marwar Supergroup. Various other studies have suggested the presence of the Precambrian-Cambrian transition/ boundary in the Bilara Group. Since the Cambrian trace fossils are well-documented from the Nagaur Group and Ediacaran age fossils are recorded from the Jodhpur Group, the carbonate succession lying in between the two groups is the most likely succession to possess Pc-C boundary.

Closely spaced carbonate samples have been collected on the measured sections to decipher geochemical and stable carbon isotope compositions of the three carbonate units of the Bilara Group to record the Pc-C boundary. Total 500 carbonate samples are collected from ten localities spread over Pali, Jodhpur and Nagaur districts of the Rajasthan, and are being processed for geochemical analysis. The *Treptichnus pedum*, an index fossil for the beginning of the Cambrian, is being investigated for its palaeoecology, taphonomy and behavioural trends. A detailed paper has been prepared on these aspects of *T. pedum* reported from the Nagaur



Engimatic tubular structures preserved on the bedding plane of Sonia Sandstone, Marwar Supergroup (scale bar = 5.0 cm)



Sandstone of Marwar Supergroup. Its FAD is yet to be documented. It is considered as feeding burrows and formed by the boring activity of the *Priapulid* and has a special type of burrow geometry, which infers that the animal lived close to the sediment-water interface.

Well-preserved large sized coccoidal microfossils are recorded from the Salkhan Limestone (>1600 Ma) of the

Semri Group of Vindhyan Supergroup. These coccoidal fossils have been recovered from the sporadically found black chert in the Salkhan Limestone. Morphology and size criterion have been discussed to consider the nature of these large sized vesicles and their affinity. Large sized coccoidal forms suggest the morphological shift in the biosphere in the prokaryotic forms around Late Palaeoproterozoic to Early Mesoproterozoic.

# Project- 1.2: Meso-Neoproterozoic palaeobiology of Chambal Valley of Vindhyan Basin, Rajasthan

#### Investigator: Rupendra Babu

The heterogeneous lithofacies- cherts, shales and siltstones of Semaria Formation (Bhander Group), exposed in and around Kondar and Pahri Meran areas in Karauli district, have been studied both in thin sections and macerated residues. Recovered two/-three dimensional and diverse microbiological fossil assemblage is characterized by celluloid, permineralised and mineralic preservations, and comprised of acritarchs (ornamented sphaeromorphs, acanthomorphs), algal forms (solitary & colonies groups of sphaeroidal cells, trichomes both septate & non-septate) with/ without mucilaginous sheath, multicellular thalloid with sporangia like structures belong to Cynophyta, Chlorophyta and Rhodophyta, and VSM. The yielded biotas from chert are-acritarchs (11 genera), algal remains (Palaeastrum, Eomicrocvstis. Gloeodiniopsis, Oscillatoriopsis, Palaeolyngbya, Siphonophycus), and single taxa of VSM (Melanocyrillium). The soft brown shale intercalated between Semaria and Lower Bhander formations has yielded only ornamented sphaeromorphs acritarchs (Osculosphaera hyaline, Lophosphaeridium,

*Granomarginata, Stictosphaeridium, Satka, Trachysphaeridium)*, and algal remains including multicellular alga– *Thallophyca*.

The preservation, qualitative (complete/ fragments), frequency, shape and size of the newly recorded biotic assemblage (acritarchs & algae) from the cherts and shales of the Semaria Formation indicate early upper Cryogenian (750-650 Ma) age, and variant depositional environments, viz. shallow and moderate deep water condition. The similar data is also known from the equivalent sediments of Australia, China, Nimbia Spitsbergen and Russian platforms. In addition, Proterozoic rock samples of Semri, Kaimur Rewa and Bhander groups have been collected from the outcrops and quarries in Karauli district (Rajasthan). Eight traverses (Motiapura-Pahri Meran, Jirota-Mijora, Sapotra-Bapoti, Kurgaon-Gangapur city, Jakhorda-Nayagaon, Kailagaon-Amarbad Jatav Basti, Kallavari Ballahet-Naroli & Bajna-Birwas) have been made to collect the palynological and megafossil-bearing rocks. The lithocolumns of the collected samples are also prepared.

#### Project- 1.3: Palaeobiological investigations of the Proterozoic Chhattisgarh Supergroup in Khariar Basin and Barapahar Protobasin

#### Investigators: Mukund Sharma & V.K. Singh

Micropalaeontological studies have been carried out from the different stratigraphic units, viz. Chandarpur Group and Pairi Group (= Singhora Group) exposed in Bargarh and Nuapada districts, Odisha. Systematically collected 19 black shale samples from the mud dominated sequence Chaporadih Formation (exposed near Mundkati village) are processed for acritarchs and other organicwalled microfossils (OWMs) investigations. The assemblage is dominated by large size sphaeromorphs and few acanthomorphs belonging to Sphaeromorphitae, Acanthomorphitae, Pteromorphitae, Prismatomorphitae subgroups of acritarchs. Exceptionally well-preserved

Kildinosphaera-Leiosphaeridia- Trachysphaeridium-Pterospermopsimorpha-Octaedryxium type OWMs of eukaryotic affinity are dominant in the assemblage with subordinate number of unicellular cyanoprokaryotes. OWMs are represented by Jacutianema-Cheilofilum-Milanocyrillium type association. Jacutianema is assigned to a vaucheriacean xanthophyte algae whereas, Cheilofilum is considered as annellophore of the anamorphic phase of loculoascomycete fungi. Complex morphology, viz. cell division, wall structures and size parameter show eukaryotic affinities for the Chaporadih microfossils. The biostratigraphic correlation of recovered



at

24 hrs) was attempted to

Amabhona Ghat. Recovered

assemblage at different levels.

Complete measurements and comprehensive lithologs of newly marked sections have been prepared for the correlations of the stratigraphic setup. Dolerite dykes piercing in the Chandarpur


and Raipur Groups and volcanic

tuffs from the Singhora and Raipur Groups have been

exposed

composition of the

A field work in parts of the Chhattisgarh and Odisha states has been undertaken (by VKS) for the collection of samples from



Flanged filamentous microfossils (Cheilofilum hysteriopsis) in Chaporadih Formation (scale bar =  $50 \mu m$ )

OWMs with other known global occurrences indicates the Neoproterozoic age of the sediments. At present, the Chhattisgarh Supergroup is considered as the Mesoproterozoic succession, but our study indicates the Neoproterozoic age for the upper part of the Supergroup. Layer by layer controlled maceration technique (durationcollected to resolve the geochronological problem of the Chhattisgarh Supergroup. Carbonaceous remains, possibly remnants of higher algae, have also been collected from the Saraipali and Chhuiapali Formations of Singhora Group and are presently under investigation.

#### PHANEROZOIC TERRESTRIAL AND COASTAL ECOSYSTEMS: Thrust Area 2: **BIOSTRATIGRAPHICAL, PALAEOENVIRONMENTAL, PALAEO-ECOLOGICALAND PALAEOBIOGEOGRAPHICALASPECTS**

#### **Palaeozoic-Mesozoic Megafloristics Group**


**Project- 2.1:** Palaeofloristics and palaeoecology of Palaeozoic rocks of Singrauli and Kuresia coalfields (Son-Mahanadi Basin) and northwest Himalayas (Himachal & Uttarakhand)

#### Investigators: K.J. Singh & Anju Saxena

Around 160 megafossil specimens collected from Nigahi, B-Block, Dudhichua, Krishnashila and Khadia collieries of the Singrauli Coalfield have been processed, photographed (some) and analyzed. The genera Gangamopteris, Noeggerathiopsis, Paracalamites and Glossopteris are the only elements of the Glossopteris flora preserved in these areas. The assemblage is completely devoid of the macrofloral elements of the groups lycopodiales, sphenophyllales, ginkgoales, cycadaleas, coniferales and filicales. Additionally, a

manuscript entitled 'End Permian (Lopingian) floral diversity in Singrauli Coalfield: Evidences from Jhingurdah Colliery, Son-Mahanadi Basin, India' has been finalized. Complete assemblage of Jhingurdah Colliery consists of 5 genera with 26 species representing four orders, viz. Equisetales (Paracalamites), Cordaitales (Euryphyllum), Cycadales (Macrotaeniopteris), and Glossopteridales (Glossopteris & Vertebraria). The study pertaining to autochthonous and allochthonous depositions in Jhingurdah Colliery, nature and preservation of Vertebraria roots and





Paracalamites australis

their palaeoecological significance has also been finalized. Based on the nature and characteristics of the taphofloral assemblages of the colliery, semi-arid conditions prevailing in the area during Lopingian have been envisaged; that probably retarded the normal growth of these plants. Such non-congenial climatic conditions also did not allow the Glossopterids to blossom as is evidenced by the fact that the entire flora is completely devoid of fructifications.

A manuscript entitled 'Spore tetrads- ?Indicators of intense climatic regimes – A case study from Early Permian of Singrauli Coalfield, Son-Mahanadi Basin, India' has been finalized and revised (with Srikanta Murthy). Two types of tetrads (ornamented & zonate) assignable to the genera *Indotriradites*, *Microbaculispora* and *Microfoveolatispora* are reported from the Barakar Formation of Bina colliery. This is the first record of the spore tetrads from any Artinskian strata in the world. This study puts forward reasons affecting the sporogenesis process in the past, in the light of other available global records pertaining

to fossil spore tetrads as well as significant physiological and biochemical analyses carried on the anthers of modern plants related to reproductive biology to understand the conditions and changes responsible for the formation of tetrads. A correlation between extreme climatic conditions, specific pH values inside the microsporangium and the formation of tetrad is envisaged. It is deduced that extreme climatic conditions (extreme cold/extreme hot) might have triggered some sort of malfunctioning in the sporogenesis process apprehending the dissociation of tetrads into monads.

#### Project- 2.2: Palaeobotanical investigations from Johilla and Sohagpur coalfields, South Rewa Gondwana Basin: Implications for basinal correlation and evolutionary, biostratigraphical and palaeoecological aspects

Investigators: Rajni Tewari, S.S.K. Pillai & Deepa Agnitotri

Megafloral assemblage from the carbonaceous shales of the Pali Formation exposed along Pali-Manthar Road cutting section (near Pali village) has been investigated. The morphological analysis of plant fossils indicates presence of both pteridophytes and gymnosperms including the orders Filicales and Glossopteridales. The order Filicales comprises Dizeugotheca sp., and Glossopteridales is represented by different Glossopteris species namely, G. arberii, G. communis, G. damudica, G. emarginata, G. indica, G. intermittens, G. nautiyalii, G. recurva, G. rewaensis, G. tenuifolia, besides Vertebraria indica. Chemical processing of the samples from the sequence yielded a rich assemblage of palynomorphs that include Crescentipollenites globosus, C. fuscus, C. latisulcatus, Striatopodocarpites brevis, S. circularis and Aruatipollenites sp. The palynological analysis indicates dominance of disaccate pollen-grains. Detailed studies are in progress. The mega- and microfloral studies from the Pali Formation will help to discuss the stratigraphic position of this sequence which is still controversial. Maceration of the samples from Barakar Formation of Seam VI, Dhanpuri Open Cast Mine, Sohagpur Coalfield has yielded a rich assemblage of megaspores.

A field work has also been undertaken (with AK Ghosh & Arun Joshi) in different areas of Shahdol and Umaria districts (MP), and collected plant megafossils and sediment samples (for the recovery of megaspores, seeds etc.) from different localities of the Pali and Tiki formations. Plant megafossils are collected from argillaceous/ carbonaceous shale (Pali Formation, exposed along Manthar road, one km away from Pali village in Johilla Coalfield) and the assemblage is represented by equisetalean axes, ferns, different species of Glossopteris and seeds. Additionally, fragmentary plant fossils are collected from another section of the Pali Formation exposed in Lunah Nala near Naugahi village. Besides, the road sections of Tiki Formation, exposed near the Karki village and Bhugai Nala, one km southwest of Tiki village are also visited. Palynological samples from these localities are collected as well. Carbonaceous shale samples are also collected from the outcrop of Barakar coal seam exposed in the Ganjra Nala.




#### Project- 2.3: Mega- and microfloristics of the Permo-Carboniferous sediments of Kashmir Region: Evolutionary, biostratigraphical, palaeoecological and palaeophytogeographical implications

Investigators: Rajni Tewari, S.S.K. Pillai, Deepa Agnihotri & Kamlesh Kumar

A manuscript entitled 'The Permian-Triassic palynological transition in the Guryul Ravine Section, Kashmir, India: Implications for Tethyan-Gondwanan correlations' has been revised (with Ram Awatar, SK Pandita, Stephen McLoughlin, GD Bhat & Vartika Singh). This first palynological study carried out on the Permian-Triassic succession in the Guryul Ravine reveals impoverished latest Permian spore-pollen assemblages in

the uppermost Zewan Formation; a rich palynoassemblage from the basal Khunamuh Formation, characteristic of the PT transition zone; and depleted Triassic assemblages from higher in the Khunamuh Formation. The collective assemblages can be broadly correlated to the Densipollenites magnicorpus and Klausipollenites decipiens palynozones of peninsular India and to palynofloras spanning the PT boundary elsewhere in Gondwana. Generally, low sporepollen vields and poor preservational quality of the studied assemblages hinder more precise correlations, and are inferred to be a function of an offshore marine depositional setting on the margin of the Neotethys Ocean, and thermal alteration associated with Cenozoic collisional tectonism between India and Asia.

A manuscript on thecamoebians recovered from the PT boundary sequence of the Guryul Ravine Section has been finalized (with Vartika Singh, SK Pandita, PJ van Hengstum & GD Bhat). Previous biostratigraphic analysis provides chronological control for the section, and a perspective of faunal turnover in the brachiopods, ammonoids, bivalves, conodonts, gastropods and foraminifera. This is the first record of thecamoebians from the area. The thecamoebians demonstrate exceptional similarity to the modern thecamoebian families– Centropyxidae, Arcellidae, Hyalospheniidae and Trigonopyxidae, however the vast majority belong to the Centropyxidae. The study further confirms the morphologic stability of the thecamoebian lineages through the Phanerozoic, and most



Different Late Permian and Early Triassic horizons of Guryul Ravine Section with palynological sampling intervals and distribution of identified palynomorphs



importantly, their apparent little response to one of the greatest mass extinction (Permian-Triassic) events in the earth's history.

Palynological studies from the Fenestella Shale Formation (Carboniferous) of Gund village, Banihal have been carried out (with Ram-Awatar) for the first time. Well-preserved palynoassemblage shows dominance of monosaccates grains. Assemblage is comparable with the Early Permian palynoassemblages of peninsular India. Besides, grouping, sorting, cleaning, identification and photo-documentation of plant fossils from the Nishatbagh Formation, Srinagar area has been done. Equisetalean axes, *Gangamopteris, Glossopteris, Psygmophyllum*, *Cordaites* and seeds have been tentatively identified. Chemical processing of the samples has yielded wellpreserved palynomorphs showing dominance of monosaccate forms. This is the first record of palynomorphs from Nishatbagh Formation of Kashmir. Thin sections of the samples from Zewan and Khunamuh formations of Guryul Ravine PT boundary section have also been prepared for petrographic studies. In addition, geochemical analysis (including major, trace, rare earth elements & XRD) has been carried out on Carboniferous sediments of Fenestella Shale Formation, and sediment samples of Early Permian Nishatbagh Formation, and from PT of Guryul Ravine Section.

# Project- 2.4: Gondwana floristics of India (Wardha-Godavari Basin) and Antarctica: Evolutionary, biostratigraphical, palaeoecological and palaeophytogeographical significance

#### Investigators: Rajni Tewari & Arun Joshi

A manuscript on plant fossils from the Weller Formation, Allan Hills, South Victoria Land, Antarctica has been revised (with Sankar Chatterjee & Deepa Agnihotri). The Permo-Triassic Victoria Group in SVL is a heterogeneous sequence of glacial tillite beds, carbonaceous and non-carbonaceous fluvial deposits and volcaniclastic strata. The carbonaceous beds are rich in plant fossils associated with coal seams. In Antarctica, the geological record of the Late Palaeozoic Ice Age is restricted to the Early Permian. After deglaciation, the Glossopteris flora thrived in polar forests in Antarctica throughout the Permian, but disappeared at the end-Permian extinction. First comprehensive record of the Glossopteris flora from the Permian Weller Formation of Allan Hills has been described. The flora is wellpreserved and comprises pteridophytes (sphenopsid order Equisetales) and gymnosperms (Glossopteridales). Equisetales are represented by branched and unbranched axes, whereas Glossopteridales are highly diverse encompassing Gangamopteris, Glossopteris, Surangephyllum, sterile scale leaves (Scirroma sp.), Nautiyalolepis sp., Utkaliolepis indica, scale leaf A, and scale leaf of male fructification (Eretmonia). The recorded flora shows close similarity with the Late Permian assemblages of India, South Africa and Australia. Gangamopteris, an index fossil of the Early Permian formations of different Gondwana continents, had extended stratigraphic range in the Late Permian Weller Formation of Allan Hills.

Megaspores have been recovered from the Barakar

Formation of Index Seam of the Goutham Khani mine, Kothagudem area, Godavari Graben. This is the first record of the megaspores from the mine. The assemblage comprises the taxa- Singhisporites surangei, S. radialis, Biharisporites spinosus, Ramispinatispora nautivalii, R. indica, a new species of Ramispinatispora, Jhariatriletes filiformis, Jhariatriletes sp., and Biharisporites sp. Systematic study of megaspores is in progress. Preliminary investigations carried out on plant fossils collected from the Barakar Formation of Prakasham Khani mines II and IV of Kothagudem region reveal presence of equisetalean axes and Glossopteris species (G. longicaulis, G. taenoides, G. damudica, etc.) in mine II, and Gangamopteris cyclopteroides, several leaves of Noeggerathiopsis hislopii, equisetalean axes and Glossopteris species (G. gigas, G. indica, G. longicaulis, G. angustifolia, etc.) in mine IV. In addition, a field work has been undertaken in different areas of Kothagudem region [open cast mines: Goutham Khani (Kothagudem area), Jalagam Vengala Rao (Sattupalli area) and Prakasham Khani II & IV (Manuguru area)] for the collection of plant fossils. From Goutham Khani mine, shale samples are collected from the thick bottom seam for palynological study, and a stem axis from within the vicinity of the colliery. Equisetalean axes and Vertebraria indica are collected from top layer of B thick seam of JVR mine. Besides, a rich megafloral assemblage consisting of Gangamopteris, Glossopteris, Noeggerathiopsis and equisetalean axes has been collected from Prakasham Khani mines.



## Project- 2.5: Palaeobiology of Mesozoic Gondwana of Pranhita-Krishna-Godavari basins Investigators: A. Rajanikanth & Chinnappa Chopparapu

An analysis of east coastal phyto-evidences of paralic/ fluvial settings revealed occurrence of nonflowering (pteridophytes, gymnosperms) and flowering vascular plants (angiosperms). The latter represented by enigmatic aquatic forms. The coexistence of pteridophytes-Equisetaceae, Marattiaceae, Osmundaceae. Gleicheniaceae, Dipteridaceae, Matoniaceae, Cyatheaceae, Dicksoniaceae, Polypodiaceae, along gymnospermswith Pteridospermales, Cycadophytes, Bennettitales, Coniferales, Ginkgoales, Taxales with aquatic monocot association suggest prevalence of coastal and back swamp flora along the east coast of India during the Early Cretaceous times.

A unique aquatic macro-plant fossil with a small lateral branch assigned to the taxa *Montsechia* cf. *ferreri* (Zeiller) Teixeira from the Gangapur Formation, Pranhita-Godavari Graben has been recorded. The finding of *Sahniophyllum* gen. nov. with ribbon shaped leaves arranged in rosette with parallel venation substantiate evolution of angiosperms on Indian sub-continent. Other angiosperm fossil remains preserved in the form of fruit, spike, petal, leaves and axis corroborate explicit occurrence in the east coast particularly K-G Basin. Additionally, field work at Pranhita-Godavari and Krishna-Godavari basins has been carried out and a number of leaf, wood and palynological samples have been collected.



Sahniophyllum indica gen. et sp. nov.— A new monocot leaf from the Early Cretaceous sediments of Gangapur Formation

# Project- 2.6: Mesozoic palaeofloral diversity, biostratigraphy and palaeoclimatic studies in Saurashtra and Kachchh basins

#### Investigators: Neeru Prakash & Neelam

Morphotaxonomic study of the fossils collected from sedimentary deposits (Dhrangdhra Formation) exposed at Tarnetar area of Saurashtra Basin has been carried out. The deposits consist of ferruginous feldspathic sandstone of variegated colours intercalated with thin bands and lenses of sandy shales and clay. Thin coal bands are associated with fossiliferous carbonaceous shales. The recorded fossil floral assemblage is characterized by the dominance of pteridophytic fronds (*Equisetum*, *Matonidium*, *Phlebopteris*, *Gleichenites*, *Cladophlebis*, *Sphenopteris*) followed by co-occurrence of conifers (*Allocladus*, *Brachyphyllum*, *Araucarites* & *Coniferocaulon*). However, pteridosperm is represented by only one genus, i.e. *Cycadopteris*. Overall, the floral assemblage is dominated by pteridophytes and is represented by 60%, in contrast to conifers (36%), and pteridosperms is represented by 9% only. Cycads and bennettitales are totally absent in the floral assemblage. The flora is correlatable and equivalent to the floral assemblages known from the Bansa (South Rewa), Bhuj (Kachchh), and Himmatnagar Sandstone Formation of Gujarat main land.




Two new permineralised gymnospermous woods have been recorded from the Gangta bet of Kachchh. Their sections are prepared and studied; resulting into two new species—*Araucarioxylon wagadensis* sp. nov. (possess 2-5 araucariod type of pits in cross field area), and *Podocarpoxylon gantabetensis* sp. nov. (possess 2-5, podocarpoid type of pits in cross field area). The fossil woods are characterized by the presence of growth rings and divisible into early and late wood by its shape, size and wall thickness of the tracheidial cells. The presence of growth rings in the secondary woods is considered as one of the possible climatic signals and the evidence of seasonality during the growth of plant. The ring width ratio of early-late wood and other anatomical features are directly influenced by ambient environmental conditions, like sunlight, water and related ecological factors during the growth period. Dendrochronological data indicate that the climate was characterized by cyclic alternation of dry and rainy periods influenced by cyclical precipitations, typical of tropical wet and dry or savanna climate.

#### Project- 2.7: Floral diversity, biostratigraphy and palaeoecology of the Triassic sequence from South Rewa (Ramkola-Tatapani Coalfield) and Satpura Gondwana basins

#### Investigators: A.K. Ghosh, Ratan Kar & Reshmi Chatterjee

A field work has been undertaken at the outcrops of Birsinghpur-Pali area, Dhaurai Hill, Janar River Section, Jaisinghnargar, Karki, Tiki and Beohari localities of Shahdol district (MP). It consists of a basal Pali Formation of Late Permian to Early Triassic age, an intermediate and newly designated Karki Formation (Early to Middle Triassic), the overlying mud-dominant Tiki Formation (Carnian) and the uppermost Parsora Formation (Norian-Rhaetian). Disc-like galls have been reported on the Triassic corystosperm leaf Dicroidium hughesii (Feistmantel) Gothan from the Parsora Formation of South Rewa Basin. Although there have been numerous reports of insect-plant interactions from Permian and Lower Cretaceous successions, this is the first unequivocal report of insect-plant interactions from the Triassic succession of peninsular India. The new record adds to global evidence that arthropod herbivory and gall formation in particular, had rediversified by the Late Triassic in the wake of the end-Permian mass extinction.



Insect galls on Dicroidium hughesii from the Parsora Formation

A critical review of the literature revealed that the specimens of *Dicroidium* Gothan described so far from India require reassessment, because specimens of same type have often been placed under different species names and sometimes dissimilar elements have been assigned to same species. In view of this, a thorough analysis of Indian *Dicroidium* has been done based on fresh collections together with materials worked out by previous workers. Besides, the phenomenon of dwarfism or 'Lilliput Effect' observed in the species of *Glossopteris* known from the different Late Permian and Early Triassic formations of peninsular India has been carried out to unravel the changes in morphological traits of seven species of *Glossopteris*, whose existence continued surpassing the Permian-Triassic mass extinction event.

Palynological resolution of the megaspore yielding (represented by the genera Banksisporites, Noniasporites, Paxillitriletes, Bokarosporites, Nathorstisporites, Erlansonisporites and Horstisporites) sediments has been confirmed an Early Triassic age for the Triassic outcrop of Ramkola-Tatapani Coalfield, exposed near Premnagar, Balrampur district (Chhattisgarh). The palynoassemblage zone is marked by the presence of genera, viz. Falcisporites, Playfordiaspora and Klausipollenites. Associated palynomorphs are represented by species of Densoisporites, Alisporites, Chordasporites, Goubinispora, Callumispora, Cyathidites and Verrucostsporites. The Early Triassic macroflora of the studied outcrop is represented by Dicroidium sp., Yabiella sp., Desmiophyllum sp. and small sized leaves of Glossopteris sp.



## Project- 2.8: Morphotaxonomic study of plant fossils from Tekan locality of South Rewa Basin Investigators: Neeru Prakash & Neelam

Morphotaxonomical study of plant fossils collected from Tekan area, situated about 15-20 km north of Chandia town, has been undertaken. The well-diversified megafloral assemblage comprised number of species of pteridophytes, e.g. *Todites*, *Weichselia* and *Phlebopteris*, and branched or unbranched twigs of *Gleichenia* are commonly found. The conifers are represented by number of species of *Elatocladus, Brachyphyllum, Pagiophyllum*,

*Araucarites* and *Podozamites*, along with few *Ptilophyllum* fronds. Besides morphotaxonomic study of Tekan flora, a pollen organ genus *Caytonanthus* has been recorded for the first time from the Gondwanan Indian sub-continent. This is a very fascinating and important find as so far only one record of genus *Caytonanthus* is made from Antarctica of Southern Hemisphere by Rees (1993). Hence, we have discussed its plausible Southern Gondwanan origin.

### Palaeozoic-Mesozoic Miofloristics Group

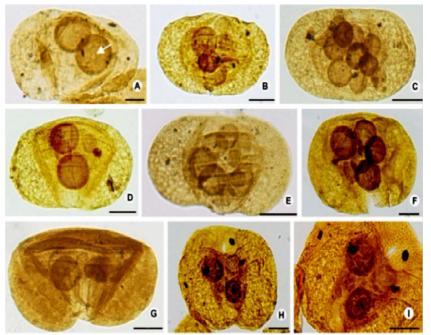
Project- 3.1: Palynology of Gondwana sediments of Satpura–Wardha-Godavari basins: Biostratigraphical, palaeoenvironmental and palaeophytogeographical implications

#### Investigators: Neerja Jha, K. Pauline Sabina, Neha Aggarwal, Harinam Joshi & Shreya Mishra

The conspicuous spheroidal inclusions infrequently encountered in saccate gymnosperm pollen grains (e.g. *Striatopodocarpites subcircularis, S. multistriatus, Faunipollenites varius, Ibisporites diplosaccus, Scheuringipollenites maximus, Barakarites indicus)* have been studied from the Late Permian (±253-275 Ma) sediments of the Godavari Graben. These structures, occurring singly or in clusters of 2 to 8 in the central body of the pollen grain, are the remains of a pollen colonizing

organism, perhaps the endobiotic zoosporangia of a chytrid or member in the Hyphochytridiomycota. These pollen grains represent highly likely host substrates and habitats for microorganisms. Similar structures earlier interpreted as the microgametophyte is implausible for several reasons. Additionally, a review of the Late Palaeozoic (Early & Late Permian) and Early Mesozoic (Triassic) pollen-spores recorded in 7 bore-holes from Manuguru area of the graben has been attempted in order to understand the palynological succession and nature of the distribution of Gondwana sediments in the area, and the spatial and temporal relationships of the Indian Gondwana Sequence.

Four distinct palynological assemblages have been identified in 601 m thick sedimentary sequence of bore core MCP-8 from Chintalapudi area, Chintalapudi subbasin. Palynoassemblage- I, II, and III belong to Raniganj Formation, and IV belongs to Panchet Formation. Dominance of striate disaccates (*Faunipollenites & Striatopodocarpites*) along with the presence of some stratigraphically significant taxa viz., *Densipollenites, Guttulapollenites, Lundbladispora, Lunatisporites*, etc. in Assemblages I-III indicates the Late Permian age, and abundance of cingulate-cavate spores along with high *Lunatisporites* indicates Early Triassic age to Assemblage IV.



Pollen grains containing spheroidal inclusions: A-B) *Striatopodocarpites subcircularis*, arrow points circular opening in the wall of one of the inclusions; C) *Striatopodocarpites decorus*; D-E,G) *S. multistriatus*; F) *Faunipollenites varius*; H) *Ibisporites diplosaccus*; I) Detail of H. [scale bar = 10  $\mu$ m (A), 20  $\mu$ m (B-I), enlarged ca. 40x (A-H), ca. 100x (I)]



Palynological studies have been carried out on outcrop samples exposed in nala of Nimugudem area, Godavari sub-basin. Permian (Lower Gondwana) and Late Jurassic-Early Cretaceous (Upper Gondwana) palynomorphs are recorded. Presence of different species of palynomorphs of Upper Gondwana affinity viz., Callialasporites spp., Araucariacites, Alsophyllidites, Biretisporites, Cicatricosisporites, Classopollis, *Foveosporites* cf. canalis, Laricoidites, Podocarpidites, Stereisporites, in sandstone bed indicates Late Jurassic-?Early Cretaceous (Tithonian-Barriasian) age for these sediments. It is equivalent to Kota/Gangapur Formation of Godavari Graben. The coal exposure has yielded Late Permian palynomorphs belonging to Raniganj Formation. In addition, palynological and DOM studies have also been carried out in bore-hole MJR-11 at different depths. Jurassic-Cretaceous age is assigned to these sediments on the basis of presence of various species of Callialasporites, Contignisporites, Cicatricosisporites, Coptospora, Dictyophyllidites, etc. Studies for finer age zonation and interpretations are in progress.

The palynological studies in borecore MGK-6 revealed that the sequence falls under two groups: Palynoassemblage-I belonging to Artinskian age, and the rest two (II & III) belonging to Guadalupian age. The palynoflora present at the depth of 314.25-346.55 m shows continuation of Artinskian palynoflora, while the sediments between 220.70-298 m and 46.75-206.70 m have its equivalence with the Guadalupian palynoflora. The complete succession represents a clear picture of the fluvial river channel deposits along with some subenvironments like flood plain, lake, lagoon, swamp and wetlands. The peat-forming community mainly composed of glossopterids, cordaites and conifers. Contributory, trilete pteridophytic spores belonging to lycopsids, sphenopsids and filicopsides are less and variable in percentage. Algae like elements (Maculatasporites) are very few or rarely present. Dominance of woody seed plants, variable-low percentage of pteridophytic plants along with scarce percentage of algal form suggest the peat swamp forming vegetation in telmatic environment (forest moor) in a habitat with periods of standing water.

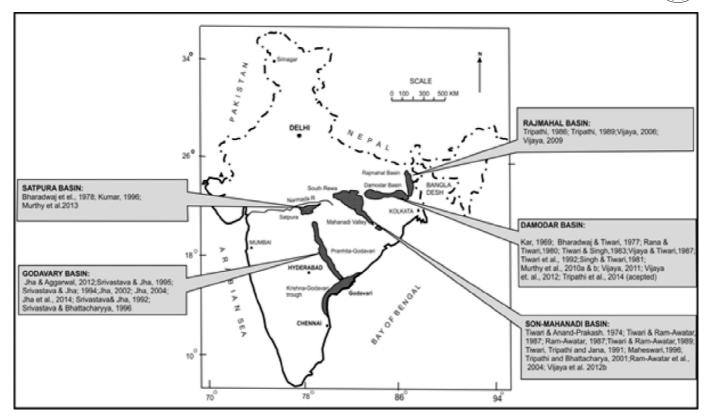
Project- 3.2: Palynostratigraphy, palaeoclimate and evolutionary trends of palynofloras in Gondwana sequences of Son-Mahanadi–Damodar basins

Investigators: K.L. Meena & Srikanta Murthy

A rich assemblage of Early Triassic palynomorphs has been recorded from the bore-holes IBKAN-5 and 6 drilled in Kuraloi Block-A (SW part of Ib-River Coalfield), Jharsuguda district, Odisha. The palynoassemblage shows dominance of the taxa- Arcuatipollenites. Striatapodocarpites and Crescentipollenites along with Klausipollenites, Gondwanipollenites, Wevlandites, etc. and other associated taxa. Marker palynomorphs of Early Triassic in the assemblage are Aratrisporites paenulatus, A. fishcheri, Lundbladispora bravicula, Lahirites striassicus, Rhizomospora radiata, panchetensis, Faunipollenites **Descisporis** gopandensis and Guttatisporites guttatus. The decreased percentage of bisaccate pollen grains and increased frequency of singulate zonate pollen grains show affinities with Early Triassic age (for the sediments of Panchet Formation). The recorded assemblage is comparable with the palynoassemblages of the same age from the Damodar Basin.

Two palynoassemblages have been identified in sediments exposed along the Chaturdhara Nala section, Bakibihar area (near Gopalpur village), Sundargarh district, Odisha. Palynoassemblage-I is characterized by the dominance of *Faunipollenites-Striatopodocarpites*  along with striate disaccate taxa followed by non-striate disaccate spores; representing Upper Barakar and Raniganj palynoassemblages. Palynoassemblage-II is recognized with the dominance of striate disaccate and sub-dominance of non striate palynomorphs along with scanty distribution of trilete spores and appearance of *Arcuattipollenites*, *Lundbladispora* and *Densoisporites*; assigning Late Permian age (Raniganj Formation).

The palynological data of latest Permian succession from the outcrop section on Bokaro-Dhanbad road, Jharia Coalfield, Damodar Basin has been finalized. Age determination for the sequence has also been attempted by comparison with similar assemblages known from different Indian Gondwana basins. A general analysis of taxa from the Jharia Coalfield favours a broad tentative correlation with the Late Permian assemblages from South America, Africa, Antarctica and Australia. The assemblages from the Indian basins has revealed a closer degree of similarity with those from East Antarctica, South Africa rather than with the assemblages from South America, west Africa and Australia which reveal palaeogeographic connections with the former during the Permian Period.

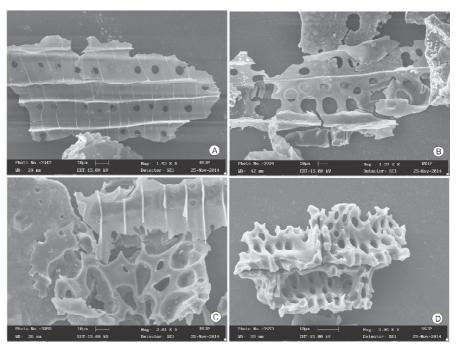


Reports of latest Permian palynoassemblage from the Gondwana basins of peninsular India

# Project- 3.3: Sedimentary organic matter, palynofloral characteristics and depositional environments of the Early Cretaceous sediments of Kachchh and Saurashtra basins

#### Investigator: Madhav Kumar

Megaspores, microspores and bisaccate pollen grains recovered from 4 sedimentary successions of Bhuj Formation (Early Cretaceous), exposed around Trambau village, have been described and illustrated through light microscope. The palynoflora comprises of *Cvathidites* ghuneriensis. *Concavissimisporites* sp., С. punctatus, Contignisporites glebulentus, Trilobosporites sp., Impardispora sp., Murospora florida, Retitriletes circolumenus, Verrutriletes Hughesissporites sp., sp., Erlansonisporites sp., E. erlansonii, Minerisporites mirabilis, Paxitriletes fairlightensis, P. institus, Р. Maheshwarii; pollen grains of Cycadopites grandis, Araucariacites australis, Alisporites grandis, Podocarpidites magnus, etc. Some



Charcoalified fossil wood remains: A) uniseriate bordered pits, B-C) irregularly arranged and enlarged bordered pits and rupturing of walls, D) remains of vascular bundles



dinoflagellate cysts and colonies of *Botryococcus braunii* algae are also recorded from these sections. The recorded palynofloral assemblages indicate their deposition along the estuarine swamps. Comparison with similar palynotaxa especially megaspores from other Gondwana palynoflora of India, Australia and Argentina suggests Aptian-Albian age.

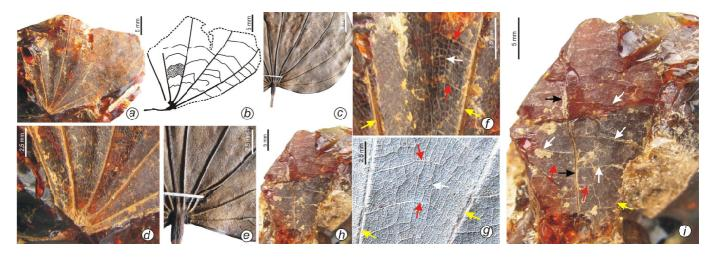
Microscopic charcoal and other sedimentary organic matter have been recorded from the sediments exposed

along the Khari Nadi near Bhuj. These charcoalified plant microfossils remains exhibit least to severe morphological alterations and change in colour from pale yellow to brown, dark brown and black. Record of charcoal at this locality can be regarded as direct evidence of wildfire on the vegetation existed during the Early Cretaceous. Botanical affinity of charcoalified and non-charcoalified fragments suggests their derivation from the vegetation constituted mainly by the woody gymnosperms.

### **Terminal Cretaceous-Neogene Megafloristics Group**

### Project- 4.1: Tertiary plant mega remains of northeast India: Floristic and climatic changes Investigators: R.C. Mehrotra & Gaurav Srivastava

Two fossil leaves preserved in the amber collected from the Thingdawl Hmar Veng quarry, Mizoram have been studied in detail. The amber belongs to the Upper Bhuban Unit of the Bhuban Formation of Surma Group, and is of an Early to Middle Miocene age. One of the leaves is identified as *Bauhinia* of the family Fabaceae, while the other belongs to the family Anacardiaceae. This is the first report of the occurrence of fossil leaves in amber from northeast India. Their presence suggests evergreen forests in the region during the depositional period. The geochemistry of amber indicates that the studied fossil was exuded from Dipterocarpaceae.



#### Bauhinia kachchhensis Lakhanpal & Guleria

a) A fossil leaf showing venation pattern, b) Text figure of the fossil leaf, c) A modern leaf of *Bauhinia* showing similar venation, d) Showing base of the fossil leaf, e) Modern leaf of *Bauhinia* showing similar base as in the fossil, f) A part of the fossil showing detailed venation (yellow arrows indicating primary veins, red arrows indicating percurrent secondaries and white arrow indicating percurrent secondaries and white arrows indicating tertiary vein).

#### Dicotylophyllum sp.

h) A fossil leaf in natural light, i) The fossil showing detailed venation pattern (black arrows for primary veins, white arrows for secondary veins, red arrows for intersecondary veins and yellow arrow for eucamptodromous venation).

#### Plant mega remains from the Tertiary successions of western India and their bearing Project- 4.2: on palaeofloristic and palaeoclimatic interpretations

#### Investigators: R.C. Mehrotra & Anumeha Shukla

A fossil fruit collected from the Early Eocene sediments of the Tarkeshwar lignite mine of Surat district, Gujarat has been investigated in detail (with Hukam Singh). It belongs to Cocos (Cocos nucifera L.) of the Arecaceae. This species is a ubiquitous sight in all tropical and subtropical regions 23° N and S of the equator and thrives under warm and humid conditions, but tolerates short periods of temperature below 21° C (70° F). It is a life-supporting species in fragile island and coastal ecosystems and has an unparalleled impact on the history of human dispersal in the tropics. It provides almost all the necessities of life in the low islands of the Pacific and is named as the tree of life. The history of dispersal and cultivation of *Cocos* is fundamentally interwined with human history in the tropics. Fossil data from the Palaeocene also supports the longterm presence of coconuts (or coconut-like species) in both the Indian and Pacific basins

coastal conditions in the region

www.bsip.res.in

(Cambay Basin) during the depositional period in contrast to arid to semi-arid climate prevailing there at present. The present fossil, along with the previously published

palynoassemblages from the Tarkeshwar mine, supports the equatorial position of the Indian subcontinent at the time of deposition, i.e. during the Early Eocene.

#### Project- 4.3: Siwalik floral diversity and palaeoclimatic changes in the Himalayan Foreland Basin


#### **Investigator: Mahesh Prasad**

The morphotaxonomical study on the fossil plant from Middle Siwalik sediments of Oodlabari area, West Bengal revealed the occurrence of 35 species of 18 angiospermous families. Of these, 23 species have been recorded as new to the fossil flora of Siwalik Group. The remaining 12 species are already reported from different Siwalik localities of India and Nepal. The family Fabaceae (Legume family, represented by 11 species) is the most dominant family in the studied Siwalik fossil assemblage, followed by Annonaceae (9 species), Flacourtiaceae (8 species), and Dipterocarpaceae (7 species). The

evergreen elements (52%) dominate the fossil flora of Siwalik in Oodlabari area during Miocene in contrast to mixed deciduous elements at present. Only about 26% taxa of the total assemblage are found to grow presently in the Himalayan foot hills and the remaining 74% taxa are locally extinct; suggesting changes in the climatic conditions.

On the basis of NLRs approach, the followings reconstructed climatic estimates (Co-existence intervals) for different climatic parameters are obtained:

The Cocos occurrence indicates Fossil fruit Cocos (a & b) from the Tarkeshwar lignite mine, and modern fruit (c) (Scale bar=1cm)







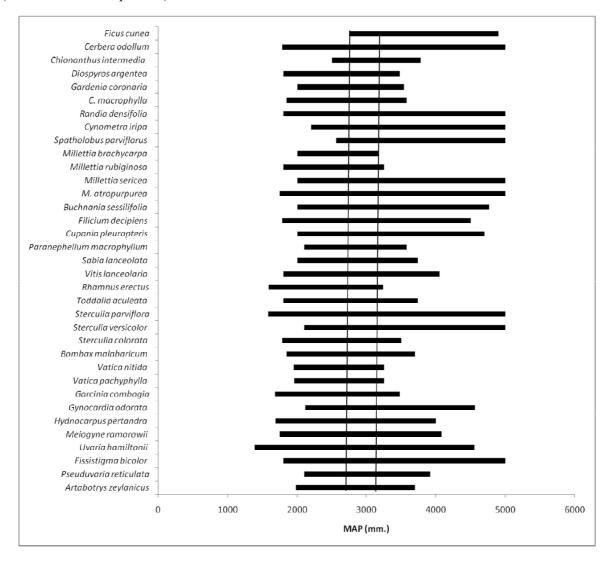


: 2650-3200 mm

MAT (Mean Annual Temperature)	: 22°-26.5°C
CMT (Mean Annual Temperature of Coldest Month)	: 17.8°-20°C
WMT (Mean Annual Temperature of Warmest Month)	: 25°-30°C

MAP (Mean Annual Precipitation)

Thus, it may suggest that fossil flora recovered from the Middle Siwalik of West Bengal coexist in such climatic ranges during sedimentation. Additionally, a field work has been undertaken at the Siwalik of Nainital and Champawat districts of Uttarakhand, and collected a variety of plant fossils (petrified woods, leaf & fruit impressions) and palynological samples.




Coexistence intervals of climatic parameter: MAP of all the 35 taxa recorded from Oodlabari area, Darjeeling district (main indicate the intervals of coexistence ) and vertical lines indicating the common range of MAP

# Project- 4.4: Megaflora from sedimentary sequences associated with Deccan Traps: Diversification of angiosperms in India

#### Investigator: Rashmi Srivastava

An extensive collections of fossil plant remains have been made from number of Deccan Intertrappean localities of Madhya Pradesh and Maharashtra, namely Dhangaon, (Mandla district), Salaiya, Devrikhurd, Umaria, Samnapur and Ghughua Fossil Park (Dindori district), Ghansaur and Paddikona (Seoni district), Bhutera (Chhindwara district), Mahurzari (Nagpur district), and Nawargaon (Wardha district). A number of fruits





collected from a new locality-Dhangaon (MP) have been studied. They are tentatively identified as fruits monocot showing resemblance with arecoid palms. Photo-documentation, observation and identification are under progress. A number of dicotyledonous woods have also been studied from the locality, and the detail studies are under progress. They are identified with the families Malvaceae, Burseraceae, Sapindaceae and Myrtaceae. It has been observed that a number of genera belonging to these families have overlapping xylotomical characters. In addition, a manuscript dealing with palm leaves from Dindori district (MP) has been revised.

Fossil palm leaves (Sabalites dindoriensis) from Dindori district (MP)

#### **Terminal Cretaceous-Neogene Miofloristics Group**

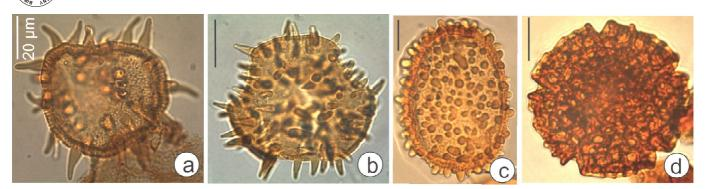
Project- 5.1: Biota from Palaeogene lignite-bearing sequences of western India: Climatic, tectonic, stratigraphic, ecologic and biogeographic signatures

Investigators: Sunil Bajpai, Madhav Kumar, Vandana Prasad, Hukam Singh, Poonam Verma, Shailesh Agrawal, V.V. Kapur, Priyanka Monga, M.R. Rao & Rahul Garg

The palynological assemblage recovered from Panandhro lignite mine succession (Kachchh Basin) yielded variety of dinoflagellate cysts, algal and fungal spores, pteridophytic spores and angiosperm pollen. The lower part of the lignitic succession revealed the presence of spore-pollen only, dominated by Neocouperipollis spp., Acanthotricolpites spp., Dandotiaspora dilata, D. telonata. *Matanomadhiasulcites* maximus, Proxapertites operculatus, Tripilaorites spp., Kielmeyerpollenites spp., Sastriipollenites trilobatus, etc. This assemblage suggests a Late Palaeocene age for the lower part of the succession. Apectodinium homomorphum recorded in the middle part of succession with rich spore-pollen, viz. Retipollenites confusus, Dipterocarpuspollenites retipilatus, Triangulorites *bellus*; indicating a latest Thanetian to early Ypresian age. Homotryblium tasmaniense, H. tenuspinosum, H. floripes, H. abbreviatum, Glaphyrocysta exuberans and Muratodinium fimbriatum indicates an age not younger than middle Lutetian for the upper part of the succession. Significantly, the appearance of Apectodinium homomorphum possibly indicates the

presence of the Thanetian-Ypresian boundary, whereas the appearance of *Homotryblium floripes* may point to the Ypresian-Lutetian boundary in the studied interval. It is inferred that the lower part of the succession was deposited in a coastal-swampy environment, the middle part in a marine coastal set up and the upper part under shallow marine inner shelf conditions.

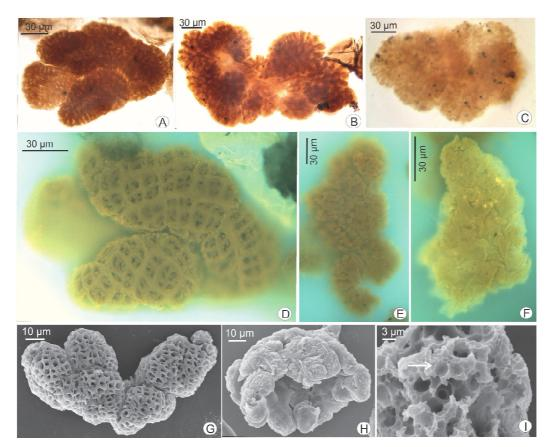
Palynostratigraphic analyses of mine pit sections of the Akli Formation exposed at Giral in Barmer Basin (Rajasthan) have been undertaken to determine, i) age of the sequences, ii) stratigraphic distribution of the palaynotaxa in the vertical horizons, iii) vegetation existed during deposition of various sequences, iv) depositional environments of various facies types. The palynofloral assemblage recorded from various lithotypes of the section show domination of several dinoflagellate cysts of *Damassadinium californicum, Fibrocysta axialis, Spinidinium* sp., species of *Apectodinium* including *A. augustum, Adnatosphaeridium multispinosum, Muratodinium fimbriatum, Areoligera senonensis, Cordosphaeridium fibrospinosum, Wetzeliella* complex



Pollen grains from Giral : a) Spinizonocolpites sp., b) Acanthotricolpites bulbospinosus, c) Kapurdipollenites gemmatus, d) Duplibaculatipollenites pentacolpites (bar size 20 µm)

at the lower and middle part of the section, while upper part is represented by spores of *Dictyophyllidites kyrtomatus*, *Dandotiaspora telonata*, and pollen grains of *Matanomadhiasulcites matanomadhensis*, *Proxapertites operculatus*, *P. crassimurus*, *Spinizonocolpites echinatus*, *S. baculatus*, *Palmidites plicatus*, *Arecipites bellus*, *Monosulcites borassioides*, *Kapurdipollenites gemmatus*, *K. ovatus*, Duplibaculatipollenites pentacolporatus, Acanthotricolpites bulbospinosus, etc. These assembalge exibit their deposition along the coast during Late Palaeocene to Early Eocene.

A colonial algae *Botryococcus braunii* is recorded abundantly in the lignite bearing successions of Gurha (Rajasthan) and Surkha (Gujarat) mines. The cosmopolitan green algae flourishes mostly in the open




Fossil Botryococcus braunii from lignite bearing sequences of western India:

A, B) Adhesion of various individual colonies, C) Biodegraded colonies, D) Well preserved colonies showing compound cups and rods, E, F) Biodegraded and amorphous stages, G) Detailed structures of cups and rods, H) Arrangement of individual colonies in thimble shape and I) Bioderaded phase showing holes in cups. (Photos A-C under light microscopic, D-F under UV fluorescence light, G-I under scanning electron microscope)



lacustrine environments and also occurs in brackish to saline waters. The light, fluorescence and scanning electron microscopic images of its various forms display aggregates of irregular small sub-colonies comprising small cells and cups arranged in different patterns in thimbles. The morphological and taphonomic characteristics of the algae indicate its autochthonous origin and in situ burial conditions. Its structural details and transformation to amorphous stages, preservation potential in various lithotypes and depositional environment in these two Early Eocene lignite bearing areas are explained (with Anumeha Shukla & R.C. Mehrotra). The occurrence of abundant *Botryococcus* fossils is helpful in recognizing oileferous organic deposits in the sedimentary horizons of western India.

Palynofloral assemblage recovered from the Valia lignite mine (Cambay Basin) is marked with dominance of angiospermic pollen and fungal remains. Algal cysts and pteridophytic spores are also present in high frequency (in few samples). Palynofloras (Lygodiumsporites, Biretisporites, Todisporites, Dandotiaspora, Polypodiaceaesporites, Arecipites, Palmaepollenites, Longapertites, Spinizonocolpites, Proxapertites, Acanthotricolpites, Margocolporites & Ctenolophonidites) indicate tropical-subtropical



Pollen grains from Valia lignite mine 1) Lakiapollis ovatus, 2) Retibrevicolporites matanomadhensis, 3) Barringtopollenites retipilatus.

palaeoenvironment with tropical humid climate at the time of sedimentary deposition. Arecaceous pollen grains suggest proximity of the near shore environment. The fresh-water swamp and water-edge elements were brought to the sight of deposition by the river channels. Thick vegetation, chiefly constituted by the plants of family Meliaceae, was mainly contributed to the lignite formation. The present floral assemblage clearly indicates Early Eocene age for the studied Valia lignite, and is closely comparable with that recorded from Vastan and Tarkeshwar mines of Cambay Basin (Gujarat) and Barmer and Bikaner basins of Rajasthan. The Early Eocene palynoflora of Kachchh Basin is also similar to the present assemblage. Many pollen taxa of the families Meliaceae, Bombacaceae and Liliaceae are of common occurrence in palynofloral assemblages of both the areas.

# Project- 5.2: Palynology of the Deccan Volcano-sedimentary Province (Central India) and the Khasi Hills (Meghalaya)

# Investigators: R.S. Singh, Ratan Kar & M.F. Quamar

The assemblages recovered from the Deccan Intertrappean sediments of Anjar, Lakshmipar, Dayapar and Kora of Kachchh district (Gujarat) include Mulleripollis bolpurensis, Ariadnaesporites intermedius, Triporoletes reticulatus, Gabonisporites vigourouxii, Azolla cretacea, and Aquillapollenites bengalensis; indicating a Maastrichtian age for these beds. As earlier recorded species characteristic to the Palaeogene from the section along railway line cutting (near Anjar) are absent from other localities. The assemblages recorded are diverse and represented by all the groups of plants and are typically associated with the pollen of Nypa (Spinizonocolpites), a mangrove palm; indicating marine influence of deposition. Fungal associations are also throughout the assemblage. The assemblage recovered from the Laxmipar Intertrappean bed is associated with reworked Jurassic palynomorphs.

Samples from the Naskal have yielded diatoms affiliated to the freshwater genera, viz. *Aulacoseira*,

*Ctenophora, Tabularia, Pinnularia, Navicula* and *Nietzsche*. Detail morphological observations of the above diatoms taxa have been done (jointly with AK Ghosh & Arindam Chakraborty). These Maastrichtian fresh water diatoms reflect evolutionary shift of the habitat from saline to the freshwater environment. The rich assemblage recorded reiterates the earliest records and diversification of freshwater diatoms in Indian subcontinent during the deposition of Deccan Intertrappean beds. The Naskal assemblage also contains pollen of grasses which are studied (jointly with Vandana Prasad).

An appraisal of the literature of fossil described from Deccan Intertrappean beds provide evidences of marine influence during the deposition of many of the beds as evidenced by plant indicators. Many of fossil remains were convincingly linked to climate indicators, viz. *Rhizophora* and *Sonneratia* (typical mangrove trees represented by wood), *Barringtonia* (a backwater mangrove tree represented by woods), *Nypa* (only typical mangrove palm





represented by fruits, root, leaves & pollen), *Cocos* (a coastal palm, represented by fruit, wood & pollen), *Acrostichum* (only mangrove fern represented by roots, stem, petiole & paraphyses), and marine red algae (*Peyssonnelia & Distichoplax*). An evaluation of fossils of plant affinities recorded

so far from different Intertrappean beds provide a sound evidence of the marine transgression along Narmada-Tapi rifts. This palaeobotanical interpretation corroborates with the finding based on the marine fauna (foraminifera) of the Jhilmili Intertrappean bed of Madhya Pradesh.

# Project- 5.3: Palynological investigation of the Miocene sediments of Mizoram and Tripura

# Investigator: B.D. Mandaokar

Palynological assemblage recovered from the Maharanicherra Road cutting section, south Amarpur district has been assigned to an Early Miocene age, based on the co-occurrence of key markers, such as Trisyncolpites ramanujamii, Spinizonocolpites Malvacearumpollis echinatus, bakonyensis, Retitrescolpites typicus, Compositoipollenites mammilatus and Polyadopollenites indicus. The terrestrial palynoassemblages have been recovered from the sediments of Bhuban Formation, which were deposited in a marginal marine environment under terrestrial influence as indicated by the presence of very rare dinoflagellate test linings and significant amounts of cuticular material. The presence of Spinizonocolpites suggests a shoreline inhabited by mangroves. The occurrence of mangrove taxon- *Malvacearumpollis*, which today belongs to a coastal marsh vegetational community, supports the presence of tidal swamps in the vicinity of the area of deposition. High altitude taxa and sudden increase of Pinaceae (*Pinuspollenites*, *Piceaepollenites* & *Abiespollenites*) which indicate climate tends to be cooler and drier, but also the existence of mountaining habitats in the periphery of the basin. The diversity of the angiosperm palynoflora, which forms the bulk of the assemblage, is thought to be indicative of a dense lowland vegetation cover. The recovery of fungal remains in great diversity suggests that the region enjoyed a tropical warm and humid climatic condition during the course of deposition.

# Project 5.4: Palynological investigation of Palaeogene sedimentary rocks of Garo Hills, Meghalaya: Palaeoecological and palaeogeographical interpretations

# Investigator: G.K. Trivedi

A rich palynoassemblage has been recorded from the Rewak Formation (Late Eocene) exposed in Dilni River section off Tura-Dalu Road section, West Garo Hills district. The assemblage is represented by algae, fungi, pteridophytic spores, gymnospermous and angiospermous pollen grains, beside reworked Permian palynofossils. The assemblage is dominated by dinoflagellate cysts and angiospermous pollen grains. Presence of gymnospermous pollen-Pinuspollenites suggests that the topographically elevated areas were not far away from the basin of sedimentation and they have been transported from these uplands in the north. The recorded palynoassemblage indicates that the area enjoyed moist, warm, humid, tropical to subtropical climate. Tricolporopollis (Bombacaceae), Lanagiopollis, Densiverrupollenites, Pellicieroipollis (Alangiaceae) are tropical rain forest elements, which

indicate that the area enjoyed heavy precipitation during Late Eocene time. Presence of fern spores in fair amount along with occurrence of fungal remains is suggestive of warm humid climate. Presence of dinoflagellate cysts along with the pollen of family Arecaceae suggests that the deposition of these sediments took place under shallow or marginal marine coastal environment. The coast might have been bordered by mangroves (Nypa-Spinizonocolpites) and other coastal elements. The reworked Permian palynofossils in the assemblage indicates that the sedimentary material for the Rewak Formation was derived from pre-existing Permian sediments. The source area could be isolated Permian outcrops exposed at Singrimari, N-W of the studied area. The recovered palynoassemblage is quite similar to Kopili assemblage, thus assigning to Late Eocene age.

Thrust Area 3:

# **INTEGRATIVE MARINE MICROPALAEONTOLOGY: FOCUS ON HIGH RESOLUTION BIOSTRATIGRAPHY, SEA LEVEL CHANGES, PALAEO-OCEANOGRAPHIC AND PALAEOCLIMATIC EVENTS**

# Marine Micropalaeontology Group

#### **Project- 6.1:** Study of Late Cretaceous-Early Palaeogene successions of South Shillong Plateau: Implications for climate and relative sea level changes

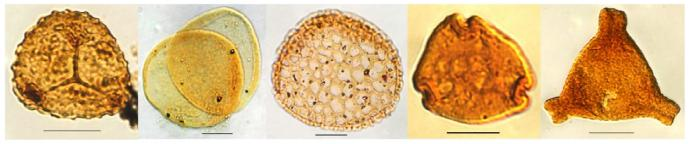
#### Vandana Prasad, Anupam Sharma, Abha Singh, Jyoti Srivastava & Rahul Garg **Investigators:**

Within the dinocyst age constrains and carbon isotopic stratigraphic framework, continental palynomorphs from Palaeocene-Eocene succession of Jathang, East Khasi Hills have been studied. The study shows a distinct vegetational turnover from palm dominated rain forest during the pre-CIE to highly diversified dicotyledonous megathermal rain forest during the 'body' of the CIE and post-CIE interval. The nearest living relatives of fossil palynomorphs in the study corresponding to the palynomorphs belonging to tropical rain forest of southern Western Ghats, tropical rain forests of SE Asia, rain forest of western Madagascar as well as evergreen vegetation of Africa suggest a Gondwana origin for Palaeocene-Eocene vegetation of the Indian subcontinent, and migration of megathermal plants to SE Asia, subsequent to the India-Asia collision.

Geochemical variation in elemental abundance and their ratios, CIA, chondrite and UCC normalized rare earth elements (REE) patterns of 30 samples of Jathang succession show that the average abundance of Si, Ba, Th, Zr, La in the pre-PETM part of the section is relatively high compared to the upper part. Similarly, the average Fe, Mn, Co, Cr abundance is more in post-PETM part of the sediment profile. The total REE content in the pre-PETM part is significantly high than the post-PETM part. ~2-fold increase in LREE, greater negative Eu anomaly and overall more fractioned REE pattern are also the characteristics of the pre-PETM part of the profile. The significantly high CIA values throughout the profile suggest

that the sediments have experienced advance stage of chemical weathering, however it is maximum around sample no. JTS-14. The geochemical evidences suggest that there is a gradual transition in conditions particularly from sample no. JTS-8 to JTS-15, which, more or less, corroborates with the biotic and isotopic study.

Quantitative palynological study of Ranikor Barsora, shallow marine stratigraphic section from East Khasi Hills has been undertaken to detect the palynofloral turnover across the Palaeocene-Eocene boundary interval. Significant pollen and spore counts from 65 samples are studied stratigraphically and statistically for analyzing the change in palynoflora and palaeoecological conditions across the P/E boundary interval. The record shows a low diversity Late Palaeocene flora followed by a significant increase in pollen diversity during the Early Eocene. Trend observed in the palynomorph diversity is gradual and shows a recurrent pattern suggesting pattern in the palynological cycles. The study of palynocycles and their possible relation with the palaeoecological conditions prevailing during Late Palaeocene-Early Eocene time is still under progress. In addition, nannofossil study has been performed on samples from Siju-Rewak Road section, West Garo Hills. Out of 50 samples, only one sample is productive for nannofossils. The assemblage indicates Late Eocene (Priabonian) age for the Rewak Formation. Presence of coccosphere in good number indicates calm depositional environment.



Lycopodiumsporites palaeocenicus

www.bsip.res.in

**Proxapertites emendatus** Proxapertites assamica

Cricotriporites vimalii Palynofloras from Ranikor Barsora section, Meghalaya

**Triangulorites** bellus



# Project- 6.2: Calcareous nannofossils from western Indian Jurassic continental shelves: Biostratigraphic, palaeoenvironmental and palaeogeographic implications

# Investigators: Jyotsana Rai & Abha Singh

The Gangeshwar dome is comparatively smaller and less studied structure in Kachchh Basin. Attempts have been made to systematically measure and date the shales by presence of calcareous nannofossils in between datable marker ammonites containing hard bands. Huge successions of Chari and Katrol formations are exposed in this dome ranging in age from Callovian to Kimmeridgian. These rocks, comprising of alternations of shales, limestones and sandstones, are rich in body and trace fossils. Total 45 samples have been collected from these formations, out of which only 7 samples yielded nannofossils. Two samples (GD 14 & 15) below the Dhosa Oolite (Chari Formation) are poorly productive, and 16 nannofossils species are recorded from these samples. The assemblage suggests Callovian age for this part with reworked early-middle Jurassic nannofossils. Five samples (GD 27-30 & 34) belongs to the Katrol Formation are good in productivity and the recorded assemblage suggests Oxfordian-Upper Kimmeridgian age.

The Ler section is situated about 12 km SE of Bhuj. The outcrop is lying in a dry small river bed close to village of Ler. The section (ca. 46 m thick) consists mainly of bioturbated, shaly, silty, argillaceous to fine sandy silt containing claret coloured ferruginous concretions at several levels. Abundant trace fossils are present and a prominent 5-20 cm thick, bioclastic, calcareous sandstone is present which contains bored pebbles and cobbles of mudstones. The sediment package can be subdivided into a number of several meters thick coarsening upward cycles, terminated by bioclastic calcareous sandstone beds. The Callovian strata are rich and datable both on calcareous nannofossils and ammonites. The Chari Formation is topped by Oxfordian age Dhosa Oolite Member of ca. 1 m thickness and is conglomeratic. This is a highly condensed unit and has been formed due to sediment starvation. Dhosa Oolite being hard unit is devoid of nannofossils. The Chari Member contains nannofossil assemblage of 40 species. In addition, a field work has been undertaken around Kachchh Mainland, and covered Ler, Jhura Dome, Nirona Section, Nihwara Nadi section (=Jawahar Nagar Section) areas representing Chari and Katrol formations.

# Project- 6.3: Micropalaeontology of the Subathu sediments of Lesser Himalaya, Himachal Pradesh Investigators: Samir Sarkar (till 30.04.2014) & V.V. Kapur

The project has been merged with the Project-13.1 with prior approval of the Research Advisory Council of the Institute.

# Project- 6.4: Biofacies analysis of the Cenozoic sediments of Andaman-Nicobar Basin and its implications for palaeogeography, palaeoecology and palaeobathymetry

# Investigators: A.K. Ghosh & Abhijit Mazumder

A field work has been undertaken at the Neogene of Ritchie's Archipelago, South Andaman and Hut Bay (Little Andaman) of Andaman and Nicobar Group of Islands and collected samples for the study of calcareous algae, benthic foraminifera and diatoms in addition to other microfossils (radiolaria & planktic foraminifera). Rhodoliths formed by Sporolithoid, Mastophoroid and Melobesioid non-geniculate coralline red algae have been identified in thin section analysis of the samples from late Middle Miocene (Long Formation) of Hut Bay exposed near Butler Bay. In addition, some geniculate coralline forms assignable to the genera *Amphiroa* and *Corallina* 

and halimedacean green algae also have been identified. The same samples also yielded benthic foraminifera, viz. *Nummulites, Amphistegina, Lepidocyclina*, mililoids and texularids as well as some planktic foraminiferal linings.

Samples those yielded diatoms from Burdigalian-Langhian age of Kalapathar Section, Havelock Island have been precisely dated as NN 4 - NN 5 Zone, also yielded marker radiolarians– *Calocycletta costata-Stichocorys wolfii* (RN 4 Zone). Benthic/ planktic ratio and C/P ratio have been deduced that indicate the evidence of sea level fluctuations. Interpretation has been made



on palaeoenvironmental conditions. From the Late Miocene of Neil East Coast Section (Sitapur locality) of Neil Island, a rich assemblage of well-preserved diatoms has been recovered. The assemblage is dominated by *Azpeitia nodulifer* and *Coscinodiscus radiatus*. Other significant diatoms in the assemblage are represented by *Actinoptychus splendens, Asteromphalus humboldtii, Biddulphia pulchella, Coscinodiscus antique, Diploneis crabro, Endictya oceanic, Grammatophora*  oceanica, Hemidiscus cuneiformis, Navicula spectabilis, Paralia sulcata, Rhaphoneis amphiceros, Stephanogonia actinoptychus, Thalassiosira lineate, etc. Besides, Late Pliocene-Pleistocene outcrop (Neil west Coast Formation) of Neil Island has yielded Coralline algae (Lithoporella, Amphiroa & Corallina), benthic foraminifera, linings of planktic foraminifera, coral fragments and echinoid spines in thin sections.

# Project- 6.5: Phytoplankton and geochemical proxies to decipher palaeoclimatic fluctuations from Kerala-Konkan Coast and Arabian Sea

Investigators: Vandana Prasad, Biswajit Thakur & M.C. Manoj

Diatoms study has been conducted in the down-core sediments from Cherai beach, Vembanad wetland. Based on the ratio of freshwater and marine diatoms, changing periods of freshwater discharge and marine incursion in the estuary has been deciphered. Four different zones of the diatom assemblages are inferred in the 20 cm core. From the base, Zone-1 shows dominance of marine diatoms over the freshwater diatoms; indicating prevalence of marine influence at the time of deposition. It is also supported by the presence of silicoflagellates in this zone. In the Zone-2, the marine and freshwater diatoms proportions are nearly equal, however the dominance of brackish diatom (Nitzschia panduriformis) indicates enhanced freshwater influence due to high monsoonal climatic conditions. The Zone-3 is marked by the increase in freshwater diatoms represented by Navicula spp., Nitzschia spp., Pleurosigma, Gyrosigma, Surirella, Achnanthes, Amphora spp.; indicating lowered water level in the estuary. The Zone-4 shows considerably higher diversity of freshwater, and low marine diatoms which indicates further shallowing of the estuary probably due to anthropogenic activities prevailing in the region. The study provides evidence of changes in the runoff due to monsoonal fluctuations and marine incursion from the sea. Along with the diatoms, palynofacies and dinoflagellate cysts studies are also carried, and it is found that Bitectatodinium spongium showed dominance over other dinocysts and its prevalence indicated warm and humid climate during the deposition of these sediments.

Rare earth element (REE) abundance patterns in the coastal wetland sediment provide insight into the REE cvcle and its influence in the biological processes. The REE of the Vembanad coastal wetland shows that LREEs are the most abundant fraction in the sediments, followed by MREE and HREE for all the stations. REE records showed spatial heterogeneity due to the influence of the physico-chemical conditions along the wetland. The high values observed along the northern and southern stations might be due to the increased source materials by riverine input, which is supported by the textural parameters. Lower total REE values are observed in two of the southern stations (Murinpuzha & Thannermukkam). The REE ratios and enrichment factor values suggest that the abundance is in the order of MREE>LREE>HREE. Positive Eu anomaly is linked to the REE deposition by the weathering of REE-rich weathered lateritic and charnockitic source rocks. The chemistry of the Vembanad wetland is distinct with no significant variation in the oxidation condition indicated by Ce anomaly. It is suggested that the weathering and source materials of the REE, textural parameters and the biochemical processes leads to the REE variation in this coastal wetland environment. Additionally, the geochemical analyses of sediment core samples from three stations in the Vembanad wetland system are also carried out to study the variation of major, minor and trace/REE and to interpret the provenance and environmental variation during the Holocene period.



Thrust Area 4:

# ORGANIC PETROLOGY: CHARACTERIZATION OF SOLID FOSSIL FUEL FOR DEPOSITIONALAND UTILIZATIONAL ASPECTS

# **Organic Petrology Group**

Project- 7.1: Petrology of coals from Wardha-Godavari Valley Coalfield and its impact on coal bed methane potential and depositional environments

Investigator: O.S. Sarate

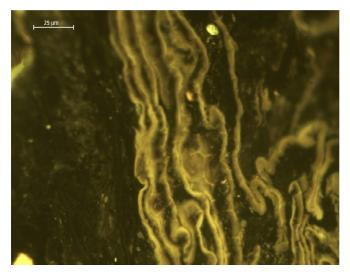
A detailed coal petrographic, i.e. maceral constitution and vitrinite reflectance (R<sub>o mean</sub> %) study of the topmost I and its underlying II and III seams encountered in borehole AK-8, representing Ashtona area in Yeotmal District of Wardha Valley Coalfield, has been carried out. The investigations have indicated that the coal seams, in general are mostly represented by vitric (vitrinite rich) and fusic types of coal. Both thick- and thin-walled microspores have been witnessed frequently, mostly in linearly arranged rows as well as randomly distributed in the vitrinitic groundmass. Similarly, large sized megaspores with ornamentation patterns are also noticed, but their frequency is quite low. Cutinites with serrated margins and the sporangial remains, at times containing spores, have also been observed during the maceral study. Clay and carbonate minerals, besides framboidal pyrites have been commonly noticed.

The vitrinite reflectance study indicated that coals representing I and II seams have depicted very low reflectance values (0.37-0.48%, which suggests that these coals have attained sub-bituminous B and high volatile bituminous C stage of rank. The coal of the III seam is however, shaly in nature. These coals have experienced wet moor with intermittent moderate to high floods with occasional exposure to alternating oxic and anoxic moor conditions. In addition, a manuscript on the petrographic analysis of sub-surface coal seams from Koyagudem area (Godavari Valley) has been finalized.

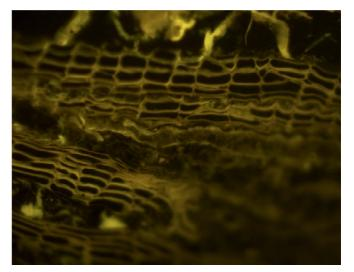
# Project- 7.2: Organic matter characterization of western Indian lignites through petrological studies Investigators: Alpana Singh, B.D. Singh, R.P. Mathews, S. Mahesh & V.P. Singh

The Eocene lignites from 3 working seams of the Khadsaliya new mine (Bhavnagar district, Gujarat) are found to be rich in huminite group of macerals (51-67%) followed by liptinite (9-24%) and inertinite (5-15%) groups. The huminite is chiefly represented by telohuminite (mainly

ulminite) and detrohuminite (densinite + attrinite). The liptinites are chiefly constituted by liptodetrinite and resinite, besides sporinite, cutinite, suberinite, etc. Funginite, semifusinite/fusinite and inertodetrinite represent the inertinite group in the lignites. The associated



Cutinite in Khadsaliya lignite



Suberinite in Khadsaliya lignite



mineral matter is mainly represented by argillaceous and pyrite. The high gelification (GI) and tissue preservation (TPI) indices indicate that lignites have formed in back barrier conditions of deposition. The ground water (GWI) and vegetation (VI) indices suggest that the peat precursor has been subjected to intermittent flooding of the mire, as the maceral data show a shift from mesotrophic to rheotrophic conditions.

The huminite reflectance values ( $R_{rmean} 0.30-0.38\%$ ) indicate that studied lignites are less mature and have reached up to lignitic stage (low rank B) of coalification. The hydrogen index (HI) values of lignites vary between 23 and 477 mgHC/g TOC. The  $T_{max}$  values of the lignites range between 377 and 432°C. HI vs  $T_{max}$  along with  $S_2$ vs TOC (total organic carbon), and HI vs OI (oxygen index) plots of the samples indicate that the organic matter is a mix of Type III/Type II kerogen. Low  $T_{max}$  value (average 418°C) suggests immature nature of the lignite deposits. The high TOC (16-54%) along with the Type III/Type II kerogen, as determined by Rock-Eval pyrolysis, indicates the ability of lignites to generate oil and gaseous hydrocarbons upon maturation.

The organic petrographical, geochemical, palynological and palynofacies data of Early Eocene lignites and associated shales from Matasukh mine (Nagaur Basin, Rajasthan) have been finalized and documented to understand the floral composition, depositional conditions, and the hydrocarbon source potential. Petrography of the lignites from two working seams has revealed the evident dominance of huminite (av. 60%) over the liptinite (23%) and inertinite (9%) macerals, along with low amount of mineral matters (8%). The dominance of detrohuminite (attrinite + densinite) suggests that the organic matter has undergone higher degree of degradation; as is also indicated by the frequent occurrence of funginite (2-8%). Low TPI and high GI values indicate limno-telmatic condition of the palaeomire during the deposition of the lignite forming peat. The huminite reflectance values ( $R_{rmean}$  0.26%) indicate lignitic stage/rank. Low  $T_{max}$  value (av. 401°C) suggests immature nature of the lignite deposits.

Palynofloral assemblage, constituted by angiosperm pollen, pteridophytic spores, and fungal remains, suggests the existence of evergreen forest vegetation in the vicinity of the depositional site. The degradation products of oleanane and 23-norlupane in the sediment extracts also suggest that the angiosperm dominant higher plants served as the source for peat-forming biomass. The high carbon preference index and terrigenous/aquatic ratio values indicate the large input of terrigenous higher plant material. The samples yielded rich organic constituents with the dominance of amorphous organic matter (AOM) and subdominance of phytoclasts. The reducing conditions in the depositional site are evident by the presence of framboidal pyrite in lignites. The lignites/shales are characterized by the mix of type II and III kerogen (AOM+phytoclast/ liptodetrinite, and as determined by Rock-Eval pyrolysis). The types of kerogen and high TOC content (up to 59.48%) indicate the potential of lignite-bearing sequence of Matasukh to produce oil/gaseous hydrocarbons.

# Project- 7.3: Organic petrographical and geochemical characterization of Tertiary lignite bearing sequences of south India

### Investigators: R.P. Mathews & B.D. Singh

A field work has been done (by RPM) on the outcrops of Warkallai Formation and Sindhudurg Formation in the Sindhudurg and Ratnagiri districts (Maharashtra). The highly carbonaceous sediments of Warkallai are found to be very less in huminite macerals, which are mainly represented by degraded/partly degraded ulminite, textinite and corpohuminite. Liptinites are mainly consisting of sporinite, resinite and cutinite. Funginite of inertinite group is also present. High content of mineral matter is mainly represented by siderite and pyrite (massive & cell-fillings). Rock-Eval pyrolysis and palynofacies analyses have also been done on Warkallai samples. The TOC content ranges from 0.8-6.72 wt.% with an average value of 3.45 wt.%; indicating that the

Warkallai samples consist of 'good to excellent' source rock potential and the organic matter was deposited in reducing condition. Hydrogen index (HI) of the samples varies from 16-106 mg HC/g TOC. A general increase in HI can be seen from top to bottom of the section. The  $T_{max}$  values range from 367° C to 416° C. this shows that the samples constitute immature organic matter. HI *vs*. OI, HI *vs*.  $T_{max}$  and S2 *vs*. TOC cross plots indicate that the studied sequence contains Type III (gas prone) kerogen.

The overall composition of the palynofacies components shows the clear-cut dominance of phytoclasts (brown), incorporates well-preserved cuticles, fungal hyphae, cork tissues, membranes, etc. (type III kerogen).



Sub-dominance of amorphous organic matter (AOM) is observed with minor content of palynomorphs. The extrapolation of frequencies of phytoclasts, AOM and palynomorphs in the Tyson's APP diagram represents I, II and IV fields indicating a marginal dysoxic-anoxic basin condition for the deposition of organic matter. In addition, the rocks from Ratnagiri

are characterized by mineral matter (siderite & pyrite) is more than 90% of the composition. Huminite group is found in sparse and represented mainly by textinite, corpohuminite and ulminite (minor) macerals. Liptinites are represented mainly by cell-filled resinite, cutinite and minor sporinite macerals. Funginite is also present in studied samples.

# Thrust Area 5:QUATERNARY PALAEOCLIMATE RECONSTRUCTIONS, VEGETATION<br/>DYNAMICS AND RELATIVE SEA LEVEL CHANGES

# **Quaternary Palaeoclimate Group**

# Project- 8.1: Holocene climatic variations and vegetation succession in endangered wetland ecosystems and adjacent reserve forests in Brahmaputra and Barak valleys, Assam

# Investigators: S.K. Bera & Swati Tripathi

Palynological examination of 30 surface soil and mud samples has been performed in order to establish modern pollen/vegetation relationship from Son wetland situated in Karimganj district (Assam). The recovered palynodata reflect the mixed deciduous forest comprising of Salmalia, Emblica, Bauhinia, Terminalia, Lagerstroemia, Barringtonia, Sapotaceae. Meliaceae and Anacardiaceae under warm and humid climate in response to rainfall variations in the region. High monsoonal activity in and around the region is inferred by the presence of Syzygium-Duabanga-Schima-Moraceace assemblage in the sediments. The marshy and aquatic taxa (Cyperaceae, Polygonaceae, Nymphoides & Myriophyllum) are strongly suggestive of the perennial water-logged condition in the area. Striking signal of winter dryness is well-viewed in the palynoassemblage especially observed through Chenopodiaceae, *Xanthium* and *Artemisia*. The regular presence of pollen grains of conifer and other broad leaved taxa including *Pinus*, *Quercus*, *Alnus*, *Carpinus* and *Betula* are suggestive of high wind activity from the higher altitude. Anthropogenic activity is in continuous pace as reflected by the higher frequencies of Cereal pollen along with moderate values of Solanaceae, Caryophyllaceae and Brassicaceae. Different morphotypes of phytolith (blocky, tabular, globular, elongated, bulliform, rondel, perforated plate, etc.) have also been studied on surface soil in order to support modern palynological data of Chaurbazar area, Karimganj district.

Palyno-chronological records have demonstrated four distinct phases of vegetation succession, contemporary climate and human occupation in Karimganj



A view of Son wetland, Karimganj district (Assam)



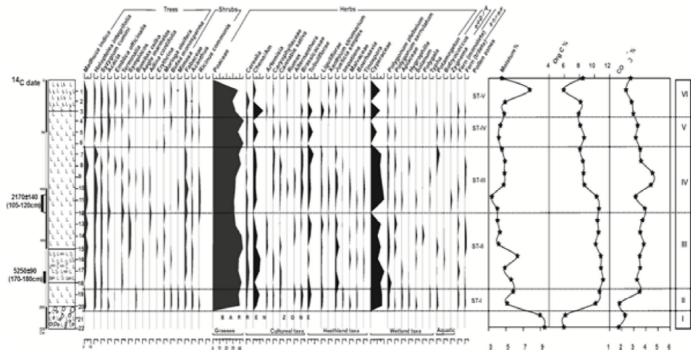
district situated at Indo-Bangladesh border for the last 5,000 yrs BP (covering the Mid-Holocene). A warm and relatively more humid climate prevailed between 2,460 and 310 cal BP as reflected by the increased frequencies of arboreal (*Terminalia, Lagerstroemia, Duabanga,* Anacardiaceae Sapotaceae, etc) and marshy taxa (Cyperaceae, Polygonaceae and Onagraceae). From 310 cal BP to present, the region experienced a warm and relatively dry climate as a consequence of anthropogenic

activities along with reduction in monsoon precipitation. A 100 cm deep sedimentary sequence is also processed for pollen, spore and phytolith observation in order to deduce palaeoecological conditions from the Chatla wetland situated in Cachar district of Assam. In addition, an extensive field work has been undertaken (by SKB) in Golaghat (Kajiranga wetland), Dibrugarh (Merbeel swamp), Dilli/Jeypore RFs and Hailakandi districts of Assam.

# Project- 8.2: Reconstruction of Quaternary vegetation dynamics and climate change in southern Madhya Pradesh

# Investigators: M.S. Chauhan & Kamlesh Kumar

Pollen, organic/inorganic carbon ratio and moisture content analyses of 2.2m deep sediment profile from Simariya Tal, Chhindwara District has brought out the vegetation shifts and concurrent climatic events in the region of southern Madhya Pradesh since the last 7,467 cal yr BP. Between 7,467 and 6,482 cal yr BP the region witnessed a warm and dry climate region, based on the sediment texture. The presence of gravels suggests that the sediments were accumulated under a pluvial environment. Around 6,482 to 5,742 cal yr BP, the region supported open mixed tropical deciduous forests, with scanty trees under a warm and less-humid climate attributed to reduced monsoon precipitation. The retrieval of aquatic elements signals the existence of the lake. The recovery of Cerealia and ruderal plants denotes that the region was under agricultural practice. Around 5,742 to 2,565 cal yr BP, the open mixed forests were succeeded by diversified tropical deciduous forests with expansion of the earlier existing trees and invasion of *Adina* cardifolia, Erythrina, Aeglemarmelos and Symplocos, depicting a warm and humid climate owing to active SW monsoon. This is also validated by the increased organic carbon content in the sediments. The congenial climatic conditions also favoured the escalation of agrarian practice. The lake assumed a wider expanse, which is indicated by the frequent presence of aquatic plants. The record of molluscan shells implies that the sediments were accumulated in a ponding environment.



Pollen diagram and Loss on Ignition curve of Simaria Tal profile



The mixed deciduous forests became much varied and dense around 2,565 to 1,250 cal yr BP as evidenced from increased frequency of the prominent forest ingredients, viz. *Madhuca indica*, *Holoptelea integrifolia*, *Syzygiumcumini*, *Terminalia*, etc. Further expansion of the lake is indicated by the frequent encounter of *Potamogeton* and *Typha* as well as the freshwater algae. The vegetation mosaic reflects that the region witnessed a warm and very-humid climatic condition. The depletion in the forest ingredients around 1,250 to 675 cal yr BP denotes that mixed deciduous forests turned sparse with sparingly distributed few trees as a consequence of a warm and less-humid climate in response to weak SW monsoon. Since 675 cal yr BP onwards, the recuperation of the mixed deciduous forest is inferred by the improvement in most of the forest associates. This proliferation of the forests signifies the prevalence of a warm and humid climate again due to active SW monsoon.

# Project- 8.3: Quaternary palaeoclimate reconstruction and palaeovegetation dynamics in the central Ganga Plain

### Investigators: M.S. Chauhan, Anju Saxena, Anjali Trivedi & Kamlesh Kumar

A manuscript entitled 'Holocene vegetation and climate change in Central Ganga Plain, based on pollen records from Chaudhary-ka-Tal, Raebareli district, Uttar Pradesh has been revised (with Anupam Sharma). The pollen, sediment texture and organic/ inorganic carbon analyses of the sediment profile has provided significant insights into the vegetation shift and climate change in the Central Ganga Plain since early Holocene. The pollen composition analysed from 10 surface samples of Sevan Tal (Raebareli district) reflects the dominance of nonarboreals (herbs) and low frequencies of the arboreals (trees & shrubs). This irregular display of most of the trees could be ascribed to low pollen productivity since majority of them are entomophilous. The prevalence of grasses, Cheno/Am, Tubuliflorae, Polygonum, etc. corresponds with their presence in the ground flora. The encounter of Cerealia, Brassica, Cannabis sativa, etc. envisages the proximity of agricultural land. Based on the changing pattern of prominent arboreals and nonarboreals in pollen assemblage throughout a 2.0 m thick sediment profile from Kikar Tal, the whole pollen sequence has been divided into the four distinct pollen zones in terms of vegetation and their corresponding climatic conditions during the Late Quaternary Period.

The results on vegetation, climate change and human habitation since last Glacial Maximum in Central Ganga Plain, deduced by multiproxy records from Lashoda Tal, Raebareli district, have brought out that around 21,723 to 18,782 cal yr BP vast stretches of open grasslands with scanty trees of Holoptelea integrifolia only occurred in the region under a cool and dry climate. Between 18,782 and 12,530 cal yr BP, open grassland continued, with few more trees portraying the amelioration of climate. Around 12,530 to 6,270 cal yr BP, much expansion of the forest groves interspersed with grassland were established with the onset of a warm and humid climate. The first encounter of cereal pollen around 10,000 cal yr BP elucidates the inception of agrarian practice. Around 6,270 to 2,150 cal yr BP, the further increase in the frequencies and number of trees deciphers that forest groves attained maximum diversification in response to a warm and relatively morehumid. The consistently increasing trend of Cerealia as well as other concomitant cropland weeds reflects the escalation in agrarian practice. From 2,150 cal yr BP to Present the diminishing trend of arboreals infers the existence of grasslands with scanty trees under a warm and dry conditions. A manuscript based on modern pollen rain assemblage of Lashoda Tal has been finalized.

# Project- 8.4: Late Quaternary vegetation and climate studies from lakes of Andhra Pradesh and northwest Uttar Pradesh

### Investigators: Anjum Farooqui, S.K. Shukla & Ranjana

Thirty-seven surface sediment grab samples from 5 km river channel (land to sea) have been collected from northern part of Krishna delta. Physico-chemical characteristics (salinity, sediment texture, metal-elemental concentration) and palynology are carried out on these samples. Results reveal a transitional shift in characteristic

fresh water to marine palynomorphs from land to sea. A ratio of marine versus terrestrial palynomorphs and arboreal versus non-arboreal forms is calculated in the given situation of tidal amplitude and the distance from the present day shoreline in the study area. Indicator palynomorphs and the magnitude of marine ratio are



Palynological study of sediments from Nawabganj Bird Sanctuary

estimated under present situation as modern analogue. This modern analogue is likely to help in studying the magnitude of tidal influx in core samples from the adjoining areas.

Two cores one each from Kanuru and Machilipatnam areas have also been studied from the north-eastern part of present day Krishna River delta. The net rate of sedimentation increased drastically between 3 and 4 ka, which was perhaps controlled tectonically in both the core sediments. The vertical stack of sediment deposited since ~6 ka in the study area is present at different depths from the ground surface. Palynological results reveal mangrove/ estuarine ecosystem since 6-3 ka in the region; indicating palaeoshoreline about 8-10 km inland from the present shoreline. Shoreline ingression is observed since the last 0.5-0.6 ka in Kanuru area, which indicates the subsidence in the area favouring ingression of sea water particularly in between the palaeo sand ridges formed in the region. The changes in relative sea level and tectonic activity in relation to climate since ~6 ka are inferred from the study of sedimentology and palynology in these two cores. Additionally, an exhaustive survey of Nawabganj Bird Sanctuary has been carried out (by AF & SKS) within 15 km range. Two trench samples (of 2.2 m & 1.4 m sedimentary profiles) and 32 surface sediment samples are collected from near to present day lake periphery. The study aims to gather history and origin of lake and climatic changes during Holocene in the gangetic plain.

# Project- 8.5: Vegetation succession and climate change in Garo Hills, Meghalaya and adjoining areas since Holocene

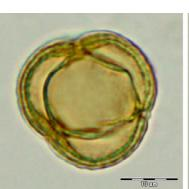
### Investigator: S.K. Basumatary


The surface samples (40) from Garobada area of West Garo Hills have been studied. The palynodata displayed the tropical deciduous forest composed of *Terminalia*, *Dillenia*, *Lagerstroemia* and *Semecarpus*. The abundance of aquatic and marshy taxa, namely *Nymphoides*, Onagraceae and Polygonaceae are suggestive of the perennial water logged condition in the region. The recovery of *Melastoma* pollen along with cerealia and *Brassica* indicates the forest deterioration and human activity in the region. Besides, a comparison of the palynodata of surface samples from butterfly mud puddling locations in Ultapani reserve forest of Assam and forest surface samples from the immediate vicinity reflects roughly the same in types and frequency of the modern pollen. The pollen recovered from both the sites indicate the vegetation in the region as primarily an evergreen forest composed of *Elaeocarpus*, *Litsea*, *Dillenia* and *Syzygium*.











Lagerstroemia

Rhododendron

Xanthium

Polygonum



Endangered wetland in Majuli Island, Assam

Palynological study on bat guano from Pipulbari Cave has been conducted. The palynodata displayed the tropical deciduous forest consisting of *Salmalia*, *Syzygium*, *Dillenia* and Combretaceae, which closely resembles with the present vegetation in the region. The bat guano deposit in the cave can be considered as a reliable source of palynodata, which can be used as a counterpart of surface soil palynodata in and around the region. In addition, a 1.0 m sedimentary soil profile from Kathali beel of West Garo Hills has been studied and signifies the existence of



View of Bat colony inside Pipulbari Cave, Meghalaya

tropical deciduous forest composed of *Lagerstroemia*, Anacardiaceae, *Schima* and *Salmalia* admixture with evergreen taxa *Mesua*, *Symplocos* and *Elaeocarus* under warm and humid climatic condition. The evergreen elements along with *Impatiens* are strongly indicative of the monsoonal activity in the region. 15 honey samples has also been pollen analysed and studied from the area. A field work has also been conducted in Garo Hills and Chakrachila wildlife sanctuary and collected polliniferous samples, surface, cave, and sedimentary soil samples.


# Project- 8.6: Quaternary mangrove ecosystem dynamics and sea level changes of the Mahanadi Delta and comparative assessment with Sundarbans Delta

# **Investigator: Shilpa Pandey**

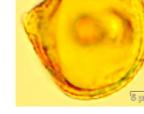
In order to comprehend the relationship between modern pollen deposits and their source plants, 22 surface sediment samples have been collected from the Lothian Island and palynologically analyzed. A total of 18 pollen taxa are found amongst which 14 pollen taxa are existing

in the local vegetation. A modern pollen database suggests that mangrove pollen averaged about 70% of the total pollen. *Rhizophora* is over-represented in the pollen spectra in comparison to their abundance in the local vegetation, while *Aegialitis rotundifolia* is under-





modern pollen studies are still sparse.



Rhizophora mucronata

represented. Other non-mangrove pollen are poorly

represented by their pollen in the sediments. The results

of the study have implications for interpreting the fossil

pollen data in the study region, particularly in the

Sundarbans and Ganges-Brahmaputra Delta, where

western part of Sundarbans. The entire profile is mainly

composed of silt and clay. Mangrove, dominated by

Aegialitis, Excoecaria, Ceriops and Kandelia,

characterizes the study area. The overall frequency of

occurrence reveals that genera like *Sonneratia* and *Rhizophora* dominate the assemblages throughout the

Pollen analysed a 1.7 m deep sediment profile from

Sonneratia sp.







Acanthus ilicifolius

core. Other mangrove taxa such as *Acanthus, Avicennia, Excoecaria, Bruguiera, Xylocarpus, Heritiera, Aegialitis* and *Phoenix paludosa* are abundant in restricted stratigraphic sequences. Thus, pollen analytical results of the profile are throughout marked by the dominance of mangrove and their associates pollen. Interpretation of the results is under progress and palynological data has to be fit within the chronological time frame when the <sup>14</sup>C dates of the profile will be available. In addition, 10 spider webs collected from Kaikhali and Jharkhali, South 24 Parganas Division (WB) are also studied to unfold the pollen deposition pattern.

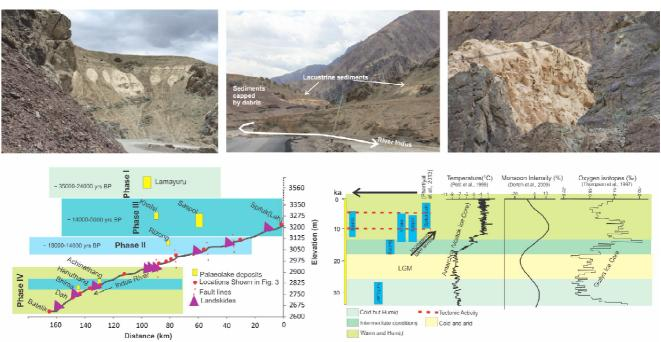
# Project- 8.7: Geomorphological and tectono-climatic signatures in Trans and Tethyan Himalaya during Quaternary Period: A multi-proxy approach

#### Investigators: Binita Phartiyal, Anupam Sharma, S.N. Ali, P. Morthekai & Debarati Nag

A transact between Nimo and Batalik along the Indus River in Ladakh region has been studied to consider the geomorphological landform evolution during the Quaternary based on the distribution of the sediments along the valley. Mass movements, catastrophic land sliding and tectonic activity transported material from steep slopes to valley bottoms which were responsible for forming lakes (preserved as thick piles of fine sediment), while the outburst floods redistributed sediment down valley. Three phases of lake formation are recorded in the 136 km stretch- ~35,000 to 26,000 BP (Lamayuru palaeolake), 17,000 to 13,000 BP (Rizong palaeolake) occupying 35 km of the valley length, and 14,000 to 5,000 BP (Khalsi-Saspol palaeolake) 55 km in length and having the highest lake levels. The lake formation is attributed to deglaciation after the last glacial maximum and Holocene warming. Tectonic activities (seismites) are concentrated only at 10 and 6 ka. In addition, grain size analysis, TOC and mineral magnetic proxies of four palaeolake sections (Saspol: 25 m thick, Khalsi: 27 m, Bhima: 10 m & Achinathang: 10 m) along the Lower Indus (between Nimo & Batalik) are also being studied for palaeoclimate studies.

Samples for OSL and AMS chronologies of these sections are also processed.

Samples of two glacial lakes from the Khardungla (5,602 m), one of the highest pass of the world that separates the Indus Valley and Shyok Valley, have been analysed for multi-proxy studies using textural, sedimentological, mineral magnetic, geochemical, biotic (palynofacies and diatoms) and isotopic data. The existence of a 185 km valley lake during the Late Quaternary (~20 ka BP) in the Ladakh Himalayas, occupying the present day Tangtse and Shyok River valleys, covering an area of 1,150 sq km is the result of western extension of the present day Pangong Tso lake. The area lies in the active zones of Karakorum Fault and Shyok Suture in NW Trans Himalaya. In spite being washed away by the combined effects of active tectonics and intense erosion, the buff colored clay-silt-sand lacustrine facies is well-preserved at few places and is also exposed almost continuously on both banks of the rivers indicative of the existence and extent of this lost lake.



Palaeolake sequences along the River Indus; Longitudinal profile of the Indus Valley with different climatic phases; Comparison of the distribution of palaeolake deposits in the Indus Valley to the temperature, monsoon intensity and Guliya Ice core dataset, and showing the major climatic and tectonic events in the past 35 ka

The geochemical including isotope data generated on the Indus, Shyok Rivers, their tributaries and other first order and hot spring in collaboration with CIMFR (Dhanbad) and PRL (Ahmedabad) is under process of investigation. Additionally, a field work has been conducted (by BP & DN) in regions along the Spiti Valley which preserves the vestiges of once existing lake system. Main types of sediment those are present in the valley (fluvial terraces, lacustrine sediments, glacial & landslides deposits) are observed and mapped. The Quaternary landform features are physically examined through ground check and photographed. The dry beds of the glacial lakes are dug up making a pit for continuous sample collection. An only 50 cm core is also retrieved from the lake. Palaeolake deposits have been recorded. Samples have also been collected for diatom and thecamoebian studies. The localities– Dhankar Lake 1 (altitude 4,148 m), Dhankar Lake 2 (4,162 m) and Schiling Lake (3,647 m) in Upper Spiti Valley; and Nako Lake (3,634 m), Shalkhal (3,116 m) and Reti (3,228 m) in Lower Spiti Valley are under study.

# Project- 8.8: Late Quaternary climate and glacial history from the western Himalayan region

# Investigator: P.S. Ranhotra

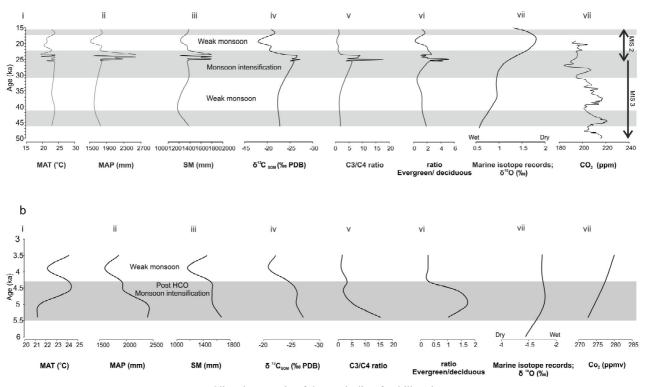
Palynological analysis of the subsurface sediments from the Gangotri and Dokriani glaciated valleys (Garhwal) is in continuation for the vegetational and climatic reconstructions. A 125 cm deep sedimentary profile (KHR-BUG) of the Dokriani Valley consists of dark peat and peaty clay. The peat samples have been radiocarbon dated at three depths and the dates recovered are around 7,090  $\pm$ 200 Ca yr BC at depth 110-115 cm, 5,390  $\pm$ 90 Ca yr BC at depth 75-80, and 2,310  $\pm$ 130 Ca yr BC at depth 54-56 cm from the surface. This shows that the profile covers almost entire Holocene time. A 235 cm deep profile from Tapovan palaeolake (Gangotri Valley) has been OSL dated (at PRL Ahmadabad) at three depths and dates produced shows inversion, viz. 756  $\pm$ 92 yr BP at depth 230 cm, 1,808  $\pm$ 133 yrs BP at depth 130 cm, and 960  $\pm$ 74 yrs BP at depth 70 cm from the surface and covers the late Holocene part. However, based on sedimentology three lacustrine phases have been identified within the sequence that can be related to GLOF episodes. An attempt has been made to generalize the extent of the Gangotri glacier during Holocene, based on the previous reconstructions with more addition of radiocarbon dates available from the palaeoclimatic studies carried out from various geomorphic features at different altitudes within the valley. A manuscript on the aspect has been finalized.



Project- 8.9: Vegetation based reconstruction of Late Quaternary climate of the eastern Himalayas Investigator: Ruby Ghosh

Pollen, phytoliths and  $\delta^{13}$ C signatures of soil organic matter from two fluvial sedimentary sequences of the Darjeeling foothill region, eastern Himalayas have been used to portray palaeoclimatic oscillations and their impact on regional plant communities over the last ~50 ka. Quantitative palaeoclimate estimation using coexistence approach on pollen data and other proxies indicate significant oscillations in precipitation during the late part of MIS 3 (46.4-25.9 ka), early and middle part of MIS 2 (25.9-15.6 ka), and 5.4 to 3.5 ka. A comparison between monsoonal rainfall, MAT and palaeoatmospheric CO<sub>2</sub> with floral dynamics since last ~50 ka indicates that these fluctuations in plant succession were mainly driven by monsoonal variations. Additionally, surface soil samples collected along a tropical to temperate (138-3,566 m) elevational gradient of the Darjeeling Himalayas have also been done with chemical analysis for both pollen and nonpollen palynomorphs (NPP) to explore the modern vegetation-climate relationship in this part of the Himalayas.

Phytolith formation in plants is commonly thought to be influenced by variations in temperature, precipitation and other environmental factors. The objective of this study is to test how variations in different climatic and edaphic factors, i.e. temperature, rainfall, actual evapotranspiration (AET), potential evapotranspiration (PET), moisture index (MI) and soil pH along a tropical– temperate elevation gradient (150-2,456 m a.s.l.) in the Darjeeling Himalayas would influence the variability and plasticity of formation and frequencies of phytoliths in



#### Climatic scenario of the Darjeeling foothill region

(a) Between ~50 and 15 ka: Variations of (i) MAT, (ii) MAP and (iii) SM, and (iv)  $\delta^{13}$ C records with their effect on (v) C3 and C4 plant diversity, and (vi) evergreen to deciduous plant ratio (present study) and their correlation with global (vii) MIS data (SPECMAP data; Imbrie & McIntyre, 2006), (vii) pCO, concentration (Ahn & Brook, 2008).

(b) Between ~ 5.5 and 3.5 ka: Variations of (i) MAT, (ii) MAP and (iii) SM, and (iv)  $\delta^{13}$ C records with their effect on (v) C3 and C4 plant diversity, and (vi) evergreen to deciduous plant ratio (present study) and their correlation with (vii) MIS data (SPECMAP data; Imbrie & McIntyre, 2006) (vii) pCO, concentration (Indermühle et al., 1998).

Shades distinguish comparatively stronger monsoon over the last  $\sim$ 50 ka. Three major phases i.e., between 46.4 and 41.2 ka, 31 and 22.3 ka and 5.4 to 4.3 ka of monsoon intensification have been observed.

а



*Thysanolaena maxima*. Among the 16 phytolith types, frequency, diversity and morphometric sensitivity of some consistently occurring morphs, viz. stomate, cuneiform bulliform, three-lobates and bilobates have been studied in detail to trace their sensitivity to changing

environmental factors along the studied elevation gradient in Darjeeling. The study demonstrates that the diversity and morphometric attributes of T. maxima phytoliths are plastic in their response to different environmental factors.

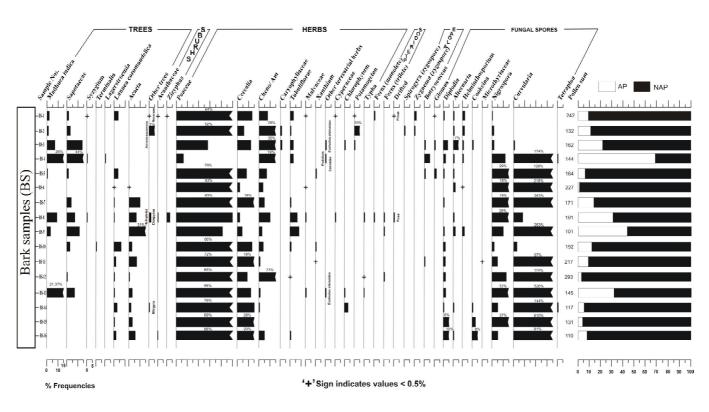
# Project- 8.10: Quaternary vegetation and climate change in north and northwestern regions of Chhattisgarh

# Investigators: S.K. Bera & M.F. Quamar

Pollen analysis of 16 modern tree bark samples from Manendragarh Forest Range of Koriya district has revealed the dominance of non-arboreals (herbs) over the arboreals (trees & shrubs). The trees, among the arboreals, constitute an average of 17.23% pollen in the total pollen rain, whereas the average contribution of shrubs is only 0.33%. The non-arboreals have an average of 82.44% pollen in the total pollen rain. Pollen analysis of 12 surface samples from Chhuhi Lake area of the district has also been completed, which showed the dominance of non-arboreal taxa (av. 60.07%) and low representation of arboreal taxa (av. 39.89%).

The field work in Korba district has been undertaken and collected 5 sediment profiles/cores for pollen analysis. Besides, 142 surface samples are also picked up from different forest stands to understand pollen deposition pattern in the region In addition, 16 modern tree bark samples and 5 spider web samples are also collected. Pollen analysis of spider web samples from Bhulsidih area has been accomplished. It demonstrates the complete dominance of non-arboreals (av. 92.37%) over the arboreal taxa (av. 7.62%).







# **Polar Research Group**

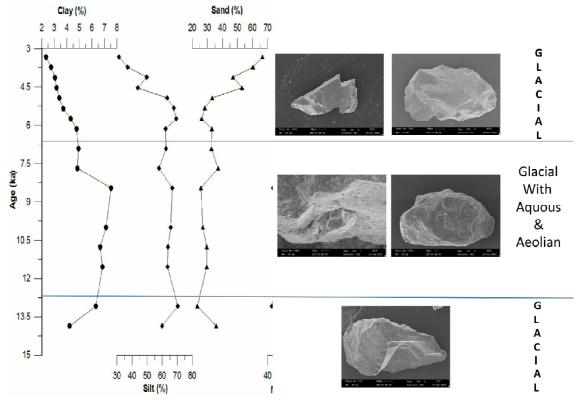
# Project- 9.1: Deciphering the Quaternary climate history of the Polar Regions: Multi-proxy studies from Antarctica and Arctic

# Investigators: Ratan Kar, Abhijit Mazumder & Pawan Govil

Palynological studies on surface samples of the Ny-Alesund region, Svalbard are being continued to develop the modern analogues for interpreting the vegetational changes of the past vis-à-vis the climatic oscillations. In spite of the poor yield of palynomorphs, even in the surface sediments, an attempt has been made to understand the relationship between the modern pollen assemblages and the vegetation from which they are derived. Most of the pollen is from the surrounding non-arboreal herbaceous taxa with very few representatives of extra-local elements. 30 samples from a 1.5 m trial-trench have been taken up for further studies. Marine signatures are present in the lower part of the trench in the form of shell fragments and the upper part is terrestrial with a peat band separating the two. Samples are being chemically processed for the release of palynomorphs to check the potentiality for qualitative and quantitative studies.

The four fresh water lake sediment cores from Schirmacher Oasis, East Antarctica have been identified

in which one sediment core from Proglacial Lake (P11), two from Land locked lakes (L-49/27 & L-51), and one from Epishelf Lake has been used. These cores were collected during the 32<sup>nd</sup> Indian Scientific Antarctic Expedition. The selective core samples are used for sedimentological and geochemical analyses. Ten radiocarbon dates have been obtained, out of 12 sediment samples. These dating belong to 3 sediment cores from Schirmacher Oasis. The extrapolation has been done based on the dates and age-depth model has been calculated and prepared in graphical presentation. The dataset on different proxies (grain size distribution, biogenic silica & total organic carbon) have been plotted against the ages. 50 sediment samples have been analyzed for the biogenic silica concentration. Biogenic Silica (BSi) was measured by wet alkaline extraction method, whereas dissolved silica in diluted samples was measured using molybdate blue spectrophotometric method.



Sand, silt and clay % along with quartz microtexture SEM photos from P-11 lake in Schirmacher Oasis



# Project- 9.2: Study of Quaternary climatic conditions of the Polar Regions using integrated multiproxy data

# Investigator: Vartika Singh

The dinoflagellate cysts- *Bitectatodinium*, *Operculodinium*, and thecamoebians like *Arcella* and *Difflugia* have been recorded in significant numbers from the fjord sediments of Arctic. This is providing some initial data important to understand the impact of warming induced melt water flow on the productivity of the fjord. The relative abundance of thecamoebians and dinoflagellate cysts is being studied and is providing signature of melt water influence in the inner part of Kongsfjorden. The anthropogenic carbon particles are also being studied and documented from the fjord sediments. The study of lake surface sediments reveals fairly good amount of diatom frustules over other organic content. The sub-surface sediments however, have considerably low diatom frustule concentration. This inference is being assessed and searched in the light of productivity as a causal factor. The Luminescence dating of trench sediments is being carried out (at PRL, Ahmedabad) for the reconstruction of climate and sea level changes.

The study of Antarctic marine diatoms is being supplemented by geochemical data on the presence and amount of organic and inorganic fractions of carbon to further our understanding of the global carbon budget.

# **Dendrochronology Group**

# Project- 10.1: High-resolution palaeoclimatology of western Himalaya

# Investigators: R.R. Yadav & K.G. Misra

Standardized Precipitation Index (SPI), a drought index, has been reconstructed using tree-ring width chronologies of Himalayan cedar (*Cedrus deodara*) prepared from two ecologically homogeneous settings in Kumaun region, extending 7-month SPI of May (SPI7-May) back to 1720 CE. The calibration model capturing 60% of variance in the observed SPI series (1902-1967) is the strongest so far from the Indian region. The SPI reconstruction revealed high year-to-year variability with 1816 (SPI -1.92) and 1737 (SPI +2.33) the driest and the wettest years, respectively. The five year mean of reconstructed SPI revealed multiyear droughts in 1920-1924, 1782-1786, 1812-1816, 1744-1748, 1964-1968, and pluvial in 1911-1915, 1723-1727, 1788-1792, 1758-1762 and 1733-1737. The SPI7-May was found to be significantly correlated with wheat-barley productivity data of Almora in Kumaun, close to tree ring sampling sites.

The tree-ring samples have been collected (by KGM) from climate sensitive and open forests sites for long term climate reconstruction in Kinnaur, Himachal Pradesh. 10 samples of *Pinus wallichiana* and 22 samples of *Cedrus deodara* are collected from areas around Purbani and Rarang. Extensive survey of adjoining areas is done to select old trees for sampling.

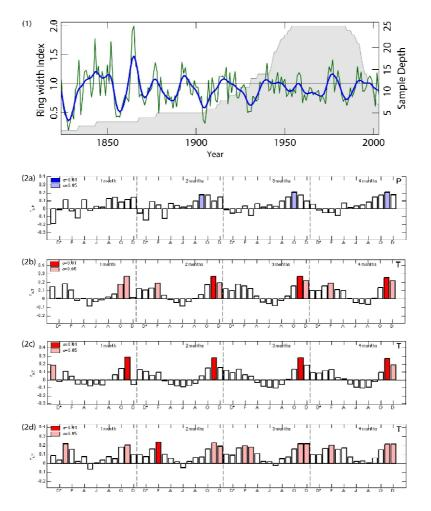
Project- 10.2: Tree-ring analysis from high altitude areas of Himalayan region: A comparative approach with emphasis on the eastern sector

### Investigator: S.K. Shah

Total 504 tree-ring core samples of four conifer taxa, viz. *Abies densa, Larix griffithiana, Juniperus indica* and *Tsuga dumosa*, and one broad-leaved taxa (*Betula utilis*) have been collected from the north Sikkim. In addition to this, 10 scrub samples of *Juniperus squamata* are also collected. All tree core samples have been mounted in wooden block for further analysis. Total 149 tree-ring samples of *Abies densa* collected from three localities are cross-dated.

Tree-ring analysis of *Toona ciliata* Roem. (Toon) from the subtropical wet hill forests of Kalimpong, Eastern Himalaya has been conducted. Based on this study, 180 years long tree-ring width chronology (spanning A.D. 1824-2003) is prepared and its relationship with regional climatic parameters is established. Besides, tree-ring samples of *Cedrus deodara* collected from Himachal Pradesh, Western Himalaya is also cross-dated and measured. Three chronologies are prepared ranging from 334 to 614 years.





(1) Tree–ring chronology of *Toona ciliata* extending from AD 1824 to 2003 along with number of core samples used to develop tree–ring chronology. The thick line represents the smoothing spline with a 50% frequency cut off of 10 years. (2a-2d) Seasonal correlation results summary of seasonal climatic signals in tree–ring data of *Toona ciliata*. Correlation of tree-ring variable with monthly, 2–months, 3–months and 4–months: (2a) precipitation, (2b) mean temperature, (2c) maximum temperature, and (2d) minimum temperature for ending months from November preceding the growth year through December of the growth year. Monte-Carlo-derived significance of correlation (Meko et al. 2011) is shown in colors on left top corner of each figure for levels 0.01 and 0.05

# Thrust Area 6:DOMESTICATION OF PLANTS, EARLY FARMING AND ECOSYSTEM<br/>DYNAMICS DURING HOLOCENE/ ANTHROPOCENE

# Palaeoethnobotany Group

# Project- 11.1: Palaeoethnobotany: Ancient man, plants and environment in northern, eastern and northwestern India

# Investigators: Chanchala Srivastava & A.K. Pokharia

The palaeoethnobotanical investigation of carbonized seeds and fruits has been carried out from the cultural horizons of Chalcolithic, Northern Black Polished Ware, Sunga and Kushan Periods at archaeological site Maner (25° 38′ 33" N: 85° 52′ 15" E), District Patna in middle Ganga Plain, just opposite to site Chirand in District Saran (Bihar). The material from ancient Maner is collected in collaboration with ASI, Patna Circle. Field crop remains and their associates recovered from the site belong to

Cereals (Oryza sativa: cultivated rice, Hordeum vulgare: barley), minor crop (Coix lacryma jobi: Job's tears) silicified, millet (Echinochloa crus-galli: sawan), legumes/pulses (Vigna sp.: black/green gram, Lens culinaris: lentil), fibre-crop (Salmalia malbaricum: silkcotton), weeds and wild taxa (Andropogon sp.: blue stem grass, Argemone Mexicana: Mexican thistle, Cheno-Ams, Cleome sp.: spider weed, Commelina sp.: day flower faint, Desmodium gangeticum: tickclover,



Carbonised remains from Early Historic Rajdhani : a) *Oryza sativa* (cultivated rice), b) *Oryza rufipogon* (wild rice), c) *Hordeum vulgare* (barley), d) *Lens culinaris* (lentil), e) *Lathyrus sativus* (grass pea), f) *Vigna* sp. (cotyledons), g) *Vigan radiata* (green gram), h) *Vigna mungo* (black gram), i) *Pisum arvense* (field pea), j) *Macrotyloma uniflorum* (horse gram), k) *Vicia sativa* (common vetch), i) *Vicia hirsuta* (tiny vetch), m) *Paspalum* sp. (kodo-millet), n) *Rumex* sp. (dock), o) *Andropogon* sp. (blue stem grass), p) *Setaria* sp., q) *Coix* seeds (job's tear), r) *Ziziphus mauritiana* (cultivated uujube)

*Eleusine* sp.: goosegrass, *Fimbristylis* sp.: fimbristylis sedge, *Indigofera hirsute*: hairy indigo, *Medicago* sp.: blue alfalfa, *Polygonum barbatum*: knotweed, smartweed, *Rumex* sp.: labbibi, *Solanum* sp.: nightshade, *Trianthema triquetra*: red spinach, *Vicia sativa*: common vetch, and *Ziziphus* sp.: Jujube). Additionally, botanical remains have been retrieved from soil samples, collected by the team from Dept. of Ancient Indian History & Archaeology, LU from ancient site at Biland Khera, District Hardoi (UP) in middle Ganga plain.

Archaeobotanical samples from a early Historic site– Rajdhani in Maharajganj district (UP), datable to 800-200 BC have been analysed. The finds include the remains of *Oryza sativa* (rice), *Hordeum vulgare* (hulled barley), *Lens culinaris* (lentil), *Lathyrus sativus* (grass pea), *Vigna radiata* (green gram), *Vigna mungo* (black gram), Macrotyloma uniflorum (horse gram) and Pisum arvense (field pea). Associated with these crop remains as an admixture, the remains of Oryza rufipogon, Vicia sativa, Vicia hirsuta, Paspalum sp., Rumex sp., Andropogon sp., Setaria sp., Coix sp. and Ziziphus mauritiana as weeds and other wild taxa have also been recorded. Besides, samples collected from Kotada-Badli, a Late Mature Harappan site in District Kachchh (Gujarat), dated to 2200-1900 BC, have been analyzed. The studies carried out brought to light the dominance of small-grained millets (Setaria sp., Setaria italica & Panicum sp.) in comparison to large-grained cereal (Hordeum vulgare); suggesting human adaptation in response to weak SW monsoon. Also participated in the excavations and collected botanical remains from Chandravati site in District Sirohi (Rajasthan).

# Thrust Area 7:GEOCHRONOLOGICAL AND GEOCHEMICAL PARAMETERS FOR<br/>HIGH RESOLUTION DATING, CORRELATION, PALAEOCLIMATIC,<br/>TECTONIC AND PROVENANCE STUDIES

# Geochronology and Geochemistry Group

Project- 12.1: Carbon dating and its application in Quaternary studies

# Investigator: C.M. Nautiyal

A total of 111 samples have been processed for benzene, 147 samples counted in the Ultra Low Background Liquid scintillation Counter, and the calibrated ages calculated for them. These included sediment samples, such as charcoal and wood samples from archaeological sites, lake shores, etc. and also the standard and background samples. Calibrations are carried out using new standard. The dated samples included samples belonging to the Late Quaternary period under consultancy, for Institute projects, and also for collaborative work. The required chemicals, component are procured, glass components fabricated in the laboratory and using them, another benzene preparation system is assembled and improved which is under testing now.

# Project- 12.2: Development of OSL, geochemical and stable isotope laboratories

# Investigators: Sunil Bajpai, Anupam Sharma, Pawan Govil, Kamlesh Kumar, Shailesh Agrawal, S.N. Ali, P. Morthekai & M.C. Manoj

Contemporary science is being transformed increasingly from qualitative mode to quantitative mode and by integrating data from several allied disciplines for a comprehensive understanding of the subject. Therefore, it is important to develop laboratories for sophisticated analytical instrumentation within the institute, so that the dependency on outside agencies is minimized and higher goals may be achieved. In view of the development (procurement & establishment) of standard laboratories, several instruments, such as ICP-MS, IRMS, GCMS and TL/OSL reader have already been procured in the first phase. Along with procurement of these instruments, specifications have been drawn for the new lab setup to host these instruments as well as preparation of samples for measurement/analysis. Since sample preparation is the most important and critical step in any analytical laboratory, adequate measures have been taken including setting up a Class 1000X CLEAN LAB. In order to maintain temperature and continuous positive pressure in the laboratory, air handling units and other lab related accessories, which will be required later at the time of running the instruments, have also been procured.

Important steps taken are- i) finalization of specifications for clean rooms (partitioning, flooring, ceiling & air handling unit) to establish TL/OSL and geochemistry laboratories, and a global tender has been floated for the same, ii) evaluation of technical bid related with clean rooms, followed by preparation of comparative chart and opening of the financial bid. The purchase order has since

www.bsip.res.in

been placed with the L1 firm, and iii) preparation and evaluation of specifications for oven, fume hood, air handling unit, block hot plate, acid distillation unit, disc mill, furniture, gas cylinders, chemicals, milli-Q water plant, etc. (the delivery of items is in progress).

The laboratory establishment is a continuous process wherein commissioning and installation of already procured items go hand in hand with the procurement process for the next batch of instruments. In this regard, procurement of several more equipments (XRD, FE-SEM & Particle Size Analyzer) and some other units of TL/OSL laboratory has been undertaken with the following steps-i) preparation of specifications for XRD, FE-SEM and particle size analyzer in consultation with the user community, and ii) open tenders are floated for the same and evaluation of technical and financial bid is done. The committee negotiated the price with the firms which quoted the lowest rate (L1) and recommended that the procurement of these instruments from the respective L1 firms may be initiated. Following the approval, purchase orders for the equipment have been issued and LCs are also opened. Currently, the fabrication work of the laboratory is going on in full swing and is expected to be completed soon. Once it is done, the installation of already procured equipments will be initiated and after calibration and standardization of the machines, routine analyses will be started. The TL/OSL reader has been already installed temporarily and the bench marking/ reproducing the results is in progress.





Thrust Area 8:

INDIA-ASIA COLLISION AND HIMALAYAN UPLIFTS: PALAEOBOTANICALAND ASSOCIATED BIOTIC SIGNATURES FROM SEDIMENTARY RECORDS OF WESTERN HIMALAYA

# Project- 13.1: Biota from sedimentary sequences of Indus-Suture Zone, Ladakh Himalaya: Biostratigraphical, palaeoenvironmental and palaeogeobiographical implications

Investigators: Sunil Bajpai, Madhav Kumar, Anupam Sharma, Gaurav Srivastava, V.V. Kapur & Shailesh Agrawal

The Ladakh Himalaya (north-western India) contains deep valleys and high peak mountain ranges. The origin and evolution of these long and wide ranges of mountains is linked to the convergence of the active continental collision during the Cenozoic era. However, there are certain problems that are not yet resolved particularly the timing of the collision, material supplied in the collision zone, processes occurred during this time, etc. Therefore, the aim is to address these issues using palynology, palaeobotany, palaeontology, geochemistry including isotopes systematic techniques. Integration of micropalaeontological and palynological/palaeobotanical data will help to determine the age and environments of deposition of the various pre- and post-collision sedimentary units in the Indus-Suture Zone, and understanding the implications of this data for the collision history. The study of vertical and lateral distribution pattern of pollen/spore/dinoflagellate cyst, dispersed organic matter content (in a sedimentological framework) should be used for characterization of sub-environments and lateral facies variation. Palaeoclimatic and

palaeobiogeographic interpretations will also be made on the basis of mega- flora and fauna. Characterization of rocks using geochemical and isotopes will ascertain the provenance and environmental condition prevailing during its formation.

A variety of samples have been collected from the Indus Tsangpo Suture Zone (ITSZ) for palaeobotanical, paleontological and geochemical studies in Kargil, Taruche-Saspoche, Nimu-Chilling, Hemis, and Upshi-Lato areas. Thin sections are prepared for the samples collected from Nimu-Chilling area, which yielded a rich assemblage of foraminifers. The samples from Tauche-Saspoche area have been processed separately for palynomorphs and slides are prepared for the productive samples. Samples from Kargil area are also macerated for the recovery of microfaunal elements and few productive horizons have been demarcated. Samples from the Kargil area are processed separately. The samples for geochemical including isotopic studies will be taken up once the facility is established in the institute.

# Thrust Area 9:PREPARATION OF BOOKS, CATALOGUES, ATLASES, DATABASES,<br/>DIGITIZATION OF LIBRARY, MUSEUM, HERBARIUM AND OTHER<br/>HOLDINGS

# Project- 14.1: An atlas of Vindhyan stromatolites

### **Investigator: Mukund Sharma**

Stromatolites recorded from the carbonate units of the Semri Group have been photo-documented and details have been finalized for the atlas. Diversity of stromatolites of the Bhander Group is being processed for recording the details.

# Project- 14.2: Revision of Indian species of Glossopteris

### Investigators: K. J. Singh & Anju Saxena

Nine species of the genus *Glossopteris* viz., *G.* asansolensis, *G* bunburyana, *G.* danae, *G.* manjuiae, *G.* schopjii, *G.* schimperi, *G* ednae, *G.* kusumiae and *G. raylei* reported from the Barakar Formation of Churulia area, Raniganj Coalfield have been reinvestigated and compiled for the monographic work. These species have



not been included in the existing monograph of *Glossopteris*. The database of these species incorporating all the morphological details, their stratigraphical occurrences, localities, synonymy, text

figures, photographs and reconstructions, etc. has also been prepared. Some of the old literature describing and documenting *Glossopteris* species has been consulted.

# Project- 14.3: A catalogue on Upper Gondwana (Jurassic-Cretaceous) plant megafossils of India Investigators: Neeru Prakash & Neelam

For the preparation of catalogue, relevant literatures of Indian researchers have been consulted and taxonomically documented indicating author's name, year of publication, locality, age and abstracts. Besides, generic diagnosis of taxa and description with its classification and text figures or photographs are been included.

Project- 14.4: An annotated bibliography on Indian Gondwana palynology Investigators: Neerja Jha & Neha Aggarwal

Palynological literature has been collected on Indian Gondwana. Their abstracts have been added or noted. Editing and abbreviation of abstracts in order to bring out the matter in a concise form have been completed and finalized.

# Project- 14.5: Tertiary plant megafossils from India (2006-2017)

# Investigator: Rashmi Srivastava

Sorting and preparation of references and generic/ specific details of the megafossils genera described from 2006 onwards are being continued. Further work is in progress.

# Project- 14.6: Calcareous nannofossil records from India

# Investigators: Jyotsana Rai & Abha Singh

Line drawings of various nannofossil taxa belonging to several Jurassic, Cretaceous and Tertiary nannofossil families are under preparation. List of nannofossil species after 2007 from India have been prepared and the catalogue work is in progress. The prepared sketches containing details of anatomical and morphological features with labeled diagrams, explains clearly the family and genera characters useful for identification. It will also help in comparing LM and SEM images of the same nannofossil taxa.

# Project- 14.7: Pollen flora of tropical deciduous forest, Assam, Northeast India Investigators: S. K. Bera & Swati Tripathi

Pollen morphometric examination of 81 plant species belonging to 64 genera under 38 families from different reserve forests of Assam has been performed. Formulation of phenological table, photo-documentation and comparative interpretation is under progress. Fresh polliniferous material (flower/ stamen) of some important constituents (arboreals & non-arboreals) of tropical deciduous forest of Brahmaputra and Barak valley is collected during field visit to Assam.





# Work other than Institute Projects

A field work has been carried out (with Vu Anh Thu of Vietnam) in part of the Vindhyan Supergroup exposed in Chitrakut district, Uttar Pradesh, and collected sets of systematic samples from different lithological units of the Semri Group for the palaeobiological studies.

# Mukund Sharma

Two types of fossil demosponge have been identified among the earlier recovery of the biota (pollen grains of angiosperms & lower invertebrates) both in thin sections and macerated residue of the laminated chert from Tertiary sequence of Gujarat. They are closely resembled with the extant forms– *Sycon* and *Leucosolenia* of Scypha, usually found in shallow marine water.

# Sunil Bajpai, R.S. Singh & Rupendra Babu

A manuscript entitled 'Morphologically complex organic-walled microfossils (OWM) from the Late Palaeoproterozoic-Early Mesoproterozoic Chitrakut Formation, Vindhyan Supergroup, Central India and their implications on the antiquity of eukaryotes' has been finalized.

# V.K. Singh & Mukund Sharma

A review paper entitled 'Advent and decline of the genus Glossopteris Brongniart in the Talcher Coalfield, Mahanadi Basin, Odisha, India' has been finalized. It deals with the distribution of the genus Glossopteris and its fructifications in different formations of the Talcher Coalfield. The study shows how this taxon appeared in the earliest Permian Talchir Formation and evolved and diversified through the Karharbari, Barakar, and lower Kamthi formations, and ultimately vanished in the Early Triassic upper Kamthi Formation. Barren Measures Formation is devoid of any mega plant fossil. The study also shows that the lower Kamthi Formation of the coalfield has the maximum diversity of Glossopteris (47 species) among all the known localities of this formation exposed in Indian Gondwana. Very low diversity of Glossopteris in the upper Kamthi Formation of Talcher Basin demonstrates that this palaeogeographic area would have experienced more arid conditions in Early-Middle Triassic period as compared to the mellowing climatic conditions prevailing during the same time period in the Panchet Formation (= upper Kamthi Formation) of other areas of Son-Mahanadi and Damodar basins.

K.J. Singh & Anju Saxena

Plant megafossils recorded from the Kamthi Formation of India have been assessed. The formation is mainly exposed in the Mahanadi, Godavari and Wardha basins and has been critically analysed on the basis of its megafloral and palynological contents, and the lithological aspects by earlier workers who variously assigned its age as Late Permian, Early and Late Triassic. An endeavour has been made to compile all the known plant fossil records from the Kamthi Formation for better understanding of its floral and biostratigraphical significance. Known records of the plant megafossils from the formation reveal dominance of the *Glossopteris* flora and paucity of the *Dicroidium* floral elements; suggesting a transition between Late Permian and Early Triassic.

# Rajni Tewari, Arun Joshi & Deepa Agnihotri

Twenty-five samples have been analyzed (with Ram Awatar & Shreerup Goswami) from bore-hole SGT-4, drilled in Ghunghuti area in the western part of Sohagpur Coalfield, District Shahdol (MP). Spores and pollen grains have been recovered from eight samples. On the basis of quantitative and qualitative analyses of the samples, two palynoassemblage zones have been identified in ascending order. Palynoassemblage-I (at 242.70 -203.25 m depth) reveals the dominance of the palynoflora-Scheuringipollenites and Faunipollenites, and Palynoassemblage-II (at 154.05-19.25 m depth) contains striate disaccate pollen grains- Faunipollenites and Striatopodocarpites in prominence; suggesting a Late Permian age of the strata. Of the two palynoassemblages, the second one corresponds to Raniganj Formation and is equivalent to Middle Pali Member of the Pali Formation, while the underlying first palynoassemblage is equivalent to the lower Barakar Formation.

Diverse and well-preserved palynomorphs have been recovered from the ammonoid *Cylolobus walkeri* bearing youngest bed (0.45 m) of the Gungri Formation, Spiti Valley. The palynofossils reveal the dominance of striate bisaccate pollen grains along with *Lunatisporites pellucidus* and *Gondisporites raniganjensis*; suggesting a Late Permian age of the strata. However, the assemblage also shows FAD (First Appearance Datum) of certain key Early Triassic palynotaxa like– *Kraeuselisporites cuspidus, Lundbladispora obsolete, Osmundacidites senectus, Alisporites asansoliensis, Infernopollenites pseudoclaustratus, Falcisporites australis, Goubinispora indica, Satsangisaccites* 



*nidpurensis, Chordasporites australiensis*, etc.; suggesting latest Permian age (Dorashamian Stage) for the Ghungri Formation. The presence of Dorashamian palynomorphs along with some Early Triassic palynomorphs recorded from the Lingti Road Section clearly suggest that there was continuous deposition of Permian and Triassic sediments at PTB in the classical locality of Spiti Valley. The study is further supported by the conodont records reported by earlier workers.

# Rajni Tewari & Saurabh Gautam

The palynocomposition of the bore-hole NP-50 from Nand Besur Coalfield, Nagpur district, Maharashtra is compared with the previously known palynoassemblages from the Early Triassic sediments of Damodar, Godavari, Rajmahal, Satpura, Son-Mahanadi and several other Indian Gondwana basins. The data on the aspect has been finalized. Besides, one manuscript on the Late Permian palynoassemblage from Chalburdi area, Chandrapur district has also been documented.

# Srikanta Murthy & O.S. Sarate

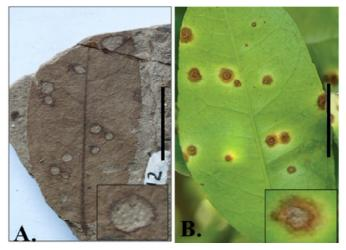
Fossil woods collected from the Tipam Group (Late Miocene) of Laljuri situated near Kumarghat in the Unakoti district have been studied. They are identified as *Kayea* (Calophyllaceae), *Dipterocarpus* and *Shorea* (Dipterocarpaceae), and *Cynometra* and *Millettia* (Fabaceae). Their occurrence in the flora indicated tropical warm and humid condition in Tripura during the period of deposition. Almost all the fossils in the present assemblage were diffused porous. This indicated tropical conditions with little seasonality in the region in that period. A manuscript based on this study is prepared and finalized.

# R.C. Mehrotra, Gaurav Srivastava, Nivedita Mehrotra & S.K. Shah

The finding of the genus *Annona* is significant because it serves as yet another example of an angiosperm family found in South America and Africa that may have boarded the Indian raft when India was attached to Madagascar, reported on the basis of pollen from Kachchh. The Vastan occurrences represent a continuous record from the Indian latest Cretaceous, through the Palaeocene, based on multiple vegetative entities. The well-preserved fruit is morphologically similar to *Annona palustris* L. At present the dispersal history of the family into India represents an origin in the Lower Cretaceous of North America with later dispersal to South America and Africa and then onto India, as it is recorded from the sedimentary beds associated with the Deccan volcanics. Another angiosperm family– Dipterocarpaceae is also found in Vastan with a similar phytogeographic distribution.

### Mahesh Prasad, Hukam Singh & S.K. Singh

The presence of gall-like lesion marks in the fossil leaves of *Citrus aurantium* Linn. has been reported from Late Tertiary sequence of Mahuandar Valley (Jharkhand State). Generally, the gall lesions are rounded, oval to circular in shape and 1-2 mm in diameter, however there are some irregular shaped lesions (more than 3 mm in diameter). They occur mostly near the midrib, in between the margin and in lower as well as in upper portion of



Leaf galls on the tropical fossil leaf from Mahuadanr Valley: A) Fossil leaf of *Citrus* sp. showing orientation, distribution and features of galls, B) Modern comparable leaf showing similar details as fossil

leaves. The lesions are open and hollow and are surrounded by thick border giving ring effect. The fossil lesions have been compared with the similar infected modern leaves and appear to be similar with the most common gall of *Citrus aurantium*, caused by bacteria– *Xanthomonas citri*.


# Mahesh Prasad, S.K. Singh & S.K. Saini

Quaternary sediments of Allahband and Trangdi Bet areas (Great Rann of Kachchh) show co-occurrence of nannofossils from several ages (Jurassic-Quaternary). The assemblage is highly diverse and well-preserved. The nannofossil cocktail assemblage is dominated by Late Cretaceous reworked taxa, followed by Tertiary, few Quaternary and very few Jurassic taxa. No elements indicating K/Pg and LPTM boundary in Kachchh Basin was encountered. The periodic sea transgression by tides, flash floods, active tectonics along fault plains and neotectonics could be reasons for this unique mixed nannofossil assemblage in the area. It appears that the provenance of Pliensbachian age marine sediments lies



near Allahbund close to Indo-Pakistan border as reworked Pliensbachian (*Mitrolithus lenticularis*) nannotaxa is found in the assemblage.

The Late Cretaceous Infratrappean sedimentary sequences of peninsular India along Narmada-Son lineament exposed in Bagh area have been investigated for nannofossils. Samples from the Bariya Nala section have revealed two nannofossil productive levels. Sample NS-6 representing the top of the Nimar Sandstone is overlain by a highly bioturbated horizon and a mega ripple horizon, and the sample NS-7 represents the base of the overlying ammonite-yielding unit (Nodular Limestone). NS-6 has yielded 41 nannofossil species, and NS-7 has



Nephrolithus frequens- a cold water Late campanain-Maastrichtian nannotaxa from Chakrud section, Zeerabad, central India

yielded 32 species. The Nimar Sandstone-Nodular Limestone boundary in the Bariya Nala section is here considered to correspond to the Turonian/Coniacian boundary based on the nannofossil evidence. This inference is supported by the presence of hard ground in the section. In addition, samples from the Chakrud section near Zeerabad area have yielded a moderately diversified nannofossil assemblage. Occurrence of cosmopolitan markers– *Ceratolithoides self trailiae, Eiffellithus eximius, E. parallelus, Lithraphidites prequadratus, Marthasterites furcatus, Marthasterites simplex, Microrhabdulus undosus, Nephrolithus frequens, Petrarhabdus copulates* and *Uniplanarius sissinghi* clearly indicates late Early Campanian age.

#### Jyotsana Rai

Pollen-spores, diatoms and fresh water sponge spicules have been studied in 12 samples collected from Karewa Formation of Kashmir. Abundance of benthic diatom and pollen-spores have been recorded and the climatic fluctuations have been inferred during the first interglacial period of the Quaternary period.

# Anjum Farooqui, S.K. Shukla & Rajni Tewari

Chemical analysis followed by pollen and spore studies have been performed on yellow rain samples procured from three different localities of Lucknow district, Uttar Pradesh. A manuscript on the aspect has been finalized.

#### S.K. Bera & Swati Tripathi


An analysis of remanent magnetism and radiocarbon ages in the dry lacustrine/ sediment fills of the Schirmacher Oasis (East Antarctica) has been conducted to reconstruct past climatic condition. The data traces 6 phases of climatic fluctuation between 13 and 3 ka, (Phases 1, 3 & 5 represent cold periods while Phases 2, 4, and 6 represent warm periods). Holocene Optima (Phase 4) and Mid Holocene Hypsithermal (Phase 6) are distinguished by decreased values of concentrations dependent parameters. Besides, a multi proxy investigation has also been carried out in lacustrine sediment core of Larseman Hills to reconstruct past climatic condition. The core contains valuable information on Holocene climatic conditions from 8.3-1 ka BP. Three distinct climatic regimes, i.e. Phase I, II and III are established by mineral magnetic and textural studies.

### **Binita Phartiyal**

A three day field work has been conducted for collection of samples from an exposed river cut section developed over the Loni River near Gosai Ganj (UP). This work is conducted in relation to the further enhancement in the TL/OSL facility.

#### **Anupam Sharma**

A 1.2 m deep sediment profile from Tundabhuj Lake in Parvati Valley (Himachal Pradesh) has been studied for pollen, sediment texture, moisture, organic/inorganic carbon content and geochemical analyses. The result shows that between 15,260 and 13,280 cal yr BP a warm and moderately humid climate was prevailed. An increase in organic carbon and CIA (chemical index of alteration) values suggests moderate degree of chemical weathering. Around 13,280 to 7,340 cal yr BP, the substantial expansion of alpine-scrub vegetation is witnessed. The climate turned cold and dry around 7,340 to 5,030 cal yr BP as deduced by the abrupt reduction in the alpine-scrubs and meadow constituents. A gradual decrease in CIA and organic carbon values also support cold condition. Between 5,030 and 2,000 cal yr BP, the region experienced a warm and humid climate again as evidenced from moderate expansion of alpine-scrubs and conifers. An increasing CIA values, organic carbon and concentration of immobile elements reaffirm better climatic condition. From 2,000 cal yr BP onwards,

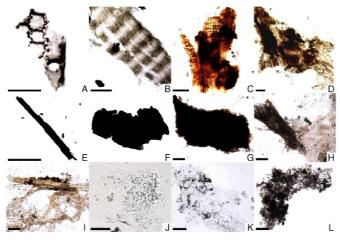


Pollen diagram from Tundabhuj Lake

deterioration in climate is demonstrated by the depletion in *Betula* and broad-leaved associates and increase in dry elements (*Juniperus & Ephedra*) Significant decrease in CIA, organic carbon and immobile elements substantiate deterioration in climate.

#### M.S. Chauhan, Anupam Sharma & Kamlesh Kumar

The dispersed organic matter content has been studied for the very first time from the Guryul ravine



Representative examples of dispersed organic matter from the Permian-Triassic transition (Zewan and Khunamuh Formations), Guryul Ravine Section: A) plant cuticle, B-C) structured woody tissue, D) plant cuticle showing partial degradation into gelified amorphous material, E-F) opaque (black) organic matter of terrestrial origin, G) partially oxidised brown organic matter, H) degraded brown organic tissue with amorphous light brown gelified matter, I) degraded brown organic tissue with fungal infestation, J) amorphous bacterial matter, K) transparent to translucent granular organic matter, L) mixed gelified and granular organic matter. [Scale bars: 20 µm]

section of Kashmir, providing important evidence of anoxia and volcanism. A manuscript based on the aspect has been finalized. The section had been a major contender for the Permian-Triassic boundary Global Stratotype Section before the GSSP Meishan section of China, as it represents a complete sequence of Palaeozoic-Mesozoic transition, witnessing the biggest mass extinction in the evolutionary history of the earth.

#### Vartika Singh

A ~150 years mean summer temperature variations have been developed from north Sikkim using ring-width chronology of *Larix griffithiana*. The reconstruction showed mean summer temperature is warming since 1930s. The period 1996-2005 is the warmest in the past ~150 years in Sikkim Himalaya.

#### R.R. Yadav & K.G. Misra

345 years previous years October to current years June (OJ) Satluj river flow reconstruction has been developed using *Cedrus deodara* ring-width chronologies from Satluj river basin. The reconstruction is consistent with the decreasing trend in winter precipitation in western Himalaya. The reconstructed river flow data showed high annual to decadal scale variations.

#### K.G. Misra

A subsurface sedimentary profile from Tibetan region has been palynologically analyzed (with Prof. Cheng Sen Li at the Institute of Botany, CAS, Beijing, China under CAS-TWAS Post Doctoral Fellowship) with



an objective to reconstruct the high resolution Late Holocene climate and monsoonal variations of the region. The study shows warm-wet climate of higher magnitude than present from ~1,600 to 760 yrs BP (~400-1,240 AD) with Alpine Meadow biome. From 760 yrs BP (~1,240 AD) biome changed to Alpine Steppe with cold-dry climate than present. The cold-dry phase peaked around 1,500 to 1,800 AD (Little Ice Age). Decadal warm phases are noticed around 1,375 and 1,640 AD.

# P.S. Ranhotra

A pilot field trip has been undertaken for documentation of rock art in Sonbhadra (UP). A multidisciplinary national workshop on rock art is also organized; supported by IGNCA, New Delhi. Another project for field trip is also prepared and submitted to IGNCA. In addition, dating work (on samples from Harappan archaeological site Khirsara, Kachchh; sediments from Lamahatta, Darjeeling; sediment cores from Pednapatnam coast, lower Krishna river deltaic plain; and associated charcoal with Cist burial from Lippa) was carried out in collaboration wih BSIP and outside (HNB Garhwal University) workers in different areas.

#### C.M. Nautiyal

Pond sediments from Perunkulam pond in southeastern Tamil Nadu have been collected by making 2 m trench. 10 samples for OSL dating and 20 samples for geochemistry, pollen and diatom analyses are collected. 5 samples have been dated using OSL from PRL. Geochemical analyses are being carried out with the collaboration with NGRI.

#### P. Morthekai

Samples that have been collected from the higher Himalaya in collaboration with PRL and Garhwal University are prepared for OSL dating and geochemical analysis. The OSL dating is done on the samples as well as the XRF of lake samples is also done. The documentation work is under progress.

### S.N. Ali

A fieldwork has been carried out as part of the IGCP-608 programme, in the Late Cretaceous sedimentary sequences of peninsular India (Madhya Pradesh & Gujarat States) and samples are collected for palaeontological studies. Study of the palaeontological component is in progress.

V.V. Kapur



Newly installed Automated TL/IRSL/Blue OSL System (Model Risø TL/OSL-DA-20C/D), useful for dating Quaternary sediments (glacial, fluvial, aeolian and lacustrine) and archaeological artefacts



# **Collaborative Work**

A project on the Early Carboniferous (Tournaisian) plants from Syringothyris Limestone at Margan Top area in Anantnag district (Kashmir) has recently been started. The stratigraphy, sedimentology and floristics of one of the best plant fossil localities in the Pir Panjal Range, near Margan Top have been documented for the first time in detail. In the preliminary studies, some of the finegrained deposits have yielded fossil floras dominated by *Sublepidodendron*. The other genera identified are– *Nothorhacopteris, Triphyllopteris, Flabellofolium, Noeggerathiopsis*, etc.

K.J. Singh & Anju Saxena [& G.M. Bhat & A.M. Dar (Jammu University) & Chris Cleal (National Museum of Wales, Cardiff, UK)]

A sediment profile from Nikahari Tal (lake), located north of Ropan Chhapra village in Deoria district (UP), Ganga Plain has been analysed for its pollen assemblage. Total 26 samples are analysed from this profile. The study is in under progress.

# Anju Saxena

[& D.S. Singh (Lucknow University, Lucknow)]

Investigations have been carried out on plant fossil impressions from Raniganj Formation of Raniganj Coalfield, Damodar Basin, under IGCP Project 'Amalgamation and breakup of Pangea: The type example of the supercontinental cycle'. Four *Glossopteris* species (*G. communis, G. indica, G. stenoneura* & *G. syaldiensis*) are identified. These leaves are common in the Lower Gondwana sediments of different basins of India. *G. syaldiensis* and *G. stenoneura* are endemic to India, whereas *G. communis* has been recorded from Early Permian of South Africa and Brazil, South America. *G. indica* is more commonly distributed and has been recorded from Early Permian of Antarctica, South Africa, Brazil and Argentina, South America, and Late Permian of South Africa.

Recovery of palynomorphs from the rock samples revealed the dominance of striate bisaccate forms, mainly *Striatopodocarpites* in association with *Faunipollenites*, *Rhizomaspora*, *Crescentipollenites* and sporadic occurrence of *Parasaccites*, *Plicatipollenites* and *Potonieisporites*. The palynoflora compares well with known Upper Permian palynofloras of different Indian Gondwana basins, like those recorded from Bijori Formation of Satpura Basin, Raniganj Formation of Damodar Basin, Pali Formation of South Rewa Gondwana Basin, and Kamthi Formation of Mahanadi and Godavari basins.

### Rajni Tewari [under IGCP Project- 597 (GSI, Kolkata)]

A field work has been carried out under the project 'Biostratigraphic and palaeoclimatic investigations of the Mesozoic sequences of Jaisalmer Basin, Rajasthan' to search and collect plant megafossils and sedimentary samples. Wood fossils are collected from Tamirarai temple, while for the first time plant fossils are collected from Bhadesar and Kuldhar areas. Their identification and



photo-documentation is being carried out. Preliminary data from Lathi Formation showed very rare presence of calcareous nannofossils.

> Jyotsana Rai, Neeru Prakash & Neelam [under MoU with GSI (Western Region)]

Palynology of Permo-Triassic boundary in Australasia and elsewhere— compilation and finalization of palynological and dispersed organic matter studies carried out on Permian-Triassic sequence in WYB-12 samples from Wybung area of eastern Australia is in progress.

> Neerja Jha [& Micheal Brookfield (Univ. of Massachusetts, Boston, USA)]

The dark bodies recovered inside the Late Permian pollen grains have been documented. One paper entitled 'Unusual spheroidal inclusions in Late Permian gymnosperm pollen grains from southern India revisited:



evidence of a fungal nature' has been finalized.

Neha Aggarwal & Neerja Jha [& Michael Krings (Richard-Wagner-Straße, Munich, Germany) & T.N. Taylor (University of Kansas, USA)]

Fossil leaves of *Lagerstroemia* (Lythraceae) have been described from the Siwalik deposits (Middle Miocene) of Kathgodam, Uttarakhand. The fossil records of the Lythraceae indicate its worldwide distribution in the Cenozoic. The family had its widest distribution during the Miocene, but became less widespread during the Pliocene, followed by range expansion during the Quaternary. The present leaf fossil, along with the previous fossil records of *Lagerstroemia*, indicates that the genus followed the same pattern of expansion and retraction as the entire family Lythraceae; suggesting that both the genus and the family adapted in similar ways. The fossil plant assemblage from the Lower Siwalik deposits indicates warm and humid climate with plenty of rainfall in the region during the depositional period.

# R.C. Mehrotra & Anumeha Shukla [& Rajan Gaur (Panjab University, Chandigarh)]

The work has been initiated under the National Science Foundation of USA on 'Earth life transitions programme: Stratigraphic refinement, systematic and biogeographic relationships of the Late Cretaceous-Paleocene Deccan biota of India' to examine the anatomical study of woods from Deccan beds. The collaborators have visited BSIP in December 2014 and studied the type slides to sort out the anatomical characteristics of the woods. The specimens housed in the museum are important for understanding of the systematic and biogeographic affinities of vegetation that populated India during the Maastrichtian-Danian, well before direct contact with Europe and Asia. Type slides of petrified woods of the Deccan Intertrappean localities are re-photographed and descriptive data to be made for online website (insidewood.lib.ncsu.edu.)

The type materials of fruits and seeds of the Deccan cherts, palms and other monocot specimens have been examined. Enigmatic circular or spherical vessels composed of few elements connected in a sphere or ring-like structure are observed in the type specimen of *Amooroxylon deccanensis* Bande & Prakash. In the recent flora, circular vessels have been found mainly in association with branching nodes, axillary buds, wound callus, pathogens, and they have been artificially induced by auxin. The presence of circular vessels in this fossil trunk showing no signs of branching or trauma makes


this record unusual. A manuscript on the aspect has been finalized.

Rashmi Srivastava [& E. Wheeler, Steve Manchester & Selena Smith (USA) & Pieter Baas (Netherlands)]

Few leaves collected from the Nagri Formation of Siwalik group have been observed. Amongst them, one is identified as *Terminalia* (Combretaceae).

# Rashmi Srivastava [& R.S. Chandel & S. Singh (GSI, Lucknow)]

A diverse assemblage of plant macrofossils (leaf/ fruit impressions, seeds, fruits & wood fragments) and the associated representative palynofloral elements (mangrove rooting structures, spore & pollen grains) have been documented from Early Eocene beds of the Cambay Shale Formation exposed in Vastan lignite mine in Surat district (Gujarat). The leaves are represented by Calophyllum eocenicum sp. nov., Gardenia vastanica sp. nov., Anthocephalus vastanicus sp. nov., Melanorrhoea eocenica sp. nov., along with some known fossil leaves. A single fossil fruit has been attributed to Lagerstroemia cf. L. patelii. The woods are represented by Pterospermoxylon suratensis sp. nov., P. kutchensis, Ebenoxylon cambayense sp. nov., and Schleicheroxylon bharuchense. The palynological assemblage (pollen grains & spores) includes three new species-Notothyrites undulatus sp. nov., Callimothallus semicircularis sp. nov., and Carallioipollenites integerrrimoides sp. nov. along with other associated



Fossil leaf and fruit of a moist deciduous taxa, *Lagerstroemia flosreginae* Retzius from early Eocene of Cambay Shale Formation: a) Fossil leaf showing shape, size and venation pattern, b) Modern leaf showing similarity with the fossil leaves, c) Fossil fruit, d) Modern fruit showing similar shape, size and other morphological features. (scale bars equal 10 mm)



forms. Habitat and distribution of modern taxa comparable with the fossil assemblage from Vastan suggest a terrestrial lowland environment. The macrofossil taxa are indicative of mesophytic, mixed forest growing under tropical to subtropical climate with sufficient humidity. The occurrence of dipterocarp elements suggests the presence of a tropical rain forest in the vicinity of area.

### Mahesh Prasad, Hukam Singh & S.K. Singh [& Kishor Kumar (WIHG, Dehradun)]

A field work has been conducted in lignite-bearing areas of the Cambay Basin to collect the samples (lignite, carbonaceous shale, grey shale, green shale, clay, mud stone, etc.) for palynological studies. The leaf, wood, fruit and seed samples are also collected along with a large amount of amber samples from the Vastan, Tarkeshwar and Valia mines in Surat district of Gujarat.

# Hukam Singh

# [& David Grimaldi & Colleagues (from USA & Germany)]

The Early Palaeogene period witnessed distribution of tropical plants in the higher mid-latitudinal regions, providing evidence of the geographical extension of moist, very warm climates, particularly during periods of extreme global warmth such as the Palaeocene/Eocene Thermal Maximum (PETM). In this light, it is planned to compare tropical pollen records of India with the warm Eocene fossil pollen records of Central Europe to assess the extent of tropical character in high latitudinal regions as a result of early Palaeogene global warming. In this regard, field work has been carried out at three localities of Germany-Eckfeld Maar Lake deposits-Middle Eocene, Neuwied Basin; Late Eocene fluviatile succession; and Antweiler-Eocene (brown coal deposit). Studies on fossil pollen from the Eckfeld Maar Lake deposits show distinct 'tropical characters'. Pollen belonging to tropical families, like Anacardiaceae, Sapotaceae, Bombacaceae, Meliaceae, etc. are well-represented. A further study is under progress.

A coexistence approach has been applied on the Nearest Living Relatives (NLRs) of 60 fossil pollen species recorded at different stratigraphic levels in Paleocene-Eocene succession from Jathang, East Khasi Hills (Meghalaya). Seven quantitative climatic parameters are determined for the fossil palynomorphs. The coexistence intervals of each climatic parameter of NLRs corresponding to the specific fossil taxon are plotted against the stratigraphic column. The study shows warm and wet climate with fluctuating rainfall, 731-3151 mm, 24-26° C temperatures, and 5-6 dry month seasonality during the pre-PETM. Excessive warm and wet climate of 26-27°C mean annual temperature and 1215-3151 mm mean annual rainfall condition with 2-3 months of dry period have been reconstructed for the PETM and post-PETM events.

#### Vandana Prasad

# [& Torsten Utescher (Bonn University, Germany)]

A multi-proxy study involving palynology, phytoliths, sedimentology, clay mineralogy, carbon isotopes and magnetic mineralogy has been carried out on Wadhwana Lake sediments from sub-humid zone of mainland Gujarat to determine the mid-Holocene climatic fluctuations, and its possible impact on the Harappan culture. The 1.03 m sediment profile shows five palaeoclimatic phases. The study reveals high lake stand during Phase I (~7,500-5,560 cal yr BP) under a considerable cool and moist climatic conditions. Low lake level and dry climate have been documented during Phase II (5,560-~4,255 cal yr BP). Phase III shows a gradual strengthening of SW monsoon after ~3,500 cal yr BP. Phase IV shows a short pulse of dry climatic conditions (~3,238 to ~2,709 cal yr BP) followed by somewhat similar to present day climate for Phase V. The study concludes that onset of dry climate after 5,500 cal yr BP is a regionally spread synchronous event that has been documented in several lake records of western India. It is surmised that the urbanization in Harappan civilization in NW India was coincident with the initial phase of declining rainfall of mid-Holocene. The emergence of cultural complexity of Harappan civilization should be seen as an initial adaptation to earliest phase of environmental deterioration and its subsequent decline is probably linked with the changing seasonality pattern and excessive dry climate of later phase (~4,200-4,255 cal yr BP) of mid-Holocene.

# Vandana Prasad, Anjum Farooqui, Anupam Sharma, Binita Phartiyal & Abha Singh [& Supriya Chakraborty (IITM, Pune), Subhash Bhandari (Kutch University, Bhuj) & Rachna Raj (MS University, Vadodara)]

A multi-proxy study on the sediments from lower Narmada valley, western India records large flooding events and high sediment influx linked to southwest monsoon variations during Late Holocene. On the basis of proxy data and chronology of preserved sediments, three major environmental perturbations at 1,809, 1,487, and 1,187 cal BP have been identified that corroborate well with the regional fluctuations in southwest monsoon variability. A phase of dominant marine influence (between 2,185 & 1,809 cal BP) is inferred based on the presence of marine palynomorphs, mangrove pollen, and amorphous organic matter (AOM), and is coincident with the phase of weak monsoon in the region. A transition from marine



marsh environment to a phase of high fluvial influx is occurred around 1,809 cal BP. The fluvial influence is inferred based on the replacement of AOM with structured OM, presence of fresh water algae, decrease in the d13C values and dominance of kaolinite clay. The fluvial regime stabilized between 1,487 and 1,187 cal BP as recorded in the overbank sediments, palynomorphs, and geochemical indices, and sedimentation occurred under a highly oxidizing and high energy condition with long distance transport of sediments. The later incision of the sediment sequence, which post-dates 1,187 cal BP, can be attributed to enhanced precipitation. The response of the lower Narmada Valley to short term southwest monsoon fluctuations is manifest in the shifting deposition environments and a major role of terrestrial sediment influx variability is surmised, leading to relative sea level variations in this part of the Indian subcontinent. A temporal and process-based interplay between flooding periods and sediment discharge in river systems and tidal conditions is suggested for the tropical estuarine environments.

# Vandana Prasad & Anupam Sharma

[& Alpa Sridhar, D. Balaji, D.M. Maurya, L.S. Chamyal (MS University, Vadodara), Amzad Laskar (PRL, Ahmedabad) & Jayant Tripathi (JNU, New Delhi)]

For the compilation of an edited volume of book on different aspects of Palaeobotany and its allied disciplines, the invitation letters have been sent to the contributors (in abroad) for sending the manuscripts of the research articles on their topic of choice and expertise. In response, letters of consent have been received from some of the contributors. The book will include articles/research papers contributed by authors from India and abroad.

#### A.K. Ghosh [& D.K. Chauhan (Univ. of Allahabad)]

Work on the study of sediment cores (Site 1404 and 1405) of Oligocene-Miocene transition for Post Cruise Research of IODP Expedition 342 is being finalized. Microscopic study and photomicrography have been done. Finalization of manuscript is in progress.

A.K. Ghosh & Arindam Chakraborty [& Shipboard as well as shore based Scientists (of IODP Expedition 342)]

Diatoms from the Vasishthi River Estuary, Maharashtra have been studied in numerical abundance with different physico-chemical and heavy metal assessment. In the estuary, heavy metals (Cr, Mn, Co, Ni, Cu & Zn) in the upper reaches and suspect anthropogenic sources are identified. The study indicated differential diatoms assemblage in the estuarine complex as far as 20 km inland. The assemblage distribution indicates that different watershed characteristics, runoff conditions, effluents supply and anthropogenic activities have led to varying proportions of diatom assemblage (at generic & species level). The study shows profuse abundance of freshwater and marine forms with occurrences of silicoflagellates and radiolarians; supporting strong marine influence in the estuary. The presence of toxic diatoms namely Synedra ulna, Gomphonema parvulum also supports to estuarine health conditions alongwith bio-accumulating oyster species indicating influence of heavy metal toxicity in the estuary. The present study offers significant clues to the dynamics of the complex anthropogenic activities in the Vasishthi River estuary, which have detrimental effects on biodiversity of the estuarine and mangrove ecosystems.

### **Biswajeet Thakur** [& Rajani Panchang (ARI, Pune)]

The study of diatoms is being carried from the Lake Loktak samples to evaluate the influence of Indian monsoon variability in northeast India. The samples have been processed for diatoms and initial study is carried to characterize the siliceous microfossils. It is found that the assemblage is dominated by *Eunotia* species (*E. camelus*, *E. flexuosa*, *E. pectinalis*, etc.), followed by *Synedra ulna*, *Nitzschia* sp., *Gomphonema parvulum*, *G. accuminatum* and occasional occurrences of *Achnanthidium minutissima*, *Pinnularia gibba*, *Hantzschia amphioxys*, *Craticula cuspidate*, *Caloneis bacillum*. The study is under progress.

# Biswajeet Thakur, C.M. Nautiyal, Swati Tripathi, S.K. Basumatary & Ruby Ghosh

# [& Supriyo Das (Presidency College, Kolkata)]

Organic geochemical data have been generated for characterization of the lignite-bearing Eocene sequences from Rajasthan (Matasukh mine, Nagaur district; and Gurha mine, Bikaner district) and Gujarat (Khadsaliya mine, Bhavnagar district) States. The sequences have been analyzed to assess its hydrocarbon-generating potential and to reconstruct the palaeovegetation and palaeoenvironment. Based on rock-eval data, supported with maceral composition and rank data, the kerogen is classified as mixed type II/type III with potential to generate both oil and gas on maturation. The normal alkanes, obtained through GCMS, display a bimodal distribution, suggesting two different organic matter inputs (microbes & higher plants) for Rajasthan lignites.

> Alpana Singh, B.D. Singh & R.P. Mathews [& Suryendu Dutta (IIT Bombay, Mumbai)]



Hydrocarbon generation potential, methane sorption capacity, maturity and petrographic composition of coals and shaly coals from Ib-River Coalfield have been determined. Rock eval pyrolysis and total organic carbon analyses indicate that all the samples have excellent TOC content and hydrocarbon generation potential. The thermogenic gas generation is occurring to some degree in almost all sample intervals. It is found that the organic matter abundance is the significant factor in gas sorption capacity of studied samples.

# B.D. Singh [& A.K. Varma & Associates (ISM, Dhanbad)]

A palynological study has been carried out in a 1.5 m deep core from Vellayani Lake, Western Ghats. The manuscript has been finalized and revised.

### Anjum Farooqui [& Hema Achyuthan (Chennai)]

A 200 cm peat bog profile from Koti-Knasar village, Himachal Pradesh comprising 41 soil samples have been palynologically studied. Palyno-chronological records have demonstrated five distinct phases (K-1 to K-V) of vegetation succession and contemporary climate for the last 16,000 yrs.

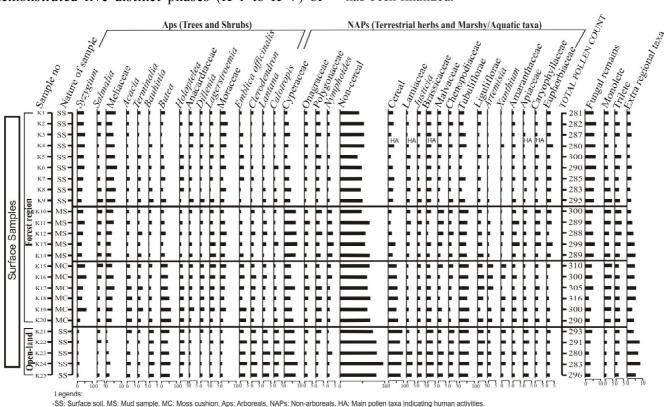
# Swati Tripathi & S.K. Bera [& B.S. Kotlia (Kumaun University, Nainital)]

Palynological assessment has been performed on a 40 m deep sedimentary sequence cored from Paravur palaeodelta in central Kerala (SW coast of India). The record shows that *Rhizophora* is the dominant core mangrove taxa. In the sediments from 4 to 7 m, *Sonneratia* is also encountered. The *Rhizophora-Sonneratia* transition from early-middle Holocene to late Holocene is considered to be the most distinctive feature of mangrove response.

# Swati Tripathi & S.K. Bera

[& A.C. Narayana (University of Hyderabad)]

The dataset of 25 surface pollen samples has been established from the Kukrail conserve forest, Lucknow (part of central Ganga Plain) to display the modern pollen and vegetation relationship. A manuscript on the aspect has been finalized.



-SS. Surface soil, MS. Mud sample, MC. Moss cushion, Aps. Arboreals, NAPS. Non-arboreals, HA. Main pollen taxa indicating -Fungal remains, monolete, trilete fern spores and extra regional taxa are excluded from total pollen count.

Pollen spectra from surface samples of Kukrail RF., Lucknow (APs/NAPs values in forested SS, MS, MC and open-land SS are 39/61, 35/65, 42/ 58 and 28/72, respectively)

Swati Tripathi, S. K. Basumatary & S. K. Bera [& Ajay Arya (Lucknow University, Lucknow)]



The pollen analysed data from Shuanghaizi Lake, southwestern China have been finalized. Around 11,200 to 11,000 yr BP, mixed chirpine-oak forests occurred in the region under a cool and wet climate. Between 11,000 and 9,295 yr BP, the conifer-broad-leaved forests continued, with the expansion of broad-leaved elements; deciphering warm and humid climate. Around 9,295 to 6,300 yr BP, the conifer broad-leaved forests were replaced by mixed broad-leaved-oak-conifer forests due to the prevalence of a warm and more-humid climate. Around 6,300 to 4,200 yr BP, the vegetation changed to mixed conifer forests with scanty broad-leaved elements, indicating a cool and moderately humid climate. From 4,200 to 1,575 yr BP, conifer-oak-broad-leaved forests were succeeded by mixed oak-broad-leaved-conifer forests as a result of a warm and wet climate. Since 1,575 vr BP dominance of conifer forests with sporadic broadleaved taxa denotes a cool and dry climate.

# Anjali Trivedi

[& Chen Sen Li (Institute of Botany, Beijing, China)]

Pollen analysis of 26 surface samples has been carried out from Dunagiri and Bagini Glacier, Garhwal Himalaya. The pollen assemblage reveals dominance of arboreals and reduced numbers of non-arboreals. Conifers as *Pinus*, *Cedrus*, *Abies* and *Picea* are recovered in good numbers. *Quercus*, *Betula*, *Alnus*, etc. are the prominent broad-leaved elements. Poaceae, Cheno/Am, Caryophyllaceae, Asteraceae, Rosaceae, etc. are also frequent.

### Anjali Trivedi [& Ajay Mishra (Lucknow Univ., Lucknow)]

The pollen study from Saurashtra coast, Gujarat revealed that the coast experienced relatively wet climatic conditions with simultaneous occurrence of marginally high sea-level between 4,710 and 2,825 cal yr BP. Subsequently, a gradual onset of aridity and lowering of the sea-level is observed between 2,825 and 1,835 cal yr BP, and further a slight decrease in aridity is observed after 1,835 cal yr BP. The present day coastal configuration was probably achieved after around 1,500 cal yr BP. In addition, palynological investigation of a 3.3 m deep sediment profile collected from Lake near Central Himalaya is under progress.

# Shilpa Pandey [& Navin Juyal (PRL, Ahmedabad)]

Palynological investigation of a 17.5 m thick sediment profile collected from Kolleru Lake, located between the Godavari and Krishna basins of Andhra Pradesh has been carried out to understand the evolution of Kolleru Lake during Holocene. Finalization of data is under progress.

#### Shilpa Pandey

#### [& K. Nageswara Rao (Andhra University, Visakhapatnam)]

Seven fossil leaves with cuticle described here have been collected from the lower, middle and upper strata of Siwalik (Middle Miocene-Lower Pleistocene) sediments of Arunachal Pradesh. A detailed comparison of the cuticular analysis of the fossils and their living relatives indicate that these fossil species belong to Dysoxylum raptiensis, Macaranga cf. denticulata, Calophyllum suraikholensis, Combretum prechinense sp. nov., Actinodaphne palaeoangustifolia, Shorea siwalika and Dipterocarpus koilabasensis. This is the first time Cenozoic fossil leaves of the above genera are described using the micromorphology of their epidermis. The present day distribution of the modern equivalent taxa of the fossils, structural features and the micro-morphological features of the fossil leaves together with epiphyllous fungal remains collectively indicate the prevalence of a warm humid tropical climate in this area during Siwalik sedimentation. The cuticular micro-morphological features help to confirm the identification of their leaf compressions to the species level and are clearly indicative of mesophytic ecological conditions that reflect a tropical climate with high precipitation.

#### **Ruby Ghosh**

[& Subir Bera (Univ. of Calcutta, Kolkata)]

Revision and additional analyses have been carried out for the manuscript entitled 'Spring temperatures in the far-western Nepal Himalaya since A.D. 1640 reconstructed from *Picea smithiana* tree-ring widths'.

#### S.K. Shah

[& D.R. Bhuju (TU-CDES, Nepal), N.P. Gaire (NAST, Nepal) & U. Thapa (Golden Gate International College, Nepal and Univ. of Minnesota, USA]

A chronology of 357 years i.e., AD 1657-2013 has been prepared based on 89 tree-ring core samples of *Tsuga dumosa* from Api Nampa Conservation Area, western Nepal Himalaya. We observed significant negative correlation with March-May temperature and positive correlation with March-May precipitation. Based on these observations, reconstructions of temperature and precipitation since AD 1702 are made.

S.K. Shah [& D.R. Bhuju, S. Bhandari (TU-CDES, Nepal), N.P. Gaire (NAST, Nepal) & U. Thapa (University of Minnesota, USA]



The Study of anthropogenic carbon particles and other organic contents has been initiated and is being carried out. A manuscript based on this study is under preparation.

#### Vartika Singh [& Neelu Singh (NCAOR, Goa]

Palaeoatmospheric  $CO_2$  reconstruction during Pliocene-Pleistocene Transition has been worked out using stomata of *Typha orientalis* as a proxy. Study shows that the maxima of atmospheric  $CO_2$  (~534 ppmv) at ca. 2.65 Ma. This  $CO_2$  spike indicates a transient warm interglacial phase within the intensification of northern hemisphere glaciation during PPT, also recorded from the same Shanxi province of China and northeast Russian Arctic based on other proxies.

> P.S. Ranhotra [& Yu-Fei Wang & team (Institute of Botany, Beijing, China)]

A sediment profile is collected from Panduk region

of Mid Ajay River valley about 2.5 km away from present day river channel. About 68 sediment samples have been collected of 16.14 m deep profile. These samples are macerated and processed for palynological studies. Further examination of these samples is being carried out for pollen and spore occurrences throughout the profile.

> Nivedita Mehrotra [& Sujay Bandhopadhyay (University of Burdwan, Burdwan)]

Surface soil samples and moss cushions collected from Khaptad National Park, western Nepal have been processed for pollen analysis. Eleven soil samples and 11 moss cushions are macerated and prepared for palynological studies to understand the modern climate and modern vegetation relationship in western Nepal Himalaya.

Nivedita Mehrotra & S.K. Shah [& D.R. Bhuju (TU-CDES, Nepal), N.P. Gaire (NAST, Nepal) & U. Thapa (University of Minnesota, USA]



Memorandum of Understanding between BSIP and GSI (Western Region, Jaipur) for generating palaeobiological data from Jaisalmer sedimentary basin ranging in age from Jurassic to Cretaceous





# **Sponsored Projects**

1. Project— Biofacies analysis of Palaeogene and Neogene carbonate sediments in India with special reference to calcareous algae (CSIR JRF (NET) Fellowship, CSIR Grant No. 09/528 (0016)/2009-EMR-I).

# Investigators: Suman Sarkar & A.K. Ghosh

Detailed microfacies analyses of Meghalaya (NE India) and Andaman-Nicobar carbonate sediments pertaining to the Palaeogene and Neogene, respectively have been carried out with special emphasis on calcareous algae and benthic foraminifera. Thin sections of carbonate sediments are extensively studied to make comparative accounts of the Palaeogene and Neogene fossil assemblages. Facies gradients and algal-foraminiferal abundance are evaluated to understand the palaeoecological parameters governing the depositional environments. Conceptual palaeoenvironmental models are prepared to envisage the bathymetric zonations of the coralline algae and benthic foraminifera. Overall shallow bathymetry was inferred for the Palaeogene sediments ranging from 10 to 40 m. The Neogene assemblages, however pointed towards deeper bathymetry (~60 m). Studies on relative abundance of various assemblages led to critical information regarding the nutrient levels, i.e. meso-oligotrophic regime in case of Palaeogene sediments, whereas greater shifts towards eutrophy but largely a mesotrophic regime has been envisaged in case of the Neogene. Larger benthic

foraminifera of the Palaeogene sediments of Meghalaya are compared to their West Tethyan counterparts in pertinence to case studies involving the onset of Larger Foraminiferal Turnover (LFT) in the East Tethys. The entire work has been compiled in the form of a Ph.D. thesis and submitted to Andhra University, Visakhapatnam, and has been awarded to Suman Sarkar.

2. **Project— Hydrological changes in western Himalayan region during the last millennium** (sponsored by DST, New Delhi; No. SR/S4/ES-468/ 2009)

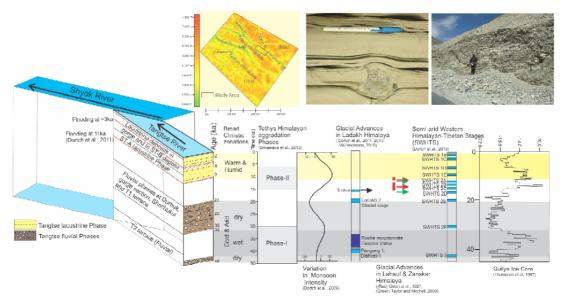
# Investigators: R.R. Yadav, B. Sekar & A.K. Yadava

The project completion report has been finalized, based on the study of tree ring chronologies from various sites in Kinnaur region, Himachal Pradesh.

3. Project— Tectono-climatic variations during Late Quaternary in the Tangtse Valley, Ladakh, NW India (sponsored by DST, New Delhi; No. SR/ FTP/ES-123/2009)

Investigators: Binita Phartiyal & Randheer Singh (till 28.03.2015)

The Tangtse Valley in Trans-Himalaya records changing depositional regimes since 48 ka. Varied sedimentary architecture with fluvial episodes, lacustrine pulses, flood events, colluvial and aeolian records and the



Schematic block model of the sedimentation versus chronology of the Tangtse Valley, and its comparison with published records along with photographs of the lacustrine and fluvial facies



U-shaped valley itself is a result of past glacial activity. The valley is located east of Pangong Tso/Bangong Co, one of the biggest lakes in Tibet and has served as spillway, flooding the entire Tangtse Valley, resulting in impoundment of lower reaches and forming lakes. Today Pangong Tso consists of five basins separated by shallow sills and is fed by snow melt, a result of westerly precipitation. During high stands the lake drains into River Shyok, through Tangtse River Valley. Several sediment sections dated with <sup>14</sup>C and OSL methods show evidences of a sixth basin of Pangong Tso towards west, occupying the present day Tangtse Valley between 9 and 5 ka coinciding with periods of high lake levels in Tibet, China and intensified monsoon periods over the Indian subcontinent. This lacustrine environment is intermittently replaced by a fluvial regime around 48 ka and 30-21 ka with comparatively arid conditions and dry phases, and flooding is recorded at ~3 ka. The above views have been documented and finalized. In addition, the palaeoclimatic data is also being analyzed of the Shachukul section of the Tangtse valley. The chronology samples have sent to Gliwice, Poland. Meanwhile TOC and mineral magnetic, grain size, sub-fossil data, has been worked upon.

4. Project— Integrated nannofossil-ammonite biostratigraphy of Wagad Island, Kachchh Basin: Palaeoenvironmental and palaeobiogeographic implications (sponsored by DST, New Delhi; No. SR/S4/ES-521/2010(G))

Investigators: Jyotsana Rai, Rahul Garg & Surabhi Garg (till 12.09.2014) [& D.K. Pandey, Jaipur]

The project has been completed and compilation of the report is under progress. Two manuscripts, one on the integrated nannofossil-dinocyst-ammonoid biostratigraphy from the Wagad Uplift, and another on gymnosperm fossil woods from Gangta Bet (eastern Kachchh) have been finalized. In addition, a field work has been undertaken around Kachchh Mainland, and covered Trambau River section in Wagad (Oxfordian-Kimmeridgian), Gangta Bet, Cheriya Bet, and Kakindia Bet (Patcham, Chari & Katrol formations).

5. Project—Biosphere across Vendian-Cambrian and Permian-Triassic periods and their response to global Late Proterozoic and Late Palaeozoic glaciations (DST-RFBR project Research-INT/RFBR/P-102/1 dated 29/08/2011)

Investigators: Mukund Sharma, K.J. Singh & Rajni Tewari

The results of studies on the diversity in the biosphere across Vendian-Cambrian and Permian-Triassic Periods are being compiled for submission to the DST.

6. **Project**— Analysis of climatic changes during the Quaternary from glacial sites in India based on multi-proxy data (sponsored by DST, New Delhi; No. DST/CCP/PR/07/2011(G), dated 16.11.2011).

# Investigators: Sunil Bajpai, Ratan Kar, Amalava Bhattacharyya & Ruchika Bajpai

Palynological studies of a 90 cm trench from the outwash plain of Hamtah Glacier have been finalized to reconstruct the vegetational scenario in the study area and depict the concurrent climatic fluctuations since Middle Holocene till recent. Throughout the sequence an overall dominance of arboreal pollen is observed over the non-arboreal pollen. For a better understanding of pollenvegetation relationship as well as vegetational succession with the climate, six pollen zones have been recognized in this pollen sequence from bottom to top. These palynozones are demarcated on the basis of AP/NAP ratio, with respective increase or decrease in the percentage of arboreal/non-arboreal pollen.

Further studies are being done on a 130 cm trench dug on the outwash plain of the nearby Chhatru Glacier. On the basis of palynological analysis, six pollen zones have been demarcated in this sequence from bottom to top. Though there is an overall dominance of arboreal pollen in all the samples, a changing frequency of AP/ NAP ratio is observed in the respective palynozones. Moreover, there are some further striking minor phases in between the pollen zones which are showing a sudden increase and decrease in the AP/NAP trend. Additionally, geochemical and mineral magnetic data have been generated from two profiles, one each from the Hamtah (Lahaul-Spiti) and Chorabari (Kedarnath) glaciers.

7. Project— Linking vadose zone microbial ecology and geochemistry in sediments core from alluvial Mahi River, western India (Sponsored by DST, New Delhi, No. SR/S4/ES-565/ 2011)

# Investigators: Anupam Sharma (Co-PI) & Shazi Farooqui

The project is basically meant for investigating the geochemical and microbial interaction in transformation of sediments into soil profile, because it has significant implications in terms of carbon sequestration, nutrient



mobility, maintenance of earth surface temperature and so on. Since microbial life is very sensitive to environmental conditions, it was noticed in earlier studies that exposed section samples do not represent the actual community prevailing in the subsurface (vadose zone), hence it has been decided to drill and collect sediment cores and preserve them under sub-zero degree Celsius temperature conditions. In order to collect diverse samples representing the ambient conditions, sites affected by anthropogenic activities and one at the margin of landsea junction is selected after the reconnaissance survey carried out in the region. Ones the sites are selected, drilling has been done at the respective sites and sediment cores are retrieved. Subsequently, prior to sub-sampling of the sediment cores, physical characteristics were noted down. The cores are divided into two parts and one will be used for microbial study and the other one will be utilized for geochemical studies at MS University of Baroda and BSIP, respectively.

8. **Project— Extending the dating range of luminescence dating technique using feldspars** (Sponsored by DST, New Delhi, No. SR/FTP/ES-56/2011)

## Investigator: P. Morthekai

The samples were collected from Dhansi Formation, Narmada Valley near Hoshangabad, MP to validate the luminescence signals which can be used to date older materials. These samples have been processed in PRL and measured for palaeodose there itself. Promising luminescence signals are studied to date samples beyond 0.78 Ma old. A research article on the aspect has been finalized. Measurements are underway to answer the reviewer's comment.

9. Project— Analysis of Holocene climate change in northeast India based on pollen data (CSIR SRF {DIRECT} Fellowship: Grant-09/528/(0017)/ 2012/EMR-I)

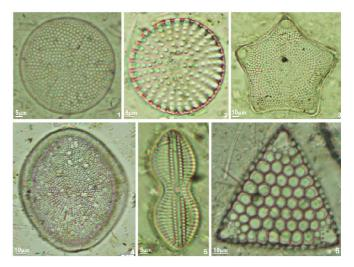
## Investigators: Nivedita Mehrotra & A. Bhattacharyya

An 89 cm deep sediment profile from PT Tso Lake in Tawang, Arunachal Pradesh has been studied and fossil palynomorphs are identified and counted in 30 samples. Further analysis and comparison with environmental geomagnetic and carbon isotope data shall be carried out. Palynological studies are also carried out on 8 surface sediment samples collected from Tawang district. Compilation of Ph.D. thesis is carried out and is in the final phase of completion. In addition, surface sediment samples and moss cushion samples from a transect in Sikkim between Lachen and Zemu glacier have been studied for palynological analysis. The palynological data is compared with modern climate data and further statistical analysis is carried out. Analysis of palynological data of a 127 cm long profile from Yabuk, near Zemu Glacier in Sikkim is also completed. A manuscript is under preparation based on palynological analysis of the modern and fossil sediment data and environmental geomagnetic data of the profile sediments.

 Project— Diversity and palaeoecology of the benthic and planktic biotic assemblages from the Neogene sequence of Andaman and Nicobar Islands (DST Inspire Fellowship: Grant-IF120842/ 2013-14)

# Investigators: Arindam Chakraborty & A.K. Ghosh

A field work has been undertaken in South Andaman and Little Andaman Islands for collection of samples from measured outcrops. From the Cave Point Section of Neil Island, 85 species of diatoms have been identified. Five biozones have been identified with the help of CONISS cluster analysis according to the dominance of diatom assemblages. To ascertain high resolution biozones, SHEBI analysis is carried out, that envisages 7 diatom assemblage zones. The studied outcrop is characterized by the presence of Late Miocene marker radiolarian– *Didyomocyrtis penultima*. Principal component analysis (PCA) is carried out using SPSS 16.0 for factor analysis. The benthic and planktonic ratio as well as C:P (Centric *vs*. Pennate) ratio of the diatoms show evidence of sea level fluctuations during that period.



Late Miocene diatoms from Neil Island: 1) *Azpeitia nodulifera*, 2) *Stictodiscus nankoorensis*, 3) *Trigonium arcticum*, 4) *Actinocyclus ellipticus* var. *javanica*, 5) *Diploneis crabro*, 6) *Triceratium favus* 



The overall analysis indicates a strong monsoonal system, however there are evidences of intermittent weaker monsoonal activity. The upwelling taxon-Thalassionema nitzschioides confirms the strong monsoonal activity during Late Miocene in the study area. Sediment grain size analysis has been performed using a CILAS Laser Particle Size Analyzer 1190. Grain-size statistics are calculated with the software GRADISTAT version 8.0. Minor variations have been observed on the sediment grain size analysis. Throughout the outcrop silt is dominated with 40.30-91.10% in comparison to sand and clay. The sand content does not exceed 57.2%. The fine sand being the coarsest grain-size fraction occurs in the sediments. The mean grain size values range between 4.11 and 7.37µm and thus, are classified as very coarse silt to fine silt. Besides, from the same outcrop a Pacific radiolaria (Acrobotrys disolenia) has been recorded for the first time from the Northern Indian Ocean (Late Miocene of Andaman and Nicobar Islands).

11. **Project— High resolution palaeoclimatic studies from Bay of Bengal** (sponsored by MoES, New Delhi; No. MOES/SIBER/NIO(RN)/11)

# Investigators: Jyotsana Rai, Vandana Prasad & Premraj Uddandam

Palynological study of the organic-walled dinoflagellate cysts have been undertaken to fill the knowledge gap of cysts diversity and spatial distribution from the Bay of Bengal. In addition to the previous study from the northern Bay of Bengal, 60 surface samples are collected in 8 transects perpendicular to the coast covering a depth of 25 to 2,500 m (latitude 14°32.833- 19° 45.150 & longitude 80°56.389-86°37.169) from the western Bay of Bengal during the cruise Sagar Kanya 308. Though the cyst assemblage consist of autotrophic gonyalaucoides in high diversity, but heterotrohic protoperidinioid group are also observed. Cyst abundances are observed higher in comparison to the northern Bay of Bengal site. Morphological variability in the protoperidinioid cyst is observed for the first time from Bay of Bengal. Evaluation of environmental significance on the spatial distribution of individual species and sensitivity of specific cyst proxies has been used to infer palaeoclimatic, palaeoecological and palaeomonsoonal changes. Samples processing has been carried out for calcareous nannofossils and detailed study is under progress.

12. Project—Late Quaternary climate and glacial study from Dokriani and adjoining area, upper Bhagirathi Valley, Western Himalaya (sponsored by DST, New Delhi; No. SB/DGH/44/2012).

Investigators: P.S. Ranhotra, A. Bhattacharyya, Mayank Shekhar, Jooly Jaiswal (till 30.04.2014) & Ipshita Roy

A field work has been carried at Dokriani Glacier valley and Nachiketa Tal area, Uttarkashi (Uttarakhand) for collection of palynological and tree-ring samples. The palynological processing of the surface samples has been completed and the pollen analysis of the few samples from different altitudinal gradient shows positive relationship between the altitudinal distribution of vegetation and their pollen dispersal especially for tree taxa. The tree-ring samples collected from three different sites around the Dokriani valley has been mounted and processed for the dendrochronological studies. The initial tree ring chronology of the *Abies* sp. growing at higher altitudes within the Dokriani glacier valley dates back to  $\sim$ 300 years. The cross dating of the skeleton plots is in continuation.

13. **Project—** Past climate change and tree line dynamics based on tree-ring data from the Himalayan region (sponsored by DST, New Delhi; No. SB/S4/ES-621/2012)

Investigators: S.K. Shah, A. Bhattacharyya, D. Jayaswal (till 26.09.2014) & Uttam Pandey

A field trip has been undertaken in two forest divisions (Lidder Forest & Sindh Forest) of Kashmir Valley. Total 644 tree core samples of 4 conifer taxa viz., *Abies pindrow* (Fir), *Cedrus deodara* (Deodar), *Picea smithiana* (Spruce) and *Pinus wallichiana* (Blue pine) and one broad-leaved taxa viz., *Betula utilis* (Birch) have been collected. All the samples are mounted in the wooden block for further analysis. A review of literature has been carried out to understand the previous tree-ring based studies from Kashmir valley and adjoining region. It is assessed that very sparse records from some sites based on limited number of samples exist.

Tree-ring samples of *Cedrus deodara* (93 cores from 45 trees) collected from Pahalgam locality have been processed and cross-dated. A chronology of 375 years i.e., AD 1640-2014 is prepared based on 79 accurately dated samples. The chronology is correlated with available climate data of Srinagar meteorological station. We observed negative correlation with May-June temperature and positive correlation with April-May-June



precipitation. Based on these observations, reconstructions of both temperature (May-June) and precipitation (April-May-June) since AD 1770 have been made.

14. Project— Palynological investigations of mangroves from South Andaman Island, India: Implications in vegetation change, palaeoclimate and sea-level fluctuations during Late Quaternary (Sponsored by DST, New Delhi, No. SR/FTP/ES-97/2012; dated 17.07.2013)

## **Investigator: Shilpa Pandey**

A total of 28 taxa have been recovered from the surface sediment samples from the two South Andaman mangrove forests. Of these, 9 taxa are core mangrove species and 6 taxa corresponded to the mangrove associates. The pollen spectra revealed that the majority of pollen are from mangrove vegetation which reflected the existing local and nearby vegetation. Among core mangroves, Rhizophora mucronata, Sonneratia apetala, Aegiceras corniculatum, Heritiera fomes and Avicennia marina are represented in higher frequencies. On the other hand, other taxa of the same group are occurred in appreciable proportion. The consistent recovery of fresh water taxa and ferns depict the prevalence of moist and shady conditions with abundant rainfall. Further, palynological investigation of profile samples collected from Wandoor and Chidiyatapu are in progress.

15. Project— High Resolution palaeoclimatic and palaeoceanographic study on eastern Arabian Sea off Saurashtra based on foraminifera and their geochemical signature (Sponsored by DST, New Delhi, No. SR/FTP/ES-53/2013, dated 22.11.2013)

# Investigators: Pawan Govil & Syed Azharuddin

The collected sediment core samples (during  $243^{rd}$  cruise of ORV Sagar Kanya) have been sub-sampled at 2 cm interval. The planktonic foraminiferal assemblages, isotopic signature and geochemical proxies will be used from these three Gravity sediment cores. Total 250 samples have been processed according to foraminiferal analysis methodology from the sediment cores SK-240/485 and GC/SK-240/496. Dried fraction is sieved through 250,150 and 63 µm sieves, and each fraction is stored in separate 5 ml storage vials. Each dried fraction has been weighed. Picking of planktonic foraminifera is in the progress from processed sediment samples. Besides, 5 sediment samples from Core SK-240/485 have been sent for the radiocarbon dating.

16. Project—Biozonation of the Marwar Supergroup around Jodhpur area western Rajasthan, India (CSIR sponsored, No. 09/528/ (0019)/2013/EMR-I)

# **Investigator: Shamim Ahmad**

Marwar Supergroup in western Rajasthan is the perfect destination for palaeontologist to explore the Precambrian life. A Number of trace fossils have been recorded from the Nagaur Sandstone which include horizontal to 3D complex burrows along with the miscellaneous trace, trail and scratch marks made by arthropods. They all embrace to the signatures which positively support the hierarchy of evolutionary trend as it demonstrates from simple burrow to complex life forms. Stratigraphically, T. Pedum is found mostly in the siliciclastic facies of the Nagaur Sandstone which is underlain by Bilara Group (carbonate unit). The status of Pc-C boundary in the Marwar Supergroup is still unresolved and major area of study. A manuscript has been prepared on the present investigation. Report of the project is being finalized.

 Project— Developing snowfall reconstruction for the Lahul-Spiti region and its association with glacier dynamics (Sponsored by DST, New Delhi, No. SR/DGH-76/2013)

#### Investigators: R.R. Yadav & K.G. Misra

The basic aim of project is to develop long-term snow fall records and glacier fluctuations over the Lahul-Spiti region, western Himalaya using tree ring data as a proxy records. The project staff has been appointed and basic training for dendrochronological analyses has been given.

 Project— Studies on the late Quaternary vegetation and climate change in Jammu and Kashmir, India on the basis of pollen proxy records (Sponsored by DST, New Delhi, No. SR/ FTP/ES-81/2013, dated 20.01.2014)

# Investigator: M.F. Quamar

A field excursion to Jammu and adjoining districts of J&K has been undertaken, and collected 4 sediment profiles for pollen analysis. Besides, 170 surface samples are also picked up from different forest stands to understand pollen deposition pattern in the region. Maceration of core samples and surface samples are in progress.



# 19. Project— Palaeofloristics of Lower Gondwana sediments of India and Brazil with special reference to palaeowild fire and its palaeoecological, palaeoclimatological and biostratigraphical significance (Sponsored by DST, New Delhi, w.e.f. 01.04.2014)

#### Investigators: Rajni Tewari & Deepa Agnihotri

Prof. Andre Jasper (Centro Universitário Univates, Lajeado), Prof. Átila Augusto Stock Da Rosa (Universidade Federal de Santa Maria, Santa Maria) and Prof. Etiene Fabbrin Pires (Universidade Federal do Tocantins, Porto Nacional) of Brazil visited the Institute as a part of the project. Besides, coal and shale samples have been selected from the Early Permian Barakar Formation of Dhanpuri Open Cast Mine (Sohagpur Coalfield), and Late Permian Pali Formation (Johilla Coalfield), of the South Rewa Gondwana Basin for the macroscopic charcoal studies. Samples collected from the Nishatbagh (Early Permian) and Zewan (Late Permian) formations, and from Barakar Formation of Manuguru and Goutham Khani collieries (Kothagudem Area, Godavari Graben) are examined under the low power binoculers for presence of charcoal for palaeofire studies. The rock samples containing the charcoal fragments have been sorted for further processing.

A field excursion has been undertaken to Rio Bonito Formation of Quiteria and Curva do Belvedere outcrops, Encruzilhada do Sul, and Mata sandstone of Caturrita/ Santa Maria (Early Triassic) Formation of Afloramento outcrop (fossil wood locality), Saõ Pedro do Sul, RS. Rock sample have been collected from different horizons of Quiteria outcrop for the macroscopic charcoal and megaspore studies. Besides, the specimens preserved in repository of Department of Botany and Palaeobotany, UNIVATES are also examined. The morphological features of plant fossils namely *Lycopodites* 



Exposure of Rio Bonito Formation in Quiteria outcrop, Encruzilhada do Sul, RS, Brazil

riograndosulensis, Brasiliodendron pedroanuu, Corichous quiteriensis, Glossopteris sp., fern (unidentified), Sphenopteris sp. reported from the Rio Bonito Formation (Early Permian) of Quiteria and Curva do Belvedere outcrops, Faxinal Mine, Butia and Morro do Papaléo, Mariana Pimentel, Parana Basin are studied in detail. Additionally, the specimens of *Tietea* sp., Psaronius sp., Grammatopteris sp. and Dernbachia sp. (Filicales) reported from Motuca Formation (Late Permian) of Parnaiba Basin are examined. The fossil specimens of Brasilodendon pedroanum, Asterotheca sp., Rhodeopteridium sp., Botrychiopsis valida, Glossopteris occidentalis, Gangamopteris obovata var. major, Kawizophyllum sp., Arberia minasica, Coricladus quiterensis and Samaropsis gigas from the Rio Bonito Formation of Parana Basin, housed at Department of Palaeontology and Stratigraphy, Universidade Federal do Rio Grande do Sul (UFRGS), Porto Alegre have also been examined. Samples collected for macroscopic charcoal studies are being processed.

20. Project— Paleogene vertebrate fauna from the lignite associated sedimentary sequences of western India: Investigations of evolutionary and biogeographic aspects (Sponsored by DST, New Delhi, No. SR/FTP/ES-49/2012, implemented during 2014-15)

#### Investigator: V.V. Kapur

Palaeontological investigations are underway in the Early Paleogene lignite associated sedimentary sequences of Rajasthan and Gujarat. A few field excursions have also been carried out in the above regions for sample collection and recovery of vertebrates (including mammals). The recovered faunal assemblage is currently under study. A new perissodactyl mammal has been identified to the species level.

21. Project— Vegetation succession and climate oscillation since late Quaternary from northern Assam, northeast India: A multiproxy analysis (Sponsored by DST, New Delhi, No. SB/EMEQ-225/2014, w.e.f. 24.07.2014)

#### Investigator: S.K. Basumatary

One project assistant has been appointed in October 2014. The basic training has been imparted to him. Various literatures have been consulted in relation to the study area. A field trip in different areas such as Kaziranga, Majuli, North Lakhimpur and neighboring areas has been undertaken to collect polliniferous materials, surface and sedimentary soil profile. In addition, 15 wood fossils are



also collected. The total of 30 reference slides of major tree taxa has been made which will be helpful for proper identification of sub fossils pollen in the sediments of the region. The 20 surface samples collected from Majuli Island have been pollen analysed and the palynological investigation of samples is in progress. The preliminary observation of palynoassemblage is suggestive of the tropical openland vegetation in the region.

22. Project— Characterization of glacial lake deposits of the Ladakh, NW Trans Himalaya: Implications on landscape evolution and palaeoclimate (Sponsored by DST, New Delhi, No. (No. SR/DGH-69/13, w.e.f. 22.11.2014)

# Investigators: Binita Phartiyal & Priyanka Joshi

Literature survey and satellite data is being processed.

23. Project— Chronology and climate implications of late Quaternary glaciations in the upper Dhauliganga and Alaknanda valleys, central Himalayas, India (Sponsored by DST, New Delhi, No. SR/FTP/ES-23/2013, w.e.f. August 2014)

## Investigator: S. Nawaz Ali

The samples from the study area, collected earlier in collaboration with PRL and Garhwal University, have been processed and analysed.

24. **Project**— **Palaeoclimate and lake history of Tapovan, Gangotri glacier valley, Garhwal Himalaya** (Sponsored by DST, New Delhi, No. SR/ DGH-56/2013)

# Investigators: P.S. Ranhotra & Amalava Bhattacharyya

Grant under this project has been received in December 2014. Literature survey on the theme has been initiated.

25. Project— Analysis of Holocene climate variability using multi-proxy data around Chorabari Glacier (Kedarnath), western Himalaya, India (CSIR-UGC NET Fellowship, UGC Grant No. F. 2-24/2014(SA-1)

#### Investigators: Kriti Mishra & Ratan Kar

Thirty surface samples collected in a linear transect of which 10 each have been collected across the outwash

plain of the Chaurabari Glacier, and two levels of kameterraces are studied in order to understand the relationship between modern pollen rain and contemporary vegetation patterns in the region. Pollen assemblages of samples from the outwash plain of Chaurabari Glacier reflect an overall dominance of arboreal pollen over non-arboreal pollen. Amongst conifers, the prominent taxon having highest frequency is Pinus (31-54%). Other taxa, such as Abies (0.4-2%) and Picea (0.2-2%) are also recorded in low values. The broad-leaved elements such as Quercus (1-9%), Alnus (5-13%) and Ulmus (1-4%) are well represented having good frequencies. Other than these, Betula (0.2-3%) and Corvlus (0.6-1%) are also present having low values. Identification of non-arboreals is up to family level and is represented by the members of Lamiaceae, Convolvulaceae, Ranunculaceae, Rosaceae, Brassicaceae, Poaceae, Papaveraceae, Polygonaceae, Combretaceae, Rutaceae, Euphorbiaceae and Solanaceae along with other steppe elements including Artemisia, Asteraceae and Chenopodiaceae/Amaranthaceae. Local taxa such as ferns are represented in fair amounts (1-5%) along with fungal and algal spores. The palynological data generated from the surface samples of Chaurabari Glacier consistently show that the pollen rain is not compatible to the actual floristics of the area.

26. Project— Multiproxy palaeoclimatic studies of Quaternary lake sediments from southern Madhya Pradesh, India (Sponsored by DST, New Delhi, No. SR/FTP/ES-16/2014, w.e.f. 27.02.2015)

#### Investigator: Kamlesh Kumar

Literature survey on the theme has been initiated.

27. Project— Mangrove dynamics and relative sea level changes during late Quaternary in Godavari delta (Sponsored by DST, New Delhi, No. SR/FTP/ES-84/2014, w.e.f. 17.03.2015)

## Investigator: Jyoti Srivastava

The proposed study will be available for use in constructing palaeoclimate, palaeoenvironment and palaeo sea levels, and its use in hydrocarbon industry. The fundamental aspects of mangrove vegetational record in the past will also serve as a basis for application in geomorphological changes and in evaluation studies of specific geoecological systems (with regard to their sensitivity, vulnerability and potentials) and the impact of climatic changes on them.



# **Research Papers Published**

# **In SCI Journals**

- Aggarwal N, Krings M, Jha N & Taylor TN 2015. Unusual spheroidal inclusions in Late Permian gymnosperm pollen grains from southern India revisited: Evidence of a fungal nature. *Grana*, http://dx.doi.org/10.1080/ 00173134.2015.1007080.
- Agrawal S, Galy V, Sanyal P & Eglinton T 2014. C<sub>4</sub> plant expansion in the Ganga Plain during the last glacial cycle: Insights from isotopic composition of vascular plant biomarkers. *Organic Geochem.* **76**: 58-71.
- Agrawal S, Sanyal P, Balakrishnan S & Dash JK 2014. Climate induced temporal change in Sr-Nd isotope ratios in the valley-fill deposits of the Ganga river. *Geochem. J.* **48**: 451-462.
- Babu R, Singh VK & Mehrotra NC 2014. Neoproterozoic age based on microbiotas from the Raipur Group of Baradwar Sub-basin, Chhattisgarh. J. Geol. Soc. India 84: 442-448.
- Bai Y-J, Chen L-Q, Ranhotra PS, Wang Q, Wang Y-F & Li C-S 2014. Reconstructing atmospheric CO<sub>2</sub> during the Plio-Pleistocene transition by fossil *Typha*. *Global Change Biol.*, doi: 10.1111/gcb.12670.
- Basumatary SK & Bera SK 2014. Modern pollen record on Bat Guano deposit from Siju Cave and its implication to palaeoecological study in south Garo hills of Meghalaya, India. J. Cave Karst Studies 76(3): 173-183.
- Basumatary SK, Tripathi S, Bera SK & Kumar S 2014.
  Pollen morphology of *Nepenthes khasiana* Hook.
  f. (Nepenthaceae): An endemic insectivorous plant of India. *Palynology* 38: 324-333.
- Basumatary SK, Tripathi S, Bera SK, Nautiyal CM, Devi N, Sarma GC 2014. Late Pleistocene palaeoclimate based on vegetation of the Eastern Himalayan foothills in the Indo-Burma. *Palynology*, DOI: http:// /dx.doi.org/10.1080/01916122.2014.945665.
- Bhattacharyya A, Mehrotra N, Shah SK, Basavaiah N, Chaudhary V & Singh IB 2014. Analysis of vegetation and climate change during Late Pleistocene from Ziro Valley, Arunachal Pradesh, Eastern Himalaya Region. *Quaternary Sci. Rev.* 101: 111-123.
- Chakraborty A, Padmavati G. & Ghosh AK. 2015. Tidal variation of phytoplanktons in the coastal waters of

South Andaman, India. J. Environmental Biol. **36**(1): 207-214.

- Chatterjee R, Ghosh AK, Kar R & Rao GMN 2014. Dwarfism and Lilliput effect: A case study on the *Glossopteris* from the late Permian and early Triassic of India. *Curr. Sci.* **107**: 1735-1744.
- Crosby CH, Bailey JV & Sharma M 2014. Fossil evidence of iron-oxidizing chemolithtrophy linked to phosphogenesis in the wake of the Great Oxidation Event. *Geology* **42**(11): 1015-1018.
- Dayal AM, Mani D, Madhavi T, Kavitha S, Kalpana MS, Patil DJ & Sharma M 2014. Organic geochemistry of the Vindhyan sediments: Implications for hydrocarbons. J. Asian Earth Sci. **91**: 329-338.
- Dey SB, Ghosh R, Shekhar M, Mukherjee B & Bera S 2015. What drives elevational pattern of phytolith diversity in *Thysanolaena maxima* (Roxb.) O. Ktze? A study from the Darjeeling Himalayas. *Flora* **211**: 51-61.
- Farooqui A, Pattan JN, Parthiban G, Srivastava J & Ranjana 2014. Palynological record of tropical rainforest vegetation and sea level fluctuations since 140 ka from sediment core, south-eastern Arabian Sea. *Palaeogeogr. Palaeoclimatol. Palaeoecol.* 411: 95-109.
- Ghosh AK, Kar R & Chatterjee R. 2014. Leaf galls on *Dicroidium hughesii* (Feistmantel) Lele from the Triassic of India: A new record. *Alcheringa*, DOI:10.1080/03115518.2015.958285.
- Ghosh R, Bera S, Sarkar A, Paruya DK, Yao Yi-Feng & Li Cheng-Sen 2015. A ~50 ka record of monsoonal variability in the Darjeeling foothill region, eastern Himalayas. *Quaternary Sci. Rev.* **114**: 100-115.
- Joshi A, Tewari R, Agnihotri D, Pillai SSK & Jain RK 2015. Occurrence of *Vertebraria indica* (Unger) Feistmantel, 1877: An evidence for coal-forming vegetation in Kothagudem area, Godavari Graben, Telangana. *Curr. Sci.* 108: 330-333.
- Kar R, Bajpai R & Singh AD 2015. Modern pollen assemblages from Hamtah and Chhatru glaciers, Lahaul-Spiti, India: Implications for pollen-vegetation relationship in an alpine arid region of western Himalaya. *Quaternary Int.*, DOI: dx.doi.org/ 10.1016/J.Quaint.2015.02.047.



- Kar R & Singh RS 2014. Earliest record of slime molds (Myxomycetes) from Deccan Intertrappean beds (Maastrichtian), Padwar, India. *Curr. Sci.* 107: 1237-1239.
- Khan MA, Bera S, Ghosh R, Spicer RA & Spicer TEV 2015. Leaf cuticular morphology of some angiosperm taxa from the Siwalik sediments (middle Miocene to lower Pleistocene) of Arunachal Pradesh, eastern Himalaya: Systematic and palaeoclimatic implications. *Rev. Palaeobot. Palynol.* **214**: 9-26.
- Kumar S & Ahmad S 2014. Trace fossil assemblage from the Nagaur Group, western Rajasthan. J. Palaeontol. Soc. India **59**: 231-246.
- Kumaran KPN, Padmalal D, Nair KM, Limaye RB, Guleria JS, Srivastava R, Shukla A 2014. Vegetation response and landscape dynamics of Indian Summer Monsoon variations during Holocene: An ecogeomorphological appraisal of tropical evergreen forest subfossil logs. *Plos One* **9**(4): e93596, DOI:10.1371.
- Mandaokar BD 2015. Palynological assemblage from Early Miocene Bhuban Formation, Tripura (India): Age and palaeoenvironmental implications. *Himalayan Geol.* **36**: 23-32.
- Mandaokar BD & Mukherjee D 2014. Palynostratigraphy of the Cuddalore Formation (Early Miocene) of Panruti, Tamil Nadu, India. J. Palaeontol. Soc. India **59**: 69-80.
- Mazumder A, Khare N & Govil P 2014. The interdependency of the morphological variations of the planktonic foraminiferal species *Globigerina bulloides* in surface sediments on the environmental parameters of the southwestern Indian Ocean. *Int. Scholarly Res. Notices*, DOI: dx.doi.org/10.1155/ 2014/621479.
- Mehrotra RC, Kumar M, Ghosh AK, Kumar K & Arya R 2014. Plant remains from the Tharumsa Formation of Ladakh, India. *J. Geol. Soc. India* **83**: 647-652.
- Murthy S, Ram-Awatar & Gautam S 2014. Palynostratigraphy of Permian succession in the Mand-Raigarh Coalfield, Chhattisgarh, India. J. Earth Syst. Sci. 123: 1879-1893.
- Murthy S, Tripathi A, Chakraborti B & Singh UP 2014. Palynostratigraphy of Permian succession from Binja Block, South Karanpura Coalfield, Jharkhand, India. *J. Earth Syst. Sci.* **123**: 1895-1906.

- Nag D & Phartiyal B 2014. Climatic variations and geomorphology of the Indus River Valley, between Leh and Batalik, Ladakh (NW Trans Himalayas) in Late Quaternary. *Quaternary Int.*, DOI: 10.1016/ j.quaint.2014.08.045.
- Pagonis V, Morthekai P & Kittis G 2014. Kinetic analysis of thermoluminescence glow curves in feldspar: Evidence for a continuous distribution of energies. *Geochronometria* **41**: 168-177.
- Pagonis V, Phan H, Goodnow R, Rosenfeld S & Morthekai P 2014. Mathematical characterization of continuous wave infra-red stimulated luminescence signals (cw-IRSL) from feldspars. J. Luminescence 154: 362-368.
- Phartiyal B, Singh R & Kothyari GC 2015. Late-Quaternary geomorphic scenario due to changing depositional regimes in the Tangtse Valley, Trans-Himalaya, NW India. *Palaeogeogr. Palaeoclimatol. Palaeoecol.*, doi: 10.1016/ j.palaeo.2015.01.013.
- Prasad M, Singh H & Singh SK 2014. Early Eocene Annona fossils from Vastan Lignite Mine, Surat district, Gujarat, India: Age, origin and palaeogeographic significance Curr. Sci. 107: 1730-1735.
- Prasad V, Farooqui A, Sharma A, Phartiyal B, Chakraborty S, Bhandari S, Raj R & Singh Abha 2014. Mid-Late Holocene monsoonal variations from mainland Gujarat, India: A multi-proxy study for evaluating climate culture relationship. *Palaeogeogr. Palaeoclimatol. Palaeoecol.* **397**, 38-51.
- Quamar MF & Bera SK 2014. Vegetation and climate change during the mid and late Holocene in northern Chhattisgarh, central India inferred from pollen records. *Quaternary Int.* **349**: 357-366.
- Quamar MF & Bera SK 2015. Modern pollen-vegetation relationship in tropical deciduous forest of Koriya District, Chhattisgarh, India. *Grana* **54**: 45-52.
- Rai J, Singh Abha & Gulati D 2014. Bartonian age calcareous nannofossil biostratigraphy of Tanot well-1, Jaisalmer Basin and its implications. J. Palaeontol. Soc. India 59: 29-44.
- Raj R, Chamyal LS, Prasad V, Sharma A, Tripathi J & Verma P 2015. Holocene climatic fluctuations in the Gujarat Alluvial Plains based on multiproxy study of the Pariyaj Lake archive, western India.



*Palaeogeogr. Palaeoclimatol. Palaeoecol.* **421**: 60-74.

- Rao MR & Verma P 2014. Palynological investigation of Neogene (Early Miocene) sediments of Mangalore Basin, India: Palaeoenvironmental and palaeoclimatic implications. *J. Geol. Soc. India* **84**: 55-67.
- Sarkar S 2015. Thanetian-Ilerdian coralline algae and benthic foraminifera from northeast India: Microfacies analysis and new insights into the Tethyan perspective. *Lethaia* **48**: 13-28.
- Sarkar S & Ghosh AK 2014. Evaluation of coralline algal diversity from the Serravallian carbonate sediments of Little Andaman Island (Hut Bay), India. *Carbonates & Evaporites*, doi 10.1007/s13146-014-0190-9.
- Sarkar S, Saxena RK & Sarkar S 2014. Palynology of the Eocene sediments of the West Garo Hills, Meghalaya, NE India: biostratigraphic and palaeoenvironmental implications. J. Palaeontol. Soc. India 59: 199-212.
- Sarma A, Ghosh AK & Sarkar S 2014. First record of Coralline Red algae from the Kopili Formation (late Eocene) of Meghalaya, N-E India. *Natl. Acad. Sci. Lett.* **37**(6): 503-507.
- Sati SP, Ali SN, Rana N, Bhattacharya F, Bhushan R, Shukla AD, Sundriyal Y & Juyal N 2014. Timing and extent of Holocene glaciations in the monsoon dominated Dunagiri valley (Bangni glacier), Central Himalaya, India. J. Asian Earth Sci. 91: 125-136.
- Saxena A, Trivedi A, Chauhan MS & Sharma A 2015. Holocene vegetation and climate change in Central Ganga Plain: A study based on multiproxy records from Chaudhary-ka-Tal, Raebareli District, Uttar Pradesh, India. *Quaternary Int.*, http://dx.doi.org/ 10.1016/j.quaint.2015.01.041).
- Shah SK, Touchan R, Babushkina E, Shishov VV, Meko DM, Abramenko OV, Belokopytova LV, Hordo M, Jevšenak J, Kêdziora W, Kostyakova TV, Moskwa A, Oleksiak, Z, Omurova G, Ovchinnikov S, Sadeghpour M, Saikia A, Sidenko T, Strantsov A, Tamkevièiûtë M, Tomusiak R, Tychkov I & Sewastynowicz Ù 2014. August-July precipitation from tree rings in forest-steppe zone of central Siberia (Russia). *Tree-Ring Res.* 71: 37-44.
- Sharma DC, Khan MS, Khan MS, Srivastava R, Srivastava AK & Shukla R 2014. A report on biocompounds from palm fossil of India.

*Bioinformation* 10(5): 316-319 (print); ISSN 0973-2063 (online) 0973-8894.

- Sharma J, Alimohammadian H, Bhattacharyya A, Ranhotra PS, Djamali M, Scharrer S, Bruch AA 2014. Exploratory palynological analysis of Quaternary lacustrine deposits around Damavand volcano, Northern Iran. J. Geopersia 4: 1-10.
- Sharma M, Banerjee DM & Santosh M 2014. Proterozoic Basins of India (Editorial). *J. Asian Earth Sci.* **91**: 227-229.
- Shukla A & Mehrotra RC 2014. Paleoequatorial rain forest of western India during the EECO: Evidence from *Uvaria* L. fossil and its geological distribution pattern. *Historical Biol.* **26** (6): 693-698.
- Shukla A, Mehrotra RC & Guleria JS 2014. A new fossil leaf of *Kleinhovia* L. from the Early Eocene of India and its palaeoclimatic and phytogeographical significance. *J. Geol. Soc. India* **84**: 159-162.
- Shukla A, Mehrotra RC & Guleria JS 2014. Palaeophytogeography of *Eucalyptus* L'H'erit: new fossil evidences. *J. Geol. Soc. India* **84**: 693-700.
- Shukla A, Mehrotra RC, Spicer RA, Spicer TEV & Kumar M 2014. Cool equatorial terrestrial temperatures and the South Asian monsoon in the Early Eocene : Evidences from the Gurha Mine, Rajasthan, India. *Palaeogeogr. Palaeoclimatol. Palaeoecol.* **412**: 187-198.
- Singh VK & Sharma M 2014. Morphologically complex organic-walled microfossils (OWM) from the Late Palaeoproterozoic-Early Mesoproterozoic Chitrakut Formation, Vindhyan Supergroup, Central India and their implications on the antiquity of eukaryotes. *J. Palaeontol. Soc. India* **59**: 89-102.
- Srivastava G, Gaur R & Mehrotra RC 2015. Lagerstroemia L. from the middle Miocene Siwalik deposits, northern India: implication for Cenozoic range shifts of the genus and the family Lythraceae. J. Earth Syst. Sci. 24(1): 227-239.
- Srivastava G & Mehrotra RC 2014. Phytogeographical implication of *Bridelia* Will. (Phyllanthaceae) fossil leaf from the late Oligocene of India. *Plos One* **9**(10): e111140; DOI:10.1371/journal.pone.0111140.
- Srivastava J & Farooqui A 2014. Environmental impact on coastal wetlands since 4 ka in Cauvery Delta: Palynology and thecamoebian study. J. Geol. Soc. India 84: 459-466.



- Srivastava J & Prasad V 2015. Effect of global warming on diversity pattern in *Nypa* mangroves across Paleocene-Eocene transition in the palaeo-equatorial region of the Indian sub-continent. *Palaeogeogr. Palaeoclimatol. Palaeoecol.* **429**: 1-12.
- Srivastava R & Srivastava G 2014. Fossil fruit of *Cocos* L. (Arecaceae) from Maastrichtian-Danian sediments of central India and its phytogeographical significance. *Acta Palaeobotanica* **54**: 67-75.
- Srivastava R, Srivastava G & Dilcher DL 2014. Coryphoid Palm leaf fossils from the Maastrichtian-Danian of Central India with remarks on phytogeography of the Coryphoideae (Arecaceae). *Plos One* **9**(11): e111738. doi: 10.1371/journal.pone. 0111738.
- Thapa UK, Shah SK, Gaire NP & Bhuju DR 2014. Spring temperatures in the far-western Nepal Himalaya since A.D. 1640 reconstructed from *Picea smithiana* tree-ring widths. *Climate Dynam.*, doi: 10.1007/s00382-014-2457-1.
- Tiwari RP, Ralte VZ, Zoramthara C, Srivastava G, Mehrotra RC, Paul S & Dutta S 2015. Fossil leaves in amber from the Bhuban Formation, Mizoram, India. *Himalayan Geol.* **36**: 33-38.
- Tripathi S, Basumatary SK, Singh VK, Bera SK, Nautiyal CM & Thakur B 2014. Palaeovegetation and climate oscillation of western Odisha, India: A pollen databased synthesis for the Mid-Late Holocene. *Quaternary Int.* **325**: 83-92.
- Varma AK, Biswal S, Hazra B, Mendhe VA, Misra S, Samad SK, Singh BD, Dayal AM & Mani D 2015. Petrographic characteristics and methane sorption dynamics of coal and shaly-coal samples from Ib Valley Basin, Odisha, India. *Int. J. Coal Geol.* 141-142: 51-62.
- Yadav RR, Misra KG, Kotlia BS, Upreti N 2014. Age of Himalayan cedar outside its natural home in the Himalayas. *Curr. Sci.* **106**: 932-935.
- Yadav RR, Misra KG, Yadava AK, Kotlia BS & Misra M 2015. Tree-ring footprints of drought variability in last ~300 years over Kumaun Himalaya, India and its relationship with crop productivity. *Quaternary Sci. Rev.* **117**: 113-123.
- Yadava AK, Yadav RR, Misra KG, Singh J & Singh D 2015. Tree ring evidence of late summer warming in Sikkim, northeast India. *Quaternary Int.*, http://dx.doi.org/10.1016/j.quaint. 2014.12.067

# **Refereed Non-SCI Journals**

- Bali R, Ali SN, Bera SK, Patil SK, Agarwal KK & Nautiyal CM 2014. Impact of Anthropocene vis-àvis Holocene climatic changes on Central Indian Himalayan Glaciers. *Engineer. Geol. Soc. & Territory* 1: 467-471.
- Bhowmik N, Parveen S & Das N 2014. *Rugaspermum* stipitatus- A new species of the seed Genus *Rugaspermum* Pant & Basu from the Triassic of Nidpur, M.P., India. *Taiwania* **59**(4): 374-382.
- Bhute SD, Sarate OS & Kalkar SA 2014. Permo-Triassic palynoflora from Borehole NSG–3 near Sirsi, Nagpur District, Maharashtra, India. *Geophytology* **44**: 105-111.
- Chakraborty A, Padmavati G, Ghosh AK, Singh RS & Pal PK. 2014. Phytoplankton diversity in the coastal waters of Port Blair, South Andaman, India. *Geophytology* 44: 9-18.
- Chinnappa C, Rajanikanth A & Rao YV 2014. Gymnosperm fossils from the Gangapur Formation (Early Cretaceous) of Adilabad District, Telangana, India. *Geophytology* **44**: 91-104.
- Gautam S, Tewari R, Goswami S & Ram-Awatar 2014. Palynostratigraphy of Lower Gondwana sediments in Ghunghuti area, Sohagpur Coalfield, Madhya Pradesh, India. *Sci. Technol. J.* **2**: 4-14.
- Joshi A, Tewari R & Agnihotri D 2014. Plant diversity in the Kamthi Formation of India: A review. *Palaeobotanist* 63: 127-136.
- Kanaujia AK, Alok & Prasad M 2014. Palynological investigation of honey from Khallagaon, Kanchanpur District, western Nepal. *Geophytology* **44**: 49-54.
- Maithy PK, Singh RS & Babu R 2014. Microfossils from the Palri Shale Formation (lower Vindhyan) of Chittaurgarh, Rajasthan, India. *Geophytology* **44**: 121-125.
- Mandaokar BD, Kapgate DK & Mukherjee D 2014. *Palmoxylon shiblaensis* sp.nov. (an arecoid palm wood) from the Deccan Intertrappean beds (Late Cretaceous) of Yeotmal District, Maharashtra, India. *Geophytology* 44: 113-120.
- Mandaokar BD & Saxena RK 2014. *Lithomucorites tripuraensis* sp. nov. (Mucorales) from the Bhuban Formation (Early Miocene) of Maharanicherra, Tripura, India. *Geophytology* **44**: 25-29.



- Meena KL, Pillai SSK & Vethanayagam SM 2014. Palynostratigraphy of Permian Succession from Chaturdhara Nala section, Baki Bihar Area, Ib-Hingir Basin, Odisha, India. J. Indian Geol. Congr. 5(2): 25-31.
- Monga P, Srivastava G, Kumar K & Mehrotra RC 2014. Further palynological investigation of coaliferous sequences of Tura Formation of Nangwalbibra, East Garo Hills, Mehgalaya: Inferences on palaeovegetation and palaeoclimate. Palaeobotanist 63: 79-85.
- Pal PK, Ghosh AK, Kar R, Singh RS, Sarkar M & Chatterjee R 2014. Reappraisal of the genus Dicroidium from India. Palaeobotanist 63: 137-155.
- Phartiyal B 2014. Holocene paleoclimatic variation in the Schirmacher Oasis, East Antarctica: A mineral magnetic approach. Polar Sci. 8: 357-369.
- Prasad M, Alok, Kannaujia AK & Chauhan DK 2015. First report of fungal infected wood of Terminalia tomentosa from Holocene sediments of Tanakpur area, India: Its pyhytogeographic and palaeoclimatic implication. Int. J. Bot. Res. 5(1):1-12.
- Quamar MF & Bera SK 2014. Evidence of low pollen dispersal efficiency of sal (Shorea robusta Gaertn. f.): Modern pollen rain study from Manendragarh area of Koriya District, Chhattisgarh (India). J. Applied Biosci. 40(2): 92-97.
- Sarate OS 2014. Petrographic evaluation of coal seams from Rampuram area, Kothagudem Sub-basin, Godavari Valley Coalfield, Andhra Pradesh, India. Geophytology 44: 31-40.
- Saxena A, Singh KJ & Goswami S 2014. Advent and decline of the genus Glossopteris Brongniart in the Talcher Coalfield, Mahanadi Basin, Odisha, India. Palaeobotanist 63: 157-168.
- Shah SK, Bhattacharyya A & Mehrotra N 2014. Treering studies from eastern Himalaya: Prospects and challenges. Himalayan Res. J. 2(1): 76-87.
- Srivastava R, Chandel RS & Singh S 2014. Fossil wood of Dipterocarpus from Nagri Formation (Middle Miocene) of India: Palaeoclimatic and phytogeographical significance. Palaeobotanist 63: 41-49.
- Tripathi S & Bera SK 2014. Modern pollen assemblages of surface samples from tropical deciduous forest of Assam, Northeast India: A window to

1-9.

pollen rain vis-à-vis vegetation relationship and thecamoebian diversity in Bari Tal area, Lucknow District, Uttar Pradesh. Biological Forum 6(1): 68-78, ISSN No. (Print): 0975-1130.

palaeoclimatic interpretation. J. Plant Sci. Res. 1(2):

Verma P & Rao MR 2014. Late Holocene vegetation and climate of Kusumelli Swamp in Sehore District, Madhya Pradesh, India. Geophytology 44: 127-132.

# **Proceedings & Edited Books**

- Ahmad S 2015. Biozonation of Marwar Supergroup around Jodhpur area, India. Lap Lambert Academic Publishing House, ISBN 978-3-659-44242-1.
- Bali R, Ali SN, Bera SK, Patil SK, Agarwal KK, Nautiyal CM. 2014. Impact of anthropogenic vis-à-vis Holocene climatic changes on central Indian Himalayan Glaciers. In: G. Lollino et al. (eds.) Engineering Geology for Society and Territory Vol I: 467-471.
- Chinnappa C, Rajanikanth A & Rao YV 2014. Palaeophyto-ecology of Vemavaram Formation, Krishna-Godavari Basin, India. In: K Vasudevan et al. (eds.) The Face of Climate Change: 140-158 (ISBN: 978-93-84446-01-7).
- Farooqui A & Gaur AS 2014. Chapter 7: Climate induced vegetational evolution: Palynological and Thecamoebian study from Coastal Archaeological sites, Saurashtra. Proc. 8th Nat. Conf. Marine Archaeology at Goa (In: Marine Archaeology of India): 97-106 (NIO Publication).
- Farooqui A, Kumar A & Ranjana 2014. Thecamoebian as proxies for seasonally induced hydrological changes in sub-tropical Ponds of India. Proc. Lakes and Environmental Aspect, Gondw. Geol. Mag.
- Pandey SK 2014. Thrombolite from the Neoproterozoic Bhander Group, Vindhyan Supergroup, central India. In: R Rocha et al. (eds.) Proc. 1st Int. Congr. Stratigr. XXVII: 1143-1147 (Series: Springer Geology).
- Phartiyal B, Singh R & Nag D 2014. Chapter: Trans and Tethyan-Himalayan Rivers- in reference to Ladakh and Lahaul Spiti, NW Himalaya, India. In: DS Singh (ed.) The Indian Rivers: An Introduction for Science and Society, Publisher: Lucknow University.



- Rai J, Malsawma J, Lalrinchhana C, Lalnuntluanga P, Ralte VZ & Tiwari RP 2014. Nannofossil biostratigraphy from Bhuban Fomation, Mizoram, Northeastern India and its palaeoenvironmental interpretations. J. Palaeontol. Soc. India, Spl. Vol. 5: 121-134.
- Rajanikanth A & Chinnappa C 2014. Conservation of geophyto resource in the context of sustainability paradigm. *In*: KRS Sambasiva Rao & N Adi Lakshmi (eds.) *Biodiversity Conservation-Present status*: 140-158 (ISBN: 978-93-5174-500-6).
- Rajanikanth A & Chinnappa C 2015. Fluvio-paralic environments of coastal Cretaceous- Plant signatures. *In*: K Vasudevan et al. (eds.) *Lakes and Wetlands*: 162-184 (ISBN: 978-1-4828-4545-7).

- Sharma A & Kumar K 2014. The Mahi: An important west flowing river of central India. In: DS Singh (ed.) The Indian Rivers: An Introduction for Science and Society: 194-203, Publisher: Lucknow University.
- Sharma M, Banerjee DM & Santosh M (Guest eds.) 2014. Proterozoic basins of India. Special Issue, *J. Asian Earth Sci.* 91: 227-377 (Elsevier publication).

#### Books

Ghosh AK, Tewari R, Agnihotri D, Kar R, Pillai SSK, Bajpai S & Tripathi SC. 2015. Gondwana formations of South Rewa and upper Narmada basins, Central India (Field Guide Book). Int. Conf. Current Perspectives and Emerging Issues in Gondwana Evolution, BSIP Lucknow: 24+12 Figs. (BSIP publication).

# **General Articles/Reports Published**

- Chakraborty A. 2014. Integrated coastal zone management: A sustainable way to manage the coastal zone. *Curr. Sci.* **107**: 1637-1638.
- Kumar S & Ahmad S 2014. Report— International Field Workshop on the Marwar Supergroup, Rajasthan, western India. *Palaeobotanist* **63**: 96-98.
- Mehrotra N & Shah SK 2014. Review of Holocene palaeoclimate of northeast India based on pollen records. *Quaternary Geology & Climate Change Newsletter* 1(1): 15-16.
- Nautiyal CM 2014. Pratibha, saralta tatha maitri ke sangam: Dr. Subodh Mahanti. *Vigyan*, August 2014: 38.
- Pandey SK & Dimri B 2014. Report— Field Workshop on the Marwar Supergroup. *Curr. Sci.* **107**: 169 -170.
- Rajanikanth A 2014. Ethical crisis. Curr. Sci. 106: 1049.

- Rajanikanth A 2014. 'Modifesto' in Science and Technology. Curr. Sci. 106: 1629.
- Rajanikanth A 2015. Modi(the)ology in Science. *Curr. Sci.* 108(1): 10-11.
- Shridhar DJ, Manoj MC, Nair A & Mahesh BS 2014. Indian participation in the 33<sup>rd</sup> Scientific Committee on Antarctic Research (SCAR-2014). *J. Geol. Soc. India* 84: 620.
- Singh DS & Thakur B 2014. Lateral erosion: An independent fluvial hazard in the Rivers of Ganga Plain. Taylor & Francis Group, *Encyclopedia*.
- Singh VK & Ansari AH 2014. Report— International Field Workshop on the Marwar Supergroup, Rajasthan, western India. *J. Palaeontol. Soc. India* **59**: 113-114.
- Thakur B & Singh DS 2014. Rapti River: Odyssey from Nepal to India. CAS in Geology, University of Lucknow, Lucknow: 111-120.



# Papers presented at Conferences/Seminars/Workshops

# **In International Meets**

- Aggarwal N & Jha N Palynofacies as indicator of palaeoenvironmental changes in Permian succession from Mamakannu Block of Godavari Graben, Telangana, India. *Int. Conf. Gondwana Evolution*, BSIP Lucknow, February 2015 (Abstract: 16).
- Agnihotri D, Tewari R, Pandita SK, Ram-Awatar, Pillai SSK, Kumar K, Joshi A & Gautam S – Palynomorphs from the Fenestella Shale Formation, Banihal area, Kashmir, India. *Int. Conf. Gondwana Evolution*, BSIP Lucknow, February 2015 (Abstract: 17).
- Bhandari S, Gaire NP, Bhuju DR, Shah SK & Thapa U– Tree ring based temperature and precipitation reconstruction in western Nepal Himalaya. 4<sup>th</sup> Asian Dendrochronol. Assoc. Conf., Kathmandu, Nepal, March 2015 (Abstract: 70).
- Chinnappa C & Rajanikanth A Floral diversity and palaeoecology of East Coast in the Early Cretaceous sedimentary basins of India. *Int. Conf. Gondwana Evolution*, BSIP Lucknow, February 2015 (Abstract: 29).
- Dhakal YR, Gaire NP, Bhuju DR, Shah SK & Karki K Treeline dynamics in the Langtang National Park, Central Himalaya. 4<sup>th</sup> Asian Dendrochronol. Assoc. Conf., Kathmandu, Nepal, March 2015 (Abstract: 94).
- Farooqui A Endemic rainforest and its geological past in the Indian peninsula. *3<sup>rd</sup> Int. Conf. Biodiversity*, Valencia, Spain, June 2014 (Abstract: 58).
- Farooqui A, Aggarwal N & Jha N Thecamoebians community in the Permian sediments of India. Int. Conf. Gondwana Evolution, BSIP Lucknow, February 2015 (Abstract: 34).
- Gautam S, Ram-Awatar, Tewari R & Goswami S Permian-Triassic palynofloral transition in Sohagpur Coalfield, South Rewa Gondwana Basin, Madhya Pradesh, India. *Int. Conf. Gondwana Evolution*, BSIP Lucknow, February 2015 (Abstract: 35).
- Ghosh AK, Kar R, Banerji J, Chatterjee R & Chakraborty A – Diversity, palaeoecology and phytogeography of conifers from the Early Cretaceous of Rajmahal Basin, India. *Int. Conf. Gondwana Evolution*, BSIP Lucknow, February 2015 (Abstract: 36).

- Ghosh R, Parua DK, Acharya K & Bera S Indicative value of modern non-pollen palynomorph deposition in paleoecological reconstruction: A case study from the Darjeeling foothill region. 5<sup>th</sup> Int. Conf. Plants Environmental Pollution, NBRI Lucknow, February 2015 (Abstract: 110).
- Goswami S, Singh KJ, Saxena A & Chandra S Permian Glossopteris flora vis-à-vis present day mangrove forest. Int. Conf. Gondwana Evolution, BSIP Lucknow, February 2015 (Abstract: 38).
- Jasper A, Uhl D, Guerra-Sommer M, Tewari R, Pires EF & Stock da Rosa ÁA – A palaeobotanical approach on the Late Palaeozoic Gondwanan palaeowildfires. *Int. Conf. Gondwana Evolution*, BSIP Lucknow, February 2015 (Abstract: 9).
- Jha N & Joshi H Palynodating and depositional environments of Gondwana sediments in Jangareddygudem area, Chintalapudi sub-basin. *Int. Conf. Gondwana Evolution*, BSIP Lucknow, February 2015 (Abstract: 39).
- Jha N & Mishra S Palynological investigation in subsurface Gondwana sediments from Sattupalli area, Godavari Graben, south India and its palaeoenvironmental implications. *Int. Conf. Gondwana Evolution*, BSIP Lucknow, February 2015 (Abstract: 40).
- Joshi A, Tewari R, Jain RK, Agnihotri D & Pillai SSK *Glossopteris* flora from the Barakar Formation of Kothagudem region, Godavari Graben, Telangana. *Int. Conf. Gondwana Evolution*, BSIP Lucknow, February 2015 (Abstract: 41).
- Kapur VV, Rai J, Prakash N & Agrawal S Microfossil assemblage from a Late Cretaceous Intertrappean locality near Manawar, Madhya Pradesh, central India. *Int. Conf. Gondwana Evolution*, BSIP Lucknow, February 2015 (Abstract: 42).
- Kar R, Ghosh AK & Chatterjee R Macrofloral assemblage of the Early Triassic sequence of Tatapani-Ramkola Coalfield, Chhattisgarh, India. Int. Conf. Gondwana Evolution, BSIP Lucknow, February 2015 (Abstract: 43).
- Kumar M Morphologically altered spore-pollen and other phytoclasts of Bansa beds: A useful indicator of fire on the Early Cretaceous vegetation of South



Rewa Basin, India. *Int. Conf. Gondwana Evolution*, BSIP Lucknow, February 2015 (Abstract: 51).

- Lathika N, Manoj MC & Thamban M Nd and Sr isotopic evidences for the provenance and transport mechanism of terrigenous sediment in the Indian sector of Southern Ocean. XXXIII SCAR Open Sci. Conf., Auckland, New Zealand, August 2014 (Abstract: 450).
- Mandaokar BD & Kar R Reworked palynofossils from Early Miocene sediments of Tripura, India: Stratigraphical and palaeoenvironmental implications. *Int. Conf. Gondwana Evolution*, BSIP Lucknow, February 2015 (Abstract: 53).
- Manoj MC, Thamban M & Mohan R Late Quaternary palaeoproductivity history of the Indian sector of Southern Ocean using biogenic proxy records. *XXXIII SCAR Open Sci. Conf.*, Auckland, New Zealand, August 2014 (Abstract: 449).
- Mathews RP, Singh BD, Singh Alpana & Dutta S Bulk organic geochemical and petrographical evaluation of the Eocene Panandhro lignite deposits (Kachchh Basin), western India. *66<sup>th</sup> ICCP Annual Meet.* & *Int. Symp.*, Kolkata, September 2014 (Abstract: 66).
- Meena KL & Pillai SSK Early Triassic palynomorphs from Kuraloi Block-A, Belphar area, Ib River Coalfield, Son Mahanadi Basin, Jharsuguda District, Odisha, India. *Int. Conf. Gondwana Evolution*, BSIP Lucknow, February 2015 (Abstract: 56).
- Mehrotra RC, Mehrotra N, Srivastava G & Shah SK Fossil woods from the Tipam Group of Tripura (northeast India) and their significance. *Int. Conf. Plant Culture & Environment*, Jinan, China, August 2014 (Abstract: 6).
- Monga P, Thakur B & Kumar M Record of colonial alga *Botryococcus braunii* in Gondwanic and post-Gondwanic sediments. *Int. Conf. Gondwana Evolution*, BSIP Lucknow, February 2015 (Abstract: 59-60).
- Morthekai P, Chauhan PR, Krishnan K, Jain M, Santh DA, Patnaik R, Reddy DV & Singhvi AK Exploring the potential of IRSL variants to date sediments older than 0.78 Ma from the Narmada Basin, central India. *14<sup>th</sup> Int. Conf. Luminescence & ESR Dating*, Montreal, Canada (Abstract: 142).
- Murthy S Late Permian palynoflora from the Swang coal mine from East Bokaro Coalfield, Damodar

Basin, Jharkhand. *Int. Conf. Gondwana Evolution*, BSIP Lucknow, February 2015 (Abstract: 63).

- Murthy S & Sarate OS Late Permian palynoassemblage from Chalburdi area, Chandrapur District, Maharashtra. *Int. Conf. Gondwana Evolution*, BSIP Lucknow, February 2015 (Abstract: 64).
- Nair A, Mohan R, Manoj MC & Thamban M Glacialinterglacial variability of Antarctic sea-ice extent and frontal systems: implications for diatom abundance and size. *XXXIII SCAR Open Sci. Conf.*, Auckland, New Zealand, August 2014 (Abstract: 452).
- Narayana AC, Prakash V, Gautam PK, Tripathi S & Bera SK – Environmental and climate change during the Holocene: Inferred from sedimentary record/proxies of a paleodelta region, Southwest Coast of India. *Am. Geophys. Union Fall Meet.*, San Francisco, USA, December, 2014 (Poster ID-PP 43B-1478).
- Pandey OP, Sharma M, Dimri B, Kumar M, Ram-Awatar & Tripathi P – Nature of Infratrappean sediments encountered in the KLR-1 borehole drilled in the 1993 Latur-Killari earthquake region (Maharashtra) and the lateral extent of continental Gondwana deposits in peninsular India. *Int. Conf. Gondwana Evolution*, BSIP Lucknow, February 2015 (Abstract: 69).
- Pandita SK, Siddaiah NS, Tewari R, Chatterjee S & Agnihotri D – Geochemical characterization of Weller and Lashly formations, Allan Hills, South Victoria Land, Antarctica: Implications in palaeoclimate. *Int. Conf. Gondwana Evolution*, BSIP Lucknow, February 2015 (Abstract: 70).
- Pauline Sabina K & Jha N Gondwana palaeogeography during the Early and Late Permian times. *Int. Conf. Gondwana Evolution*, BSIP Lucknow, February 2015 (Abstract: 45).
- Pillai SSK, Tewari R, Agnihotri D, Kapur VV, Gautam S & Joshi A – Late Permian age of the Pali Formation, South Rewa Gondwana Basin, Madhya Pradesh, India: Megafloral and palynological evidences. *Int. Conf. Gondwana Evolution*, BSIP Lucknow, February 2015 (Abstract: 72-73).
- Prakash N, Neelam, Bhatt NY & Solanki PM Reappraisal of palaeofloristics of Himmatnagar Sandstone and vis-à-vis palaeogeographic significance. Int. Conf. Gondwana Evolution, BSIP Lucknow, February 2015 (Abstract: 74-75).

Prakash N & Neelam - First Record of pollen organ



Genus *Caytonanthus* Thomas, from Early Cretaceous beds of South Rewa Basin, India and its palaeogeographical significance. 2<sup>nd</sup> Int. Conf. *IGCP-608*, Waseda, Japan, September 2014 (Abstract: 52-54).

- Quamar MF & Bera SK Pollen records of vegetation and climate change in the northern region of Chhattisgarh, India during the Late Quaternary Period. 5<sup>th</sup> Int. Conf. Plants and Environmental Pollution, NBRI Lucknow, February 2015 (Abstract: 2).
- Rai J, Garg R, Singh Abha, Garg S, Bajpai S, Kapur VV, Agarwal S & Tripathi SC – Late Cretaceous calcareous nannofossils from Nimar Sandstone, Bagh area, central peninsular India. 2<sup>nd</sup> Int. Conf. IGCP-608, Waseda, Japan, September 2014 (Abstract: 42-44).
- Rai J, Prasad M, Prakash N, Singh Abha, Garg S, Gupta M & Pandey DK – Late Jurassic gymnospermous fossil woods from Gangta Bet, Kachchh, western India and their palaeoecological interpretations. *Int. Conf. Gondwana Evolution*, BSIP Lucknow, February 2015 (Abstract: 109).
- Rajanikanth A Relevance of Geo-Phyto-Resource (GPR) and its conservation. 7<sup>th</sup> Int. Conf. Geosci. Educ., Hyderabad, September 2014 (Abstract: 62).
- Rajanikanth A & Chinnappa C Fallacy of 'Upper Gondwana' unraveled: A floristic inference. *Int. Conf. Gondwana Evolution*, BSIP Lucknow, February 2015 (Abstract: 78).
- Ram-Awatar, Tewari R, Goswami S & Gautam S Late Permian (Dorashamian) palynomorphs from the Gungri Formation, Spiti Valley, Tethys Himalaya, India. *Int. Conf. Gondwana Evolution*, BSIP Lucknow, February 2015 (Abstract: 80).
- Sarate OS Petrographic analysis of sub-surface coal seams from Koyagudem area, Godavari Valley Coalfield, Telangana and their depositional environment. *Int. Conf. Gondwana Evolution*, BSIP Lucknow, February 2015 (Abstract: 84).
- Saxena A, Singh KJ & Goswami S Autochthonous deposition, nature and preservation of *Vertebraria* roots and their palaeoecological significance: An Indian perspective. *Int. Conf. Gondwana Evolution*, BSIP Lucknow, February 2015 (Abstract: 85).

- Shah S K & Bhattacharya A Tree ring analysis of *Toona ciliata* from sub-tropical wet forests of eastern Himalaya. 4<sup>th</sup> Int. Asian Dendrochronol. Assoc. Conf., Kathmandu, Nepal, March 2015 (Abstract: 72).
- Sharma A, Sensarma S, Kumar K, Khanna PP & Saini NK – Mineralogy and geochemistry of the Mahi River sediment: A case study of Deccan Trap rocks weathering and role of climate and tectonics. 33<sup>rd</sup> VM Goldschmidt Int. Conf., Sacramento (California), USA, June 2014.
- Sharma M, Aggarwal N, Singh VK, Garg R, Kumar M, Rai J, Prasad V, Singh Abha, Dev SS & Saikia PJ – Palynological and biostratigraphical investigations of the well Punam-1, Bikaner-Nagaur Basin, western Rajasthan with remarks on Upper Carbonate succession. *Int. Conf. Gondwana Evolution*, BSIP Lucknow, February 2015 (Abstract: 91).
- Singh Abha & Rai J Record of *Seribiscutum* primitivum, a high latitude, bipolar nannofossil taxa from Jaisalmer Basin: Implications on palaeogeographic distribution. 2<sup>nd</sup> Int. Conf. IGCP-608, Waseda, Japan, September 2014 (Abstract: 190-191).
- Singh Alpana, Mahesh S, Singh BD, Mathews RP, Singh VP & Dutta S – Petrography, palynology, palynofacies and organic geochemistry of Matasukh lignites (Rajasthan), western India: An insight into the organic composition, depositional environment and hydrocarbon potential. 66<sup>th</sup> ICCP Annual Meet. & Int. Symp., Kolkata, September 2014 (Abstract: 65).
- Singh BD, Singh Alpana, Saxena A, Jha N & Mathews RP – Petrographic facies in Lower Gondwana coal seams of peninsular India: An assessment from the Singrauli Coalfield (Son Valley). Int. Conf. Gondwana Evolution, BSIP Lucknow, February 2015 (Abstract: 93-94).
- Singh V, Pandita SK, Tewari R, Pillai SSK, Agnihotri D, Kumar K & Bhat GD – Thecamoebians during the Great Dying event from the Guryul Ravine PTB Section, Kashmir, India. *Int. Conf. Gondwana Evolution*, BSIP Lucknow, February 2015 (Abstract: 96).
- Singh VP, Singh BD, Singh MP, Singh Alpana & Dutta S
  Petrography and hydrocarbon potential of Khadsaliya lignite deposits (Saurashtra Basin)



Gujarat, western India. 66<sup>th</sup> ICCP Annual Meet. & Int. Symp., Kolkata, September 2014 (Abstract: 34).

- Singh YR, Singh BP, Murthy S & Singh KA Permian reworked palynoassemblages from Miocene rocks in the north eastern region, India. *Int. Conf. Gondwana Evolution*, BSIP Lucknow, February 2015 (Abstract: 93-94).
- Srivastava AK & Srivastava R Glossopteridales: An intricate group of plants. *Int. Conf. Gondwana Evolution*, BSIP Lucknow, February 2015 (Abstract: 99).
- Srivastava R & Srivastava AK Insect herbivory in Gondwana plants. *Int. Conf. Gondwana Evolution*, BSIP Lucknow, February 2015 (Abstract: 100).
- Tewari R & Chatterjee S Permo-Triassic palaeofloristics of Allan Hills, central Transantarctic Mountains, SVL, Antarctica: Palaeoecology and phytogeography. 2014 Conv. & 11<sup>th</sup> Int. Conf. Gondwana to Asia, Beijing, China, September 2014 (Abstract: 136).
- Tewari R, Chatterjee S & Agnihotri D Palaeobiodiversity during Permian-Triassic of Allan Hills, central Transantarctic Mountains, Antarctica. *Int. Conf. Gondwana Evolution*, BSIP Lucknow, February 2015 (Abstract: 103).
- Tewari R, Joshi A, Pillai SSK, Agnihotri D & Jain RK New record of megaspores from Goutham Khani Open Cast Mine, Kothagudem area, Godavari Graben, Telangana, India. *Int. Conf. Gondwana Evolution*, BSIP Lucknow, February 2015 (Abstract: 104).
- Thapa UK, Shah SK, Gair NP & Bhuju DR Spring temperature in the far- western Nepal Himalaya since A.D. 1640 reconstructed from *Picea smithiana* tree-ring widths. 4<sup>th</sup> Int. Asian Dendrochronol. Assoc. Conf., Kathmandu, Nepal, March 2015 (Abstract: 83).
- Tripathi S, Arya AK, Basumatary SK & Bera SK Modern pollen-vegetation relationship in tropical deciduous forest of central Uttar Pradesh, India: A reliable measure for the palaecological studies. 5<sup>th</sup> Int. Conf. Plants & Environmental Pollution, NBRI Lucknow, February 2015 (Abstract: 111).
- Varma AK, Banerjee SK, Sen D, Hazra B, Saxena VK & Singh BD – Petrographic controls on coal seams from Korba Basin, Chhattisgarh, India for char

development. 66<sup>th</sup> ICCP Annual Meet. & Int. Symp., Kolkata, September 2014 (Abstract: 61).

Yadav RR – Tree-ring studies in Himalayan region: Opportunities and challenges. 4<sup>th</sup> Asian Dendrochronol. Assoc. Conf., Kathmandu, Nepal, March 2015 (Abstract: viii).

# In National Meets

- Agrawal S, Sanyal P, Balakrishnan S & Dash JK Climate induced spatio-temporal changes in the south-central Ganga sedimentation during the Late Quaternary. *Nat. Conf. Quaternary Climate Change*, BSIP Lucknow, December 2014 (Abstract: 7).
- Agrawal S, Galy V, Sanyal P & Eglinton T Expansion of C4 plant in the Ganga Plain during the late Quaternary: Insights from isotopic composition of vascular plant biomarkers. *Expert Meet & Conf. Climate Change Envir. Sustain.*, Lucknow, September 2014 (Abstract: 88-89).
- Arya AK, Thakur B & Singh Anjali Water quality assessment using microbiological proxies from Gomati River, Lucknow, Uttar Pradesh, India. *Nat. Conf. Quaternary Climate Change*, BSIP Lucknow, December 2014 (Abstract: 10).
- Bajpai R, Mishra K & Kar R Late Quaternary climatic changes from the Chorabari Glacier, Kedarnath, Western Himalaya, as deduced from palynological studies. *Nat. Conf. Quaternary Climate Change*, BSIP Lucknow, December 2014 (Abstract: 12).
- Bali R, Ali SN, Bera SK, Patil SK, Agarwal KK & Nautiyal CM – Response of central Himalayan glaciers to climatic changes: A journey from mid-Holocene to Anthropocene. Expert Meet & Conf. Climate Change Environmental Sustain., Lucknow, September 2014 (Abstract: 75-76).
- Bali R, Ali SN, Mishra AK, Tomar APS, Khan I & Shukla J – Chronology of glaciations and palaeoclimatic reconstruction along Triloknath glacier area, Lahul Himalaya. *Expert Meet & Conf. Climate Change Envir. Sustain.*, Lucknow, September 2014 (Abstract: 76-77).
- Bali R, Chauhan MS, Ali SN, Misra AK & Tomar APS Mid to Late palaeoclimatic reconstruction based on pollen data from Triloknath Glacier Valley, Lahul Himalaya, Himachal Pradesh. Nat. Conf. Quaternary Climate Change, BSIP Lucknow,



December 2014 (Abstract: 13).

- Basumatary SK & Bera SK Modern pollen record on bat guano deposit from Siju cave and its vicinity area: A comparative study in south Garo Hills of Meghalaya, India. *Nat. Conf. Quaternary Climate Change*, BSIP Lucknow, December 2014 (Abstract: 17).
- Bera SK & Mazumder A Differential dispersion and deposition pattern of palynodebris in and around Dronning Maud Land, East Antarctica. *Nat. Conf. Quaternary Climate Change*, BSIP Lucknow, December 2014 (Abstract: 18).
- Bera SK & Tripathi S Pollen content in yellow rain: a case study from Lucknow environ during 2014. *Nat. Conf. Quaternary Climate Change*, BSIP Lucknow, December 2014 (Abstract: 19).
- Bhattacharyya A, Ranhotra PS & Shekhar M Vegetational and climatic changes based on multiproxy data from Dokriani Valley, Garhwal Himalaya. *Nat. Conf. Quaternary Climate Change*, BSIP Lucknow, December 2014 (Abstract: 21).
- Bhattacharyya A, Stoffel M, Shekhar M, Canovas JAB & Trappman D – Dendrogeomorphic perspective of the Himalayas – a case study in dating geohazards in Kullu Valley, Himachal Pradesh. *Nat. Conf. Quaternary Climate Change*, BSIP Lucknow, December 2014 (Abstract: 20).
- Bhowmik N & Neelam Das On some new dispersed megaspores from the Triassic of Nidpur, Madhya Pradesh, India. *84<sup>th</sup> Ann. Sess. Nat. Acad. Sci.*, Jodhpur, November 2014 (Abstract: 73).
- Biswas O, Mukherjee B, Ghosh R & Bera S Grass phytolith assemblages along the tropical-temperate elevation gradient of the Darjeeling Himalaya and their implications in climate reconstruction. *Nat. Conf. Quaternary Climate Change*, BSIP Lucknow, December 2014 (Abstract: 25).
- Chakraborty A & Ghosh AK Algal diversity of the Neogene sediments from Neil Island, Andaman and Nicobar. *Nat. Sem. Contemporary Progress in Plant Sci.*, Burdwan, March 2015 (Abstract: 8-9).
- Chauhan MS, Kumar K, Sharma A, Saxena A, Nautiyal CM & Trivedi A – Early Holocene vegetation shifts and climate change in southern Madhya Pradesh, India, based on multiproxy records. *Nat. Conf. Quaternary Climate Change*, BSIP Lucknow, December 2014 (Abstract: 31).

- Chauhan MS, Sharma A, Trivedi A & Nautiyal CM Pollen evidence of vegetation succession and climatic variability in southern Madhya Pradesh during the last *ca*. 6,700 years. *Nat. Conf. Quaternary Climate Change*, BSIP Lucknow, December 2014 (Abstract: 30).
- Chinnappa C & Rajanikanth A Does early angiosperms preferred aquatic habitat? *Tropical Ecol. Congr.*, New Delhi, December 2014 (Abstract: 86).
- Das SK, Ghosh S, Nautiyal CM, Tripathi S, Basumatary SK, Ghosh R, Thakur B, Singh MC & Kushwaha RS – Palaeoclimate reconstruction using lake Loktak sediment: A progress report. *Nat. Conf. Quaternary Climate Change*, BSIP Lucknow, December 2014 (Abstract: 35).
- Farooqui A, Pillai SSK, Shukla SK, Kumar M, Agnihotri D, Tewari R, Pandita SK & Bhat GD – Fresh water sponges and pinnate diatoms of Lower Karewas, Kashmir: A climato- stratigraphic review. Nat. Conf. Quaternary Climate Change, BSIP Lucknow, December 2014 (Abstract: 40).
- Farooqui A & Srivastava J Fluctuations in relative sea level and mangroves in the Coleroon estuary since ~4.6 ka: A palynological study. *Nat. Conf. Quaternary Climate Change*, BSIP Lucknow, December 2014 (Abstract: 39).
- Gaire NP, Koirala M, Bhuju DR & Shah SK Treeline dynamics with environmental change in Nepal Himalaya. Nat. Conf. Quaternary Climate Change, BSIP Lucknow, December 2014 (Abstract: 43).
- Gautam S, Chauhan MS & Ram-Awatar Palaeovegetation and palaeoenvironment around Birsinghpur Pali, Umaria District, Madhya Pradesh during the late Quaternary Period. *Nat. Conf. Quaternary Climate Change*, BSIP Lucknow, December 2014 (Abstract: 46).
- Ghosh R, Bera S, Sarkar A, Paruya DK, Yao Yi-Feng & Li Cheng-Sen – Monsoonal variability in the Darjeeling foothills region, eastern Himalayas: Reconstruction of a ~50 ka history. *Nat. Conf. Quaternary Climate Change*, BSIP Lucknow, December 2014 (Abstract: 47).
- Govil P, Mazumder A, Asthana R, Tiwari A, Mishra R & Ravindra R – Multiproxy evidence of Holocene climate variability from the lake sediment core in Schirmacher Oasis region, East Antarctica. *Expert*



*Meet & Conf. Climate Change Envir. Sustain.,* Lucknow, September 2014 (Abstract: 56).

- Govil P, Mazumder A & Singh DS Palaeoenvironmental changes during Holocene evidenced from a subglacial lake in Schirmacher Oasis, East Antarctica. *Nat. Conf. Quaternary Climate Change*, BSIP Lucknow, December 2014 (Abstract: 49).
- Jha N & Misra S Late Permian (=Raniganj) and Early Triassic (=Panchet) palynoflora from Chintalapudi area, Godavari Graben, South India and its palaeoenvironmental implications. *Nat. Conf. Sediment. Stratigr. & XXXI Conv. Indian Assoc. Sedimentol.*, Pune, November 2014 (Abstract: 33).
- Khandelwal A & Pandey S Chilka Lake: An overview of mangrove vegetation in late Quaternary Period. *Nat. Conf. Quaternary Climate Change*, BSIP Lucknow, December 2014 (Abstract: 58).
- Kothyari GC, Rastogi BK, Morthekai M & Dumka RK Active faulting and OSL chronology of Quaternary landforms around Gedi Fault, Eastern Kachchh, India. *Nat. Conf. Quaternary Climate Change*, BSIP Lucknow, December 2014 (Abstract: 61).
- Mandaokar BD Reappraisal of paleofloristic changes during the Tertiary/Quaternary in Tripura, Northeastern India. *Nat. Conf. Quaternary Climate Change*, BSIP Lucknow, December 2014 (Abstract: 71).
- Mehrotra N, Bhattacharyya A, Shah SK & Basavaiah N
  Late Holocene variations in climate vis-à-vis vegetation around Zemu glacier in north Sikkim, Eastern Himalaya. *Nat. Conf. Quaternary Climate Change*, BSIP Lucknow, December 2014 (Abstract: 73).
- Mehrotra N, Bhattacharyya A, Shah SK & Basavaiah N
   Reconstruction of the Holocene climate vis-à-vis vegetation changes in south Tripura based on multiproxy records. *Expert Meet & Conf. Climate Change Envir. Sustain.*, Lucknow, September 2014 (Abstract: 51).
- Mishra K, Bajpai R & Kar R Surface pollen derived vegetation reconstruction around Chorabari Glacier, Kedarnath, Uttarakhand. *Expert Meet & Conf. Climate Change Envir. Sustain.*, Lucknow, September 2014 (Abstract: 44).
- Misra KG & Yadav RR Long-term precipitation variability over Kumaon Himalaya and its implications on agriculture. 5<sup>th</sup> Nat. Conf. Climate

Change, IIT Delhi, December 2014.

- Misra KG, Yadav RR, Kotlia BS & Yadava AK Premonsoon precipitation variation in Kumaon Himalaya and its association with agricultural food productivity. *Nat. Conf. Quaternary Climate Change*, BSIP Lucknow, December 2014 (Abstract: 75).
- Morthekai M IRSL dating of feldspars: Recent developments and further possibilities. *Nat. Conf. Quaternary Climate Change*, BSIP Lucknow, December 2014 (Abstract: 79).
- Nag D & Phartiyal B Palaeolake sediments as archive for geomorphological and Quaternary palaeoclimate studies along the Indus River Valley. *Nat. Conf. Quaternary Climate Change*, BSIP Lucknow, December 2014 (Abstract: 80-81).
- Pandey S Jalvayu parivartan ka sadabhar paristhiki (mangrove ecosystem) tantra pr prabhav- Sundarban chetra ek udharan. *Nat. Hindi Scientific Sem.*, Pune, July 2014.
- Pandey S Modern pollen deposits and their relationship to vegetation from Lothian Island, Sundarbans, West Bengal. *Nat. Conf. Quaternary Climate Change*, BSIP Lucknow, December 2014 (Abstract: 86).
- Pandey U & Shah SK Tree-ring analysis from Kashmir Valley: Its present status and future perspectives. *Nat. Conf. Quaternary Climate Change*, BSIP Lucknow, December 2014 (Abstract: 87).
- Phartiyal B Landscape evolution and climatic variations during Holocene in the Schirmacher Oasis, East Antarctica. *Expert Meet & Conf. Climate Change Envir. Sustain.*, Lucknow, September 2014 (Abstract: 22).
- Phartiyal B, Singh R, Nag D & Sharma A Sedimentary record of the climate-tectonic interplay during last 48 ka in Ladakh (NW Himalayas). *Nat. Conf. Quaternary Climate Change*, BSIP Lucknow, December 2014 (Abstract: 89).
- Pokharia AK Human adaptation and plant use in Coastal Western India during 5000 to 3700 years ago. *Nat. Conf. Quaternary Climate Change*, BSIP Lucknow, December 2014 (Abstract: 90).
- Quamar MF & Bera SK An overview on the comparative study of modern palynoassemblages of the natural pollen trapping media from south-western Madhya Pradesh and Chhattisgarh, central India.



*Nat. Conf. Sediment. Stratigr. & XXXI Conv. Indian Assoc. Sedimentol.*, Pune, November 2014 (Abstract: 111).

- Quamar MF & Bera SK Pollen analysis of tree bark samples from Manendragarh Forest Range of Koriya district, Chhattisgarh (India). *Tropical Ecol. Congr.*, JNU New Delhi, December 2014 (Abstract: 46).
- Quamar MF & Bera SK Vegetation and climate change during mid and late Holocene in northern Chhattisgarh (central India) inferred from pollen records. *Nat. Conf. Quaternary Climate Change*, BSIP Lucknow, December 2014 (Abstract: 93).
- Raj R, Chamyal LS, Juyal N, Phartiyal B, Ali SN & Thakur B Palaeoenvironment and palaeoclimatic conditions in the piedmont zone of Vatrak River Basin, western India. *Nat. Conf. Quaternary Climate Change*, BSIP Lucknow, December 2014 (Abstract: 95).
- Ranhotra PS Late Holocene biome changes and monsoon shifts over centra Asia: A review. *Expert Meet & Conf. Climate Change Envir. Sustain.*, Lucknow, September 2014 (Abstract: 55-56).
- Ranhotra PS, Bhattacharyya A & Shekhar M Holocene climate and glacier extent within Gangotri valley, Garhwal Himalaya: A review. *Nat. Conf. Himalayan Glaciol.*, Shimla, October 2014.
- Ranjana, Farooqui A, Shukla SK & Dinkar GK Heavy metal distribution in surface sediments of the Krishna River mouth, east coast, India. *Nat. Conf. Quaternary Climate Change*, BSIP Lucknow, December 2014 (Abstract: 96).
- Saxena A, Trivedi A & Chauhan MS Pollen rain vis-àvis vegetation relationship in Kikar Tal (Lake), Rae Bareli District, Uttar Pradesh. *Expert Meet & Conf. Climate Change Envir. Sustain.*, Lucknow, September 2014 (Abstract: 16).
- Saxena A, Trivedi A, Chauhan MS, Kumar K & Nautiyal CM – Pollen based vegetation and climate change records deduced from the lacustrine sediments of Kikar Tal (Lake), Central Ganga Plain, India. *Nat. Conf. Quaternary Climate Change*, BSIP Lucknow, December 2014 (Abstract: 105).
- Shah SK, Thapa UK, Bhuju DR & Gaire NP Spring temperatures reconstruction from far-western Nepal Himalaya using *Picea smithiana* tree-ring data and its tele-connection with sst index of Equatorial Pacific. *Nat. Conf. Quaternary Climate*

*Change*, BSIP Lucknow, December 2014 (Abstract: 107).

- Sharma A, Chauhan MS & Farooqui S Preliminary study on climatic variability record of last ~7000 years deduced through multiproxy study from southern Madhya Pradesh. *Nat. Conf. Quaternary Climate Change*, BSIP Lucknow, December 2014 (Abstract: 108).
- Sharma A & Kumar K Age inversion in Mid-Holocene S-2 surfaces of the Lower Mahi River Basin: implications of neotectonics and relative sea level changes. *Expert Meet & Conf. Climate Change Envir. Sustain.*, Lucknow, September 2014 (Abstract: 17).
- Singh DS & Saxena A Late Quaternary vegetation and climate change in eastern Ganga Plain: Evidences from palynological records. *Nat. Conf. Quaternary Climate Change*, BSIP Lucknow, December 2014 (Abstract: 114).
- Singh R, Phartiyal B & Patil SK Climate variations during the Late Quaternary in the Tangtse Valley, Ladakh, Trans Himalaya. *Nat. Conf. Quaternary Climate Change*, BSIP Lucknow, December 2014 (Abstract: 119-120).
- Singh RS, Chakraborty A & Ghosh AK Diversity of Freshwater diatoms from the late Cretaceous sediments of Medak District, Telangana. *Nat. Sem. Contemporary Progress Plant Sci.*, Burdwan, March 2015 (Abstract: 9-10).
- Srivastava C Current status of palaeo-ethnobotanical investigations at the ancient sites in middle Ganga Plain of Bihar. *Nat. Conf. Quaternary Climate Change*, BSIP Lucknow, December 2014 (Abstract: 129-130).
- Srivastava C, Pokharia AK & Bhuvan Vikram On the botanical findings from excavations at Ahichhatra: A multicultural site in Upper Ganga Plain, Uttar Pradesh. Joint Ann. Conf. IAS, ISPQS & IHCS, Pune, December 2014 (Abstract: 130-131).
- Thakkar MG, Ngangom M & Rai J Jurassic to Quaternary nannofossil assemblages in Trangdi Bet cores of eastern Great Rann of Kachchh: An indicator of Quaternary fluvial system. *Expert Meet* & Conf. Climate Change Envir. Sustain., Lucknow, September 2014 (Abstract: 45).
- Thakur B & Singh DS Morphometric parameters and its implications in Rapti-Gandak interfluves. *Expert*



*Meet & Conf. Climate Change Envir. Sustain.,* Lucknow, September 2014 (Abstract: 22-23).

- Thakur B, Srivastava J, Uddandam P, Manoj MC & Prasad V – Role of sedimentary processes and environmental factors in determining the distribution pattern of marine and terrestrial palynomorphs and diatoms in a tropical coastal wetland. *Nat. Conf. Quaternary Climate Change*, BSIP Lucknow, December 2014 (Abstract: 137).
- Tripathi S & Bera SK Vilambit Chaturthmahakalp se Assom sankatkaari aadrabhoomi mein puravanaspati evam jalvaayu parivartan. *Nat. Hindi Sci. Symp.*, Pune, July 2014.
- Tripathi S & Bera SK Surface pollen assemblages from Barak Valley, Indo-Bangladesh border, an implication for palaeovegetation and past climate in Assam, northeast India. *Nat. Conf. Quaternary Climate Change*, BSIP Lucknow, December 2014 (Abstract: 139).
- Trivedi A, Mishra A & Yadav SK Palynological census data from surface samples of Dunagiri Glacier, Garhwal Hiamalaya and implication in inferring the past vegetation and climate change. *Expert Meet* & *Conf. Climate Change Envir. Sustain.*, Lucknow, September 2014 (Abstract: 15).
- Trivedi A, Saxena A & Chauhan MS Study on pollen vegetation relationship in Sevan Tal area, Rae Bareli District, Uttar Pradesh and its implication in inferring the past vegetation and climate change. *Expert Meet*

& Conf. Climate Change Envir. Sustain., Lucknow, September 2014 (Abstract: 14-15).

- Trivedi A, Saxena A, Chauhan MS, Sharma A, Nautiyal CM & Tiwari DP – Vegetation, climate change and human habitation since Last Glacial Maximum in Central Ganga Plain, based on multiproxy records from Lashoda Tal Raebareli District, Uttar Pradesh, India. Nat. Conf. Quaternary Climate Change, BSIP Lucknow, December 2014 (Abstract: 140).
- Uddandam P, Prasad V, Rai J & Joshi H Morphological variability in protoperidinoid dinoflagellate cysts: A case study from the Bay of Bengal. *Nat. Conf. Quaternary Climate Change*, BSIP Lucknow, December 2014 (Abstract: 141).
- Vijay Sathe, Chauhan MS, Pokharia AK & Kulkarni K Fauna, vegetation and ecology of the Manjra Valley, District Latur, Maharashtra. *Nat. Conf. Quaternary Climate Change*, BSIP Lucknow, December 2014 (Abstract: 104).
- Yadav RR, Yadava AK, Misra KG & Kotlia BS Premonsoon drought variability in Kumaon region of Uttarakhand and Rabi crop productivity. *Expert Meet & Conf. Climate Change Envir. Sustain.*, Lucknow, September 2014 (Abstract: 74).
- Yadav SK, Kumar V, Trivedi A & Mishra A Studies on pollen deposition pattern and geomorphological setup in Dunagiri Glacier Valley, Garhawal Himalaya. Nat. Conf. Quaternary Climate Change, BSIP Lucknow, December 2014 (Abstract: 144).



Poster session during Conferences on Quaternary Climate Change (left) and on Gondwana Evolution (right) organised during December 2014 and February 2015, respectively



# **Deputation to Conferences/Seminars/Workshops**

# Abroad

- C.M. Nautiyal participated in the *IX International Public* Forum Dialogue on Atomic Energy, LLC, Security held at Moscow, Russia during April 09-11, 2014.
- Anupam Sharma participated in the 33<sup>rd</sup> VM Goldschmidt International Conference (Goldschmidt-2014) held at Sacramento (California), USA during June 08-13, 2014.
- C.M. Nautiyal participated in the *VI International Forum ATOMEXPO 2014* held at Moscow, Russia during June 09-11, 2014.
- Anjum Farooqui participated in the 3<sup>rd</sup> International Conference on Biodiversity and Sustainable Energy Development (Biodiversity-2014) held at Valencia, Spain during June 23-27, 2014.
- P. Morthekai participated in the 14<sup>th</sup> International Conference on Luminescence and ESR Dating held at McGill University, Quebec (Montreal), Canada during July 07-11, 2014.
- R.C. Mehrotra participated in the *International Conference on Plant Culture and Environment* held at Jinan, China during August 19-22, 2014.
- M.C. Manoj participated in *XXXIII SCAR Open Science Conference-2014* held at Auckland, New Zealand in August 2014.
- Sunil Bajpai, Jyotsana Rai & Neeru Prakash participated in the 2<sup>nd</sup> International Conference of IGCP-608: Symposium on Land Ocean Linkages and Biotic Evolution during the Cretaceous: Contribution from Asia and western Pacific held at Waseda University of Tokyo, Japan during September 04-10, 2014.
- JR and NP also participated in the post-symposium field excursion and visited Cretaceous forearc basin's siliciclastic successions along the Pacific Coast, central Japan: Choshi, Nakaminato and Futaba Groups along with geosites, geoparks and museums. Besides, Iwaki coal and fossil museum are also visited. Many kinds of Mesozoic and Cenozoic fossils have been sophisticatedly exhibited. Some Cretaceous huge ammonite, dinosaur, pterosaurid, turtle, pliosaurid and shark teeth as well as Cenozoic mammals, whales, elephants and fin footed penguins are displayed. Coal mine is very well-excavated and

exhibited, showing history and development of excavation of coal deposits in mines. The main building of Iwaki Ammonite Centre is founded over inclined bedding surface to observe ammonite shell bed and associated fossils. Here large sized ammonites are quite apparently visible.

- Rajni Tewari participated in the 2014 Annual Convention of the International Association for Gondwana Research & 11<sup>th</sup> International Conference on Gondwana to Asia held at China University of Geosciences, Beijing during September 19-24, 2014.
- C.M. Nautiyal participated in the *Atomex Asia 2014* held at Ho Chi Minh, Vietnam during November 19-20, 2014.
- P.S. Ranhotra participated in the *IGBP-PAGES Land Cover 6K Launching Workshop* held at LOCEAN, University Pierre et Marie Curie, Paris, France during February 18-20, 2015.
- R.R. Yadav participated in the 4<sup>th</sup> Asian Dendrochronological Association Conference on Climate Change and Tree-ring held at Kathmandu, Nepal during March 09-12, 2015.

# In India

- Ruby Ghosh, Anju Saxena & Shailesh Agrawal participated in the *Brainstorming Session on Paleoclimate Records from Ganga Plain* held at Wadia Institute of Himalayan Geology, Dehradun during April 03-04, 2014.
- Ruby Ghosh participated in the *Workshop on Hands-on Training on Palaeobotanical and Palynological Techniques* held at University of Calcutta, Kolkata during April 21-28, 2014.
- Shilpa Pandey & Swati Tripathi participated in the National Hindi Science Symposium on Climate Change, Monsoon Variability and Prediction: Scientific Approach held at Indian Institute of Tropical Meteorology, Pune during July 30-31, 2014.
- C.M. Nautiyal participated in the *Rashtriya Hindi Vigyan* Sammelan held at AB Vajpayee Hindi Vishvavidyalay, Bhopal during August 01-02, 2014.
- Vandana Prasad participated in the *Workshop on Molecular Phylogenetics-2014* held at the Centre for Ecological Sciences, IISC, Bangalore during August 01-05, 2014.



- A. Rajanikanth participated in the 7<sup>th</sup> International Conference on Geoscience Education held at University of Hyderabad, Hyderabad during September 05-09, 2014.
- Rajni Tewari, Anupam Sharma, Binita Phartiyal, Ratan Kar, Pawan Govil, Biswajeet Thakur, P.S. Ranhotra, Anjali Trivedi, Shailesh Agrawal, S.N. Ali, Nivedita Mehrotra, A.K. Yadava & Kriti Mishra participated in the Expert Meet and *Conference on Climate Change and Environmental Sustainability: Geological records from Poles to Tropics* held at Centre of Advanced study in Geology, University of Lucknow, Lucknow during September 09-10, 2014.
- B.D. Singh participated in the 66<sup>th</sup> ICCP (International Committee for Coal and Organic Petrology) Annual Meeting & International Symposium on Application of Organic Petrography for Power and Steel Industries– our preparedness for facing the challenges in coming decades held at Science City, Kolkata during September 20-25, 2014.
- Anupam Sharma participated in the *Inorganic* Mass Spectrometry Meeting-2014 (IOMS) held at Hotel Rajsthali, Jaipur during September 24-26, 2014.
- R.P. Mathews & V.P. Singh participated in the *ICCP* International Symposium on Application of Organic Petrography for Power and Steel Industries- our preparedness for facing the challenges in coming decades held at Science City, Kolkata on September 25, 2014.
- Chanchala Srivastava participated in the *Joint Annual Conference of IAS, ISPQS and IHCS* held at Deccan College Post-Graduate and Research Institute, Pune during October 06-09, 2014.
- Arindam Chakraborty participated in the *Indo-European Workshop III: Coastal Zone Management and its impact on Society* held at Abad Turtle Beach Resort, Kerala during October 06-09, 2014.
- Vandana Prasad participated in the INQUA-HABCOM Workshop on Palaeoanthropological Perspectives on Plant Communities in South Asia held at French Institute of Pondicherry, Pondicherry during October 27-November 02, 2014.
- P.S. Ranhotra participated in the *National Conference* on *Himalayan Glaciology*, organized by SERB-DST New Delhi and SCSTE Shimla and held at Shimla during October 30-31, 2014.

- Neelam participated in the *National Conference on Desert Sciences– Opportunities and Challenges* in 84<sup>th</sup> Annual Session of the National Academy of Science held at Jai Narain Vyas University, Jodhpur during November 04-06, 2014.
- M.F. Quamar & Shreya Misra participated in the *National Conference on Sedimentation and Stratigraphy* and *XXXI Convention of Indian Association of Sedimentologists* held at the Department of Geology, Savitribai Phule Pune University, Pune during November 12-14, 2014.
- M.F. Quamar & Chinnappa Chopparapu participated in the *Tropical Ecology Congress-2014: Tropical Ecosystems in a Changing World* held at the School of Environmental Sciences, JNU, New Delhi during December 10-12, 2014.
- Scientists & Research Scholars working on Quaternary aspects participated in the *National Conference on Quaternary Climate Change: New Approaches and Emerging Challenges* held at BSIP, Lucknow during December 15-16, 2014.
- R.R. Yadav & K.G. Misra participated in the 5<sup>th</sup> National Conference on Climate Change organized by Indian Climate Research Network (ICRN) held at Indian Institute of Technology, Delhi during December 19-20, 2014.
- Vandana Prasad participated in the Seminar on Reconciliation of Marine and Terrestrial Records of Summer Monsoon Variability during the Holocene held at National Institute of Oceanography, Goa during December 19-21, 2014.
- Scientists & Research Scholars working on Gondwana aspects participated in the International Conference on Current Perspectives and Emerging Issues in Gondwana Evolution held at BSIP, Lucknow during February 19-20, 2015.
- Ruby Ghosh, Swati Tripathi & M.F. Quamar participated in the 5<sup>th</sup> International Conference on Plants and Environmental Pollution (ICPEP-5) held at National Botanical Research Institute, Lucknow during February 24-27, 2015.
- A.K. Ghosh, Ratan Kar & Arindam Chakraborty participated in the *National Seminar on Contemporary Progress in Plant Sciences* held at Centre of Advanced Study (UGC) Department of Botany, University of Burdwan, Burdwan during March 20-21, 2015.



# Training/Study Visits

# Abroad

- P.S. Ranhotra visited Institute of Botany, Chinese Academy of Sciences, Beijing (China) under CAS-TWAS post-Doctoral Fellowship for one year (August 26, 2013-August 25, 2014) to carryout research work on 'High resolution climatic studies during Late Quaternary from Tibetan Plateau: A multi proxy approach'.
- Vandana Prasad visited the Steinmann Institute, Bonn University, Germany under Bilateral Exchange of Scientist Programme of Academies of Sciences of India (INSA) and Germany (DFG) during September 01-30, 2014.
- Binita Phartiyal visited the Institute of Tibetan Plateau Research (ITP), Beijing under Bilateral Exchange of Scientist Programme of Academies of Sciences of India (INSA) and Chinese (CAS) during October 09- November 10, 2014.
- R.R. Yadav visited the University of Erlangen, Nurenberg under Bilateral Exchange of Scientist Programme of Academies of Sciences of India (INSA) and Germany (DFG) during November 03-December 02, 2014.
- Rajni Tewari & Deepa Agnihotri visited Germany and Brazil in connection with DST sponsored project on palaeofloristics of Lower Gondwana sediments of India and Brazil with special reference to palaeowild fire. They visited following institutions and universities- i) Museum of Mineralogy & Geology, and Department of Geochronology, Senckenberg Natural History Collections, Dresden; ii) Senckenberg Natural History Museum, Frankfurt Main (Germany); iii) Department of Botany and Palaeobotany, and iv) Natural History Museum Botany & Palaeobotany Section, Centro Universitário UNIVATES, Lajeado, Rio Grando do Sul; v) Museum of Palaeontology, and vi) Department of Palaeontology & Stratigraphy, Institute of Geosciences, Universidade Federal do Rio Grande do Sul (UFRGS), Porto Alegre, Rio Grando do Sul (Brazil).

# In India

S. Nawaz Ali visited PRL, Ahmedabad for sample analysis during March 10-May 05, 2014 and again during June 20-July 20, 2014.

- P. Morthekai visited PRL, Ahmedabad four times for sample analysis during March 18-April 10, 2014; May 25-June 28, 2014; October 25-November 09, 2014; and January 22-February 04, 2015.
- Anupam Sharma visited (~2 weeks) School of Environmental Sciences, JNU, New Delhi for mineralogical and geochemical analyses of samples. The data on some of the samples is recently received and some are under process of analysis.
- Shamim Ahmad attended the National Field Workshop in Ladakh Region to understand the tectonosedimentary frame work of the Ladakh fore arc basin, organised by the Palaeontological Society of India during July 28-August 04, 2014.
- Dhirendra Sharma & Sumit Bisht attended the Workshop on Informatics: National Seminar– E-Content 2014 held at hotel Golden Tulip, Lucknow on September 16, 2014.
- Neerja Jha attended the Subject Expert Committee Meeting for evaluation of project proposals under Women Scientist Scheme of DST held at NGRI, Hyderabad during October 29-30, 2014.
- Debarati Nag visited PRL, Ahmedabad for carrying out OSL dating of the samples during October 27-Decmeber 20, 2014.
- Pawan Govil & P. Morthekai attended the training programme for Radiological Safety Officer (RSO) Level I training '90sr beta source in the OSL lab as per the AERB regulations' hosted by Indian Association for Radiation Protection in collaboration with Radiological Physics and Advisory Division (PRAD) at BARC, Mumbai during December 01-09, 2014.
- Y.P. Singh attended the Conference & Workshop on Biotechnology Trends and Innovation held at M.G. Institute of Management and Technology, Banthara, Lucknow during March 21-22, 2015.
- Uttam Pandey attended the Winter School of Quaternary Geology and Paleoenvironment held at Deccan Collage, Pune during December 08-14, 2014.
- Uttam Pandey attended the Training program 'Role of Remote Sensing and Geographical Information System (GIS) in Natural Resources Management' at Remote Sensing Application Centre, Lucknow during March 23-27, 2015.



# Workshop on Phylogenetic Biology

Across the world, there is a growing interest in biology that is often focused on the areas of biodiversity and genomics. These areas have important applied aspects, and receive much attention in India, where increasing numbers of bright, young biologists are making their mark in rapidly developing fields such as biotechnology and, to a lesser extent, in systematics. However, an important component that is important for both areas, phylogenetics (establishing and understanding the relationships between species) is largely missing from this trend. The need for such 'tree-thinking' in biology is widely recognized and its absence may be compared to an absence of statistics in modern biology.

Phylogenetics is essential for interpreting large amounts of information from different species, such as found in worldwide databases of biodiversity (e.g., GBIF) and DNA sequences (e.g., GenBank). It is critical, for instance, for understanding the exceptionally rich and diversified flora and fauna of India. Millions of years ago, India broke away from Africa, and later became connected to Asia. Because of this, India's biodiversity can only be understood in relation to organisms from regions such as Africa, Eurasia, China and Malaya. Phylogenetic methods are pivotal for a good understanding of the past and, therefore, planning for the future and conservation of biodiversity. However, the paucity of expertise makes this a difficult task at present. The problem is due not to a lack of awareness of the importance of phylogenetics, but rather to limited exposure to the concepts and methods used in this area of biology.

Keeping in background, a three days training programme on *Principles and Practice of Phylogenetic Analysis* making use of different software was conducted by Prof. R. Geeta, Department of Botany, University of Delhi at BSIP during March 02-04, 2015. The workshop was aimed to familiarize participants with the theory and practice of phylogenetics. It commenced with a series of lectures by Prof. Geeta that explained the way to conduct phylogenetic analysis, and described Maximum Parsimony, Neighbour-Joining, Maximum Likelihood and Maximum Posterior Probability methods. In addition, she also provided considerable information on phylogenetic trees and tree thinking, how to build, read and interpret the tree topology, and use trees for character and molecular evolution.

Prof. Geeta also trained the participants for use of software such as PAUP, MESQUITE and MEGA6 conducting basic exercises on how to create a data matrix in fossil studies, followed by their application for various phylogenetic methods. The training programme concluded on a high note, where the participants clearly acquired considerable experience on phylogenetic procedures and their applications in fossil studies. The workshop was coordinated by Dr. Vandana Prasad.





# **Lectures Delivered**

- Status of Knowledge on Vindhyan Supergroup: Unsolved Problems at Regional IGC Cell, Geological Survey of India, Lucknow (May 22, 2014). – delivered by Mukund Sharma
- Origin of Life: Evidences from India Possibilities of Science Film Making at the Regional Science City, Lucknow (February 04, 2015). – delivered by Mukund Sharma
- *Importance of Science for Youth* at the Christian College, Lucknow (February 28, 2015). – delivered by Mukund Sharma
- Palaeofloristics of Weller and Lashly Formations, Allan Hills, central Transantarctic Mountains, South Victoria Land, Antarctica: Gondwanan Correlation with special reference to India and Implications in Palaeoecology and Phytogeography (Invited lecture) in Expert Meet and Conference on Climate Change and Environmental Sustainability, at CAS in Geology, University of Lucknow, Lucknow (September 9, 2014). – delivered by Rajni Tewari
- Story of Chalk: Indian Case Studies (to M.Sc. students) at the Department of Geology, University of Rajasthan, Jaipur (January 02, 2015). – delivered by Jyotsana Rai
- Mangroves: Indicators of Tectonic Activity at Indian Institute of Sciences, Bangalore (November 2014). – delivered by Anjum Farooqui
- Floral Diversity after the end Permian Mass Extinction Event (Lead Lecture) in the National Seminar on Contemporary Progress in Plant Sciences at Department of Botany, University of Burdwan (March 21, 2015). – delivered by A. K. Ghosh
- *The Evolving Perception about Nuclear Energy in India* in the IX International Public forum Dialogue on Atomic Energy, LLC, Security at Moscow (April 11, 2014). – delivered by C.M. Nautiyal
- Hindi mein Vigyan Lekhan in the Rashtriya Hindi Vigyan Sammelan at AB Vajpayee Hindi Vishvavidyalay, Bhopal (August 01, 2014). – delivered by C.M. Nautiyal
- Four Lectures (and 2 sessions) during the District Science Club's Science Journalism Workshops (September 6-8, 2014). – delivered by C.M. Nautiyal
- What, Why and How of Radiocarbon Dating and Applications of Radiocarbon Dating for studies

*in History & Archaeology* at the Department of Ancient History, Archaeology & Culture, Gorakhpur University (September 13, 2014). – delivered by C.M. Nautiyal

- Radiocarbon Dating and Applications at CSIR-National Metallurgical Laboratory, Jamshedpur (October 13-14, 2014). – delivered by C.M. Nautiyal
- Quality Science Education: Ensuring a Sustainable Future for all on World Science Day at Regional Science City, Lucknow (November 10, 2014). – delivered by C.M. Nautiyal
- How old is old: An Introduction to Dating at Sagar Institute of Management and Technology, Barabanki (November 11, 2014). – delivered by C.M. Nautiyal
- Scientific Temperament during ICSE science book launch at Hotel Lineage (November 15, 2014). – delivered by C.M. Nautiyal
- Nuclear Energy: Some Myths & Reality in Atomex Asia-2014 at Ho Chi Minh, Vietnam (November 20, 2014). – delivered by C.M. Nautiyal
- Scientific Dating of Rock Art in National Multidisciplinary Orientation Workshop on Rock Art (by IGNCA & BSIP) at BSIP (December 12, 2014). – delivered by C.M. Nautiyal
- Holistic Education in Workshop on Competence Building
  & Decision Making by Mahila Vidyalaya Degree College, and University of Lucknow (December 13, 2014). – delivered by C.M. Nautiyal
- Four lectures in a programme by MASTEC (under NCSTC, DST scheme) on various aspects of science communication at Manipur University, Imphal (January 10-14, 2015). delivered by C.M. Nautiyal
- Two sessions on *Dating Techniques* in second level Indo-Swiss Capacity Building Workshop at Jawaharlal Nehru University, New Delhi (January 28, 2015). – delivered by C.M. Nautiyal
- Science in Nation building at HAL School, Lucknow (February 28, 2015). delivered by C.M. Nautiyal
- Simplified Presentation of Science: Dilution without Distortion in a Vigyan Prasar programme at Institute of Professional Studies, Allahabad University (March 05, 2015). – delivered by C.M. Nautiyal
- Plant Fossil History through Time at Christian College, Lucknow (November 01, 2014). – delivered by Annamraju Rajanikanth



- Mid-Holocene Climate and Cultural Responses: A case study from Western India in the mini Seminar on Reconciliation of Marine and Terrestrial Records of Summer Monsoon Variability during the Holocene, on the occasion of 80<sup>th</sup> Anniversary General Meeting of INSA, jointly organized by NIO, Goa University, and NCAOR at Goa (December 19-21, 2014). – delivered by Vandana Prasad
- Ladakh- A Witness of Environmental Variations during Late Quaternary (Invited talk) at Geological Survey of India, Lucknow (June 06, 2014). – delivered by Binita Phartiyal
- Quaternary Geomorphic Evolution and Climate during Quaternary in Trans Himalayan Region (Invited talk) at the Institute of Tibetan Plateau Research (ITP), CAS, Beijing, China (October 14, 2014). – delivered by Binita Phartiyal
- *On Archaeobotanical Aspects* (to PGDA students of 1<sup>st</sup> semester) at Institute of Archaeology, Red Fort, Delhi (January 9-11, 2015). delivered by A.K. Pokharia
- Reconstruction of the Quaternary Climate History: Clues from Pollen and Phytolith Records in Brainstorming Session on Paleoclimate Records from Ganga Plain at WIHG Dehradun (April 3-4, 2014). – delivered by Ruby Ghosh
- Phytolith Extraction, Study and Application in Workshop Hands-on Training on Palaeobotanical and Palynological Techniques at Department of Botany, University of Calcutta, Kolkata (April 3-4, 2014). – delivered by Ruby Ghosh (as Resource Person)
- Reconstruction of the Quaternary Climate History: Clues from Pollen and Phytolith Records in Brainstorming Session on Paleoclimate Records from Ganga Plain at WIHG Dehradun (April 3-4, 2014). – delivered by Anju Saxena
- *The Big Realm of Minute Nannofossils* (to M.Sc. students) at the Department of Geology, University of Rajasthan, Jaipur (January 01, 2015). delivered by Abha Singh
- Introduction to Palaeobotany at Navyug Mahila Mahavidyalaya, Lucknow (November 14, 2014). – delivered by Jyoti Srivastava
- Latest Trends in Isotope Geochemistry of Lake Deposits in Brainstorming Session on Paleoclimate Records from Ganga Plain at WIHG Dehradun (April 3-4, 2014). – delivered by Shailesh Agrawal

- Impact Factor vs Impact in Seminar on Educated India-Capable India: Quality Education for all at Lucknow University, Lucknow (17 November 17, 2014). – delivered by Y.P. Singh
- Conservation of Geo-heritage Sites of India with special reference to Andaman & Nicobar Islands at Indo-European Workshop III: Coastal Zone Management and its impact on Society, Abad Turtle Beach Resort, Kerala (October 6, 2014). – delivered by Arindam Chakraborty

# Lectures by Visiting Scientists

New Insight into Cenomanian Biostratigraphy in Bohemian Cretaceous Basin (Czech Republic) based on Palynomorphs, Foraminifers, Calcareous Nannofossils and Macrofauna – delivered by



Dr. Marcela Svobodova, Institute of Geology, Prague, Czech Republic (May 02, 2014).

Elements of Paleomagnetism: Uses in Palaeosciences – delivered by Prof. J.G. Meert, Department of Geological Sciences, University of Florida, USA (November 14, 2014).



- Earth's Atmosphere and Climate
  - *Change Signals* delivered by Dr. Geetha Ramkumar, Space Physics Laboratory, Vikram Sarabhai Space Centre, Indian Space Research Organization, Trivandrum, Kerala (December 01, 2014).
- New Discoveries of the Ediacaran Biota from the Yangtze Gorges, China: A-Wonderful Life, B-Ediacaran Biota – delivered by Prof. Sun Weiguo, Honorary Director, Museum of Nanjing Institute



of Geology and Palaeontology, Nanjing, China (December 03, 2014).

Recent Discoveries of the Ediacaran Fossils from Bhima Basin, South India – delivered by Prof. Sun



Weiguo, Honorary Director, Museum of Nanjing Institute of Geology and Palaeontology, Nanjing, China (December 04, 2014).

Evolution of Wood Anatomical Diversity and its Plant Significance in Systematics and Global Change Research delivered by Prof Pieter Baas, Director of the Rijksherbarium Leiden (National Herbarium of The Netherlands) (December 22, 2014).



- Palaeobotanical Investigations of Biogeographic History delivered by Prof. Steve Manchester. Curator of Palaeobotany, Florida Museum of Natural History, Adjunct Professor, Department of Biology, University of Florida, Gainesville (December 23, 2014).
- Fossil Wood: Recognizing Changes through Time delivered by Prof. Elisabeth Wheeler, Professor Emeritus of the Department of Forest Biomaterials, N.C. State University & Associate of the North Carolina Museum



of Natural Sciences (December 23, 2014).

- A New Approach to Understanding the Fossil Record of Monocot Flowering Plants-delivered by Dr. Selena Y. Smith. Assistant Professor. Earth and Environmental Sciences and Program in the Environment (December 24, 2014).
- Fossil Insects delivered by Prof. David A. Grimaldi, American Museum of Natural History, New York, USA (January 08, 2015).
- Paleolimnological Walk through Holocene Period to understand Water Quantity and Quality on Boreal Lakes in northwest Ontario. delivered by Dr. Moumita Karmakar, Department of Biology, Queen's University, Kingston, Ontario, Canada (January 23, 2015).
- Global Warming from a Palaeontologist's Perspective – delivered by Martin Pickford, Dr. Honorary Affiliate at the National Museum of Natural History, Paris at Sorbonne Universités, Paris, France (March 27, 2015).





Indian Proterozoic Sequences: A Window into the Foundation of Biotic Evolution (4<sup>th</sup> Dr. B.S. Venkatachala Memorial Lecture) – delivered by Dr. V.S. Kale, Adjunct Professor, Department of Earth Sciences, IIT Bombay, Mumbai (January 02, 2015).





*Geobotany and Biogeochemical Prospecting* (1<sup>st</sup> Dr. K.R. Surange Memorial Lecture) – delivered by Prof. M.N.V. Prasad, Department of Plant Sciences, University of Hyderabad, Hyderabad (February 06, 2015).



*Geochemical and Isotopic Composition of Cherts: What can be Inferred and What should be Inferred*? (1<sup>st</sup> Dr. M.N. Bose Memorial Lecture) – delivered by Dr Ramananda Chakrabarti, Centre for Earth Sciences, Indian Institute of Science, Bangalore (March 03, 2015).



Healthy Practices in Finance and Administration and on Water Harvesting (Vigilance Week Lecture) – delivered by Shri Mahendra Modi, IPS, Additional Director General, UP (October 30, 2014).



# Consultancy/Technical Support Rendered

The Radiocarbon Laboratory also served as a national facility for researchers from various organizations and workers across the country for dating materials like sediments, charcoal, shells and other carbonates, etc. under consultancy. Scientists from the following organizations availed of the consultancy services:

Shramjeevi College, Jaipur

University of Pune, Pune

Sri Krishna Kshetra Upadesasales Samithy, Poonithura, Ernakulam

Dept. of Earth Science, IIT Kanpur

Geological Survey of India, Kolkata

Geological Survey of India, Cochin

DSB Campus, Uttarakhand

University of Madras, Chennai

Deccan College of PG Research Institute, Pune

The electron microscopes equipped in SEM unit are being used as a central facility. The facility has also been provided to other institutions in spare times. The unit has provided consultancy in investigating the ultra structural morphology and micro-analysis of samples received from researchers of following organizations/ universities:

Kothiwal Dental College and Research Centre, Moradabad (UP) Sardar Patel P.G. Institute of Dental and Medical Sciences, Lucknow CSIR-Central Institute of Medicinal and Aromatic Plants, Lucknow Lucknow University, Lucknow

Uday Pratap Autonomous College, Varanasi (UP)

Amity University, Lucknow

Babasaheb Bhimrao Ambedkar University, Lucknow

Babu Banarsi Das University, BBD City, Lucknow

Integral University, Lucknow

Chandra Dental College and Hospital, Barabanki (UP)

Rameshwaram Institute of Technology and Management, Lucknow Central Institute for Plastic Engineering and Technology, Lucknow

KGMC Medical University, Lucknow

Agra College, Agra (UP)

Career Post Graduate College of Dental Sciences & Hospital, Lucknow Pranveer Singh Institute of Technology, Kanpur (UP)

D.J. College of Dental Sciences & Research, Ghaziabad (UP)

Christ Church College, Kanpur (UP)

Consultancy services have been provided to Oil India Limited, Jodhpur (Rajasthan) on biostratigraphical studies of sub-surface samples of well Punam-1 (drilled in Bikaner-Nagaur Basin) of NELP VI Block RJ-ONN-2004/2 (under OIL-BSIP contract no. 6108088). The sedimentary successions encountered in the well between 90-1260 m intervals have been studied for palynological constituents of the samples to interpret age and palaeoenvironment, besides demarcation of unconformities/hiatuses. Study was conducted on 50 cutting samples available for biostratigraphic interpretations. – by Sunil Bajpai, Rahul Garg, Mukund Sharma, Madhav Kumar, Jyotsana Rai, Vandana Prasad, Veeru K. Singh, Abha Singh & Neha Aggarwal

Consultancy services have been provided to Geological Survey of India, Jaipur (Rajasthan) on palynological studies of 30 soil samples from 4 bore-holes. – by S.K. Bera, S.K. Basumatary, Anjali Trivedi & Swati Tripathi

In addition, summer training was imparted to a number of students from the various institutions as detailed below:

Rendered palynological training including chemical processing of samples followed by pollen analytical techniques as a part of PhD Thesis for Ms. Seikuti Nohro, Pondicherry University. – by S.K. Bera

Provided scientific assistance in measurements of vitrinite reflectance and observation under fluorescent light on the carbonaceous shale/shale samples of Raniganj Coalfield to Mr. Bodhisatwa Hazra, Ph.D. student of Indian School of Mines University, Dhanbad (in December 2014). – by B.D. Singh & V.P. Singh

- Provided scientific assistance in measurements of vitrinite reflectance and observation under fluorescent light on coal samples of Damodar Basin to Ms. Satabdi Mishra, Ph.D. student, and Mr. Sanki Biswal, M.Tech. student of Indian School of Mines University, Dhanbad (in March 2015). – by B.D. Singh & V.P. Singh
- Rendered summer training on palaeoethnobotanical investigations to Ms. Shubhangi Srivastava, BA (Hons.) student of Department of Anthropology, JNU New Delhi (in May-June 2014). – by Chanchala Srivastava
- Rendered training on Archaeobotany to Dr. Sandhya Misra, post-Doc. Fellow at Archaeology Division, IIT, Gandhinagar (in July 2014). – by Chanchala Srivastava



- Imparted palynological training to two Ph.D. students– Ms. Priyanka Raja from Anna University (Chennai), and Ms. Silpa from JNCAR (Bangalore). – by Anjum Farooqui
- Imparted palynological training to Mr. Vivek, Geologist from Geological Survey of India, Cochin. – by Anjum Farooqui
- Mentored a student– Mr. G. Sandeep (on Summer Intern Fellowship under the combined scheme of three National Science Academies) from the University of Pondicherry (May 01-June 30, 2014). – by C.M. Nautiyal
- Reviewed a book on Technology in Hindi for Hindi Sansthan, Lucknow. by C.M. Nautiyal
- Rendered technical supports to Indian Institute of Technology, Kanpur for their newly established OSL Dating Laboratory (on 09.01.2015 & 13.03.2015). – by P. Morthekai
- Provided scientific assistance in measurement of vitrinite reflectance on coal samples of Damodar Basin to Mr. Piyush Das of ONGC, registered for Ph.D. degree at Indian School of Mines University, Dhanbad (in March & November 2014). – by V.P. Singh



Post-conference field excursion of Conference on Quaternary Climate Change: Experts and participants at Hulaskhera Archaeological Site (Tehsil Mohanlalganj), Lucknow

Post-conference field excursion of International Conference on Gondwana Evolution: Exposure of Parsora Formation (Late Triassic) in Dhaurai Hill near Birsinghpur-Pali (South Rewa Basin), central India





# Recognition

# Sunil Bajpai

Chairperson, Session-4: *Biodiversity during Gondwana Period* in International Conference on current perspective and emerging issues in Gondwana evolution, BSIP Lucknow, February 2015.

## Neerja Jha

Co-Chairperson, Session-4: *Biodiversity during Gondwana Period* in International Conference on current perspective and emerging issues in Gondwana evolution, BSIP Lucknow, February 2015.

#### R.C. Mehrotra & Jyotsana Rai

Awarded jointly "Scientific Output Medal–2014" of BSIP for the best piece of research work done amongst Scientists- E, F and G during the preceding two years (2012 & 2013).



#### Jyotsana Rai

- Chairperson of part Session 4: *Biotic evolution: Asian* and Western Pacific fauna and flora II – Microflora in 2<sup>nd</sup> IGCP 608 Symposium– Land-Ocean linkages and biotic evolution during the Cretaceous: Contributions from Asia and Western Pacific, Waseda, Japan, September 2014.
- Mukund Sharma, Neha Aggarwal, V.K. Singh, Rahul Garg, Madhav Kumar, Jyotsana Rai, Vandana Prasad & Abha Singh
- Received "First Prize for the Best Poster Presentation" of the paper displayed in the International Conference on Current Perspectives and Emerging Issues in Gondwana Evolution, BSIP Lucknow, February 2015.

# Mukund Sharma, Bandana Dimri, Madhav Kumar & Ram Awatar

Received "Third Prize for the Best Poster Presentation" of the paper displayed in the *International* 

Conference on Current Perspectives and Emerging Issues in Gondwana Evolution, BSIP Lucknow, February 2015.

#### K.J. Singh

Co-Chairperson, Session-1: Gondwana assembly and fragmentation in International Conference on current perspective and emerging issues in Gondwana evolution, BSIP Lucknow, February 2015.

#### Rajni Tewari

- Chairperson, 2014 Convention and 11<sup>th</sup> International Conference on Gondwana to Asia, China University of Geosciences Beijing, China, September 2014.
- Co-Chairperson, Session 2: Gondwana climate, sedimentation patterns and palaeoenvironments in International Conference on current perspective and emerging issues in Gondwana evolution, BSIP Lucknow, February 2015.

#### Rajni Tewari & Saurabh Gautam

Received "Second Prize for the Best Poster Presentation" of the paper displayed in the International Conference on Current Perspectives and Emerging Issues in Gondwana Evolution, BSIP Lucknow, February 2015.

#### Rajni Tewari & Deepa Agnihotri

Received "Consolation Prize for the Best Poster Presentation" of the paper displayed in the International Conference on Current Perspectives and Emerging Issues in Gondwana Evolution, BSIP Lucknow, February 2015.

# B.D. Singh, Alpana Singh, Anju Saxena, Neerja Jha & R.P. Mathews

Received "Consolation Prize for the Best Poster Presentation" of the paper displayed in the International Conference on Current Perspectives and Emerging Issues in Gondwana Evolution, BSIP Lucknow, February 2015.

#### A. Rajanikanth & C. Chinnappa

Received "Consolation Prize for the Best Poster Presentation" of the paper displayed in the International Conference on Current Perspectives and Emerging Issues in Gondwana Evolution, BSIP Lucknow, February 2015.



# O.S. Sarate

Felicitated by the Director, Institute of Science, Nagpur (Maharashtra) for significant research work which has lead to the discovery of over 3,000 MT of coal reserves in Andhra Pradesh.



Felicitated by the Principal Dr. D.K. Burghate, Shivaji Science College, Nagpur for significant research contributions.

# Rashmi Srivastava

Established the collaborative research programme with National Science Foundation of USA with Prof. Steve Manchester, Prof. E. Wheeler, Dr. Selena Smith of USA, and Prof. Pieter Baas of Netherlands.

# Anjum Farooqui & Anupam Sharma

Awarded jointly "Team Medal–2014" for excelling to inculcate team spirit and collaborative integrated work within the Institute or in collaboration with other institution during the preceding two years (2012 & 2013).



#### Anjum Farooqui, Jyoti Srivastava & Ranjana

Received "Paper of the Month Award– May-June 2014" of BSIP for the paper entitled 'Palynological record of tropical rain forest vegetation and sea level fluctuations since 140 ka from sediment core, southeastern Arabian Sea' published in *P3*, volume 411.

# A.K. Ghosh

Nominated and Elected Member of the National Academy of Sciences, India.

## A.K. Ghosh, Reshmi Chatterjee & Ratan Kar

Received "Paper of the Month Award– November 2014" of BSIP for the paper entitled 'Dwarfism and Lilliput effect: A case study on the *Glossopteris* from the late Permian and early Triassic of India' published in *Current Science*, volume 107(10).

# C.M. Nautiyal

- Chaired a Session of National Conference on *Hindi mein Vigyan Lekhan* held at AB Vajpayee Hindi Vishvavidyalay, Bhopal in August 2014.
- Chaired a Session in the Valedictory Session of the INSPIRE programme at Sagar Institute of Technology and Management on November 11, 2014.
- Received "Prabhashree Samman" from Prabhashree Samiti, Devgarh, Sonbhadra, presented by the Hon. Governor of Uttar Pradesh (on March 13, 2015)



- C.M. Nautiyal, T.K. Mandal, V.K. Singh, R.C. Mishra, D.K. Pal & J. Baskaran
- Awarded jointly "External Budgetary Resource Medal– 2014" for obtaining external budgetary resources for the Institute (through consultancy services on C14 Dating) during the preceding two years (2012 & 2013).





## Vandana Prasad

- Nominated as 'guide' for Summer Research Fellowship Programme (Inspire/Kvyp)-2014, jointly sponsored by the three National Science Academies of the country.
- Selected as 'resource person' for *Use of Phytoliths in Archeological studies* in INQUA-HABCOM Workshop on Palaeoanthropological perspectives on plant communities in south Asia, jointly organized by the Sharma Centre for Heritage Education and French Institute of Pondicherry and hosted at French Institute of Pondicherry (October 27-November 02, 2014.

# Vandana Prasad & Gaurav Srivastava

Awarded jointly "Diamond Jubilee Medal-2014" of BSIP for publishing the papers in high quality refereed journals during the preceding two years (2012 & 2013).



Binita Phartiyal, Anupam Sharma, Randheer Singh & Debarati Nag

Received "Third Prize for the Best Poster Presentation" for the paper displayed in the *National Conference on Quaternary Climate Change: New Approaches and Emerging Challenges,* BSIP Lucknow, February 2015.

# Puline K. Sabina

Awarded "Post-doctoral Fellowship" to carry our research under Prof. Mary E.C. Bernardes-de-Oliveira at the Sedimentary and Environmental Geology Department, Geosciences Institute, University of Sao Paulo, Brazil.

#### S.K. Shah

Received "Paper of the Month Award– December 2014" of BSIP for the paper entitled 'Spring temperatures in the far-western Nepal Himalaya since AD 1640 reconstructed from *Picea smithiana* tree-ring widths' published in *Climate Dynamics*, doi:10.1007/ s00382-014-2457-1.

# Anjali Trivedi

Received "Best Poster Presentation Award" for the paper displayed in the *Expert Meeting & Conference on Climate Change and Environmental Sustainability: Records from Poles to Tropics*, CAS in Geology, University of Lucknow, September 2014.

# M.F. Quamar & S.K. Bera

Received "Paper of the Month Award– April 2014" of BSIP for the paper entitled 'Surface pollen and its relationship with modern vegetation in tropical deciduous forests of southwestern Madhya Pradesh, India: A review' published in *Palynology*, volume 38(1).

# Swati Tripathi, S.K. Basumatary, S.K. Bera & C.M. Nautiyal

Received "Paper of the Month Award– September-October 2014" of BSIP for the paper entitled 'Late Pleistocene palaeoclimate based on vegetation of the Eastern Himalayan foothills in the Indo-Burma Range, India' published in *Palynology*, doi: http://dx.doi.org/10.1080/ 01916122.2014.945665.

#### Swati Tripathi & Shilpa Pandey

Received "Best Poster Presentation Awards" for the papers displayed in the *National Hindi Science Symposium*, IITM Pune, July 2014.

#### Shilpa Pandey

Awarded "Junior Scientist Award-2014" by the National Environment Science Academy, New Delhi in November 2014.

#### M.C. Manoj

Selected as 'SCAR Fellow' in Scientific Committee on Antarctic Research (SCAR) Fellowship award-2014 to carry out research work at Kochi University, Japan on organic geochemistry studies in Southern Ocean sediment cores to study the paleoclimatic variation during the Quaternary.



- Selected to participate as a 'Sedimentologist' in the International Ocean Discovery Program (IODP) Expedition in *JOIDES Resolution* from Singapore to Colombo to carry out research in the Bay of Bengal (January-March 2015).
- Co-Chair, Session Southern Ocean Paleoceanography and Paleoclimatic Modelling in the XXXIII SCAR Open Science Conference-2014, Auckland, New Zealand, August 2014.

# Nivedita Mehrotra, A. Bhattacharyya & S.K. Shah

Received "Paper of the Month Award–July-August 2014" of BSIP for the paper entitled 'Analysis of vegetation and climate change during Late Pleistocene from Ziro Valley, Arunachal Pradesh, Eastern Himalaya region' published in *Quaternary Science Reviews*, volume 101.

#### **Rameshwar Prasad**

Awarded "Efficient Administrative Staff Medal–2014" for discharging services with utmost promptness and efficiency during the preceding two years (2012-2013).



Ajay K. Srivastava & Ram Dheeraj

Awarded jointly "BSIP Employee Medal–2014" for working diligently and efficiently with extra efforts in discharging the duties of the Technical staff (Group I & II).





Dr. S.K. Wadhawan, Director General, GSI interacting on exhibits in BSIP Museum



# **Representation in Committees/Boards**

#### Sunil Bajpai

- Member, Editorial Board, *Journal of the Geological Society of India* (for Fast Track Articles).
- Member, Editorial Board, Current Science.
- Chief Editor, The Palaeobotanist.
- Member, CSIR Research Committee on Earth and Atmospheric Sciences (2011-2014).
- Co-Convener, Organizing Committee, 2<sup>nd</sup> Symposium International Geoscience Programe Project (IGCP-608), Tokyo, Japan (September 2014).
- Convener, Organizing Committee, National Conference on Quaternary Climate Change: New Approaches and Emerging Challenges (BSIP, December 2014).
- Chairperson, Organizing Committee, International Conference on Current Perspectives and Emerging Issues in Gondwana Evolution (BSIP, February 2015).

#### R.R. Yadav

- President, The Palaeobotanical Society, Lucknow.
- Member, Editorial Board, Himalayan Geology.
- Member, Editorial Board, Phytomorphology.

#### Neerja Jha

- Vice-President, The Palaeobotanical Society, Lucknow.
- Transparency Officer, BSIP (under RTI Act-2005).
- Member, Subject Expert Committee, Women Scientist Scheme of DST (Earth & Atmospheric Sciences– 2013-2015).
- Co-Chairperson, Organizing Committee, International Conference on Current Perspectives and Emerging Issues in Gondwana Evolution (BSIP, February 2015).
- Examiner, M.Sc. (Botany), Semester II Practical, Lucknow University.

# M.S. Chauhan

- Councillor, The Palaeobotanical Society, Lucknow.
- Organizing Secretary, National Conference on Quaternary Climate Change: New Approaches and Emerging Challenges (BSIP, December 2014).

## **Mahesh Prasad**

- Treasurer, The Palaeobotanical Society, Lucknow.
- Member, Editorial Board, Geophytology.

## Jyotsana Rai

- Member, Executive Council, Palaeontological Society of India, Lucknow.

### **Mukund Sharma**

- President, The Society of Earth Scientists, Lucknow.
- Voting Member, ICS, Sub-commission on Cryogenian Stratigraphy (2012-17)
- Corresponding Member, ICS, Sub-commission on Ediacaran (2012-17)
- Member, IGCP -587 (2011-14)
- Member, Research Development and Coordination Cell, BSIP.
- Joint Secretary, Executive Council, The Palaeontological Society of India, Lucknow (2013-14).
- Member, Organizing Committee, International Conference on Current Perspectives and Emerging Issues in Gondwana Evolution (BSIP, February 2015).
- Examiner, M. Tech. (Petroleum Geoscience), BHU, Varanasi

# **Alpana Singh**

- Member, Solid Mineral Fuel Sectional Committee– PCD-7.4: Methods of Analysis Subcommittee, Bureau of Indian Standards, New Delhi.
- Alternate Member, Solid Mineral Fuel Sectional Committee– PCD-7.5: Methods for the Petrographic Analysis of Coal, Coke and Lignite, Bureau of Indian Standards.
- Member, Executive Council, Coal Petrological Society of India.
- Councillor, The Palaeobotanical Society, Lucknow.
- Member, Working Committee, 66<sup>th</sup> Annual Meeting and Symposium of International Committee for Coal and Organic Petrology (ICCP-2014), Kolkata.

#### **B.D.** Singh

- Associate Member, International Committee for Coal and Organic Petrology (ICCP).
- Principal Member, Solid Mineral Fuel Sectional Committee- PCD-7.4: Methods of Analysis Subcommittee, Bureau of Indian Standards, New Delhi.
- Member, Executive Council, Coal Petrological Society of India.
- Principal Member, Solid Mineral Fuel Sectional



Committee– PCD-7.5: Methods for the Petrographic Analysis of Coal, Coke and Lignite, Bureau of Indian Standards, New Delhi.

- Member, Research Development and Coordination Cell, BSIP.
- Member, Organizing Committee, 66<sup>th</sup> Annual Meeting and Symposium of International Committee for Coal and Organic Petrology (ICCP-2014), Kolkata.
- Member, Organizing Committee, International Conference on Current Perspectives and Emerging Issues in Gondwana Evolution (BSIP, February 2015).

## **R.S. Singh**

- Secretary, The Palaeobotanical Society, Lucknow.
- Member, Editorial Board, Geophytology.

## Chanchala Srivastava

- Executive Member, Indian Society for Prehistoric and Quaternary Studies, Pune.
- Councillor, The Palaeobotanical Society, Lucknow.
- Member, Organizing Committee, National Conference on Quaternary Climate Change: New Approaches and Emerging Challenges (BSIP, December 2014).

#### Rashmi Srivastava

- Member, Editorial Board, Indian Journal of Scientific Research, Varanasi.

# Rajni Tewari

- Editor, The Palaeobotanist.
- Member, Executive Council, The Palaeontological Society of India, Lucknow.
- Member, National Working Group for IGCP Project-597.
- Organizing Secretary, International Conference on Current Perspectives and Emerging Issues in Gondwana Evolution (BSIP, February 2015).
- Member, Scientific Programme and post-Conference Field Committees, International Conference on Current Perspectives and Emerging Issues in Gondwana Evolution (BSIP, February 2015).

# Anjum Farooqui

- Member, International Geological Correlation Programme (IGCP-495).
- Member, International Council for Biodeterioration of Cultural Properties, Lucknow
- Member, International Society of Applied Geochemists,

Hyderabad

- Member, Organizing Committee, National Conference on Quaternary Climate Change: New Approaches and Emerging Challenges (BSIP, December 2014).

# A.K. Ghosh

- Councillor, The Palaeobotanical Society, Lucknow.
- Vice-President, Boys' Anglo Bengali Inter College, Lucknow.
- Member, Organizing Committee, International Conference on Current Perspectives and Emerging Issues in Gondwana Evolution (BSIP, February 2015).
- Organizing Secretary, post-Conference Field, International Conference on Current Perspectives and Emerging Issues in Gondwana Evolution (BSIP, February 2015).

## **B.D.** Mandaokar

- Joint Secretary, The Palaeobotanical Society of India, Lucknow.

# C.M. Nautiyal

- Coordinator, Rock Art Documentation Committee for Uttar Pradesh (by Indira Gandhi National Centre for the Arts, New Delhi).
- Member of Selection Panel for Awards, Hindi Sansthan, Lucknow.
- Member, Local Advisory Committee, Regional Science City, Lucknow.
- Member, Organizing Committee, Science Expo (RSC-L).
- Advisor, Coordination Committee, National Children's Science Congress, UP.
- Bahya Antarangi, Vigyan Parishad, Allahabad
- Vice-Chairperson and Patron, Bhartiya Bhasha Pratishthapan Rashtriya Parishad (BBPRP), UP.
- Coordinator, Multidisciplinary Orientation Workshop on Rock Art, BSIP (December 11, 2014).
- Member, Screening Committee, National Science Film Festival-2015 (by Vigyan Prasar, Noida).
- Member, Jury, National Science Film Festival-2015 (by Vigyan Prasar, Noida).
- Part of Organizing Committee, *Bhasha Sangoshthi* under the joint auspices of BBPRP and RSC-L (March 22, 2014).

# Neeru Prakash

- Editor, Geophytology.



- Assistant Transparency Officer, BSIP.
- Member, Organizing Committee, International Conference on Current Perspectives and Emerging Issues in Gondwana Evolution (BSIP, February 2015).

#### Vandana Prasad

- Expert Member, DST Fast Track Programme for Young Scientists (Earth Science; 2012-2015).
- Councillor, The Palaeobotanical Society, Lucknow.
- Member, Research Development and Coordination Cell, BSIP.
- Member, Organizing Committee, National Conference on Quaternary Climate Change: New Approaches and Emerging Challenges (BSIP, December 2014).
- Member, Organizing Committee, International Conference on Current Perspectives and Emerging Issues in Gondwana Evolution (BSIP, February 2015).

#### Anupam Sharma

- Member, Organizing Committee, National Conference on Quaternary Climate Change: New Approaches and Emerging Challenges (BSIP, December 2014).
- Convener, post-Conference Field Trip, National Conference on Quaternary Climate Change: New Approaches and Emerging Challenges (BSIP, December 2014).
- Examiner, Ph.D. Thesis, School of Environmental Sciences, JNU, New Delhi.
- Examiner, Ph.D. Thesis, Department of Environmental Sciences, Bundelkhand University, Jhansi (UP).
- External Examiner for upgradation from JRF to SRF, School of Environmental Sciences, JNU, New Delhi.

#### Ratan Kar

- Member, Terrestrial Working Group, International Arctic Science Committee.
- Assistant Editor, The Palaeobotanist.
- Member, Organizing Committee, International Conference on Current Perspectives and Emerging Issues in Gondwana Evolution (BSIP, February 2015).

#### Anju Saxena

- Co-Editor, Editorial Board of an open access journal *Earth Science India*.
- Member, Research Development and Coordination Cell, BSIP.
- Member, Organizing Committee, National Conference on Quaternary Climate Change: New Approaches and

Emerging Challenges (BSIP, December 2014).

- Member, Organizing Committee, International Conference on Current Perspectives and Emerging Issues in Gondwana Evolution (BSIP, February 2015).

#### Vartika Singh

- Scientific Reviewer, International Climate Literacy and Energy Awareness Network, (CLEAN), funded by the National Science Foundation & National Oceanic & Atmospheric Administration, USA.

#### **Biswajeet Thakur**

- Co-editor, Earth Science India Website (an Open Access Journal).
- Member, Organizing Committee, National Conference on Quaternary Climate Change: New Approaches and Emerging Challenges (BSIP, December 2014).

#### Swati Tripathi

- Member, Editorial Board, Journal of Plant Science and Research.
- Member, Organizing Committee, National Conference on Quaternary Climate Change: New Approaches and Emerging Challenges (BSIP, December 2014).

#### Jyoti Srivastava

- Jury Member, Model Display Event in the National Geography Olympiad and Geofest International-2014, City Montessori School, Lucknow.
- S.K. Bera, Binita Phartiyal, A.K. Pokharia, Pawan Govil, S.K. Basumatary, S.K. Shah, P.S. Ranhotra, K.G. Mishra, Anjali Trivedi, Ruby Ghosh, Shilpa Pandey, Kamlesh Kumar, P. Morthekai, Shailesh Agrawal, S.N. Ali, M.F. Quamar & S.K. Shukla
- Members, Organizing Committee, National Conference on Quaternary Climate Change: New Approaches and Emerging Challenges (BSIP, December 2014).

#### K.J. Singh, A. Rajanikanth, S.S.K. Pillai, Deepa Agnihotri, Neha Aggarwal & Neelam

- Members, Organizing Committee, International Conference on Current Perspectives and Emerging Issues in Gondwana Evolution (BSIP, February 2015).

#### P.S. Katiyar

- Chairman, Selection Committee, for the position of Project Staff, CDRI New Campus, Lucknow (July 03, 2014).
- Chairman, Selection Committee, for the position of Project Staff, CDRI New Campus, Lucknow (September 18, 2014).



# Ph.D. Programmes

Name of Ph.D. Scholar	Subject	Date of Award/ Registration	University	Supervisor(s)	Title of Ph.D. Thesis
Mayank Shekhar	Botany	July 2014 Awarded	University of Lucknow, Lucknow	Dr. Amalava Bhattacharyya (BSIP)	Application of multi-proxy tree-ring parameters in the reconstruction of climate vis-à-vis glacial fluctuations from the Eastern Himalaya
Prabha Sharma	Geology	December2014 Awarded	Vikram University, Ujjain	Dr. Alpana Singh (BSIP) Prof. KN Singh	Petrological studies of coals and associated sediments from parts of Lakhanpur Coalfield, Son Valley, Chhattisgarh
Suman Sarkar	Botany	December2014 Awarded	Andhra University, Visakhapattnam	Dr. AK Ghosh (BSIP) Dr. GM Narasimha Rao	Biofacies analysis of Palaeogene and Neogene carbonate sediments of India with special reference to calcareous algae
Anjana Vyas	Geology	August 2008 Submitted	Vikram University, Ujjain	Dr. BD Singh (BSIP) Prof. KN Singh	Petrological evaluation of coals from parts of Bisrampur Coalfield, Son Valley, Chhattisgarh
Sandeep Kumar	Geology	March 2008 Continuing	Kurukshetra University, Kurukshetra	Dr. Alpana Singh (BSIP) Prof. NN Dogra	Palynostratigraphy and petrology of Panandhro lignites, Kutch Basin, Gujarat, India
Nivedita Mehrotra	Geology	September 2011 Continuing	University of Lucknow, Lucknow	Dr. Amalava Bhattacharyya Prof. Munendra Singh	Analysis of Quaternary climate change in north-east India based on multi-proxy data
Meenakshi Hira	Environ- mental Sciences	July 2012 Continuing	Central Univ. of Himachal Pradesh, Dharamshala & JNU, New Delhi	Dr. Anupam Sharma (BSIP) Dr. Anurag Linda & Dr. Sudesh Yadav	Metal characterization of Computers and Mobile phone e-waste and its impact on different soil types
Vikram Partap Singh	Geology	September 2012 Continuing	Banaras Hindu University, Varanasi	Dr. BD Singh (BSIP) Prof. MP Singh	Petrological and Geochemical characterizations of lignite deposits of Saurashtra Basin (Gujarat), India: Implications to economic potential and depositional setting
Akhilesh Kumar Yadava	Botany	September 2012 Continuing	University of Lucknow, Lucknow	Dr. RR Yadav (BSIP) Prof. YK Sharma	Application of tree-ring chronologies to understand climate variability in the western Himalaya, India
Reshmi Chatterjee	Botany	January 2013 Continuing	Andhra University, Visakhapattnam	Dr. AK Ghosh (BSIP) Prof. GM Narasimha Rao	Floral diversity, biostratigraphy and palaeoecology of the Triassic sequences from the South Rewa and Satpura Gondwana basins
Chinnappa Chopparapu	Botany	January 2013 Continuing	Andhra University, Visakhapattnam	Dr. A Rajanikanth (BSIP) Prof. YV Rao	Contribution to plant ecosystem of Early Cretaceous sequences of East Coast, India-Floral diversification and ecological implication
Saurabh Gautam	Botany	February 2013 Continuing	Ravenshaw University, Cuttack	Dr. Rajni Tewari (BSIP) Dr. Shreerup Goswami	Palynostratigraphy of Gondwana sediments in Sohagpur Coalfield, South Rewa Basin, Madhya Pradesh, India
Ruchika Bajpai	Geology	March 2013 Continuing	Banaras Hindu University, Varanasi	Dr. Ratan Kar (BSIP) Prof. AD Singh	Analysis of Climate changes during the Quaternary from glacial sites in India based on multi proxy data
Arindam Chakraborty	Botany	March 2013 Continuing	University of Burdwan, Burdwan	Dr. AK Ghosh (BSIP) Prof. PK Pal	Diversity and palaeoecology of the benthic and planktonic assemblages from the Neogene sequence of Andaman & Nicobar Islands
Bandana Dimri	Geology	March 2013 Continuing	Banaras Hindu University, Varanasi	Dr. Mukund Sharma (BSIP) Prof. RK Srivastava	Genesis of Mesoproterozoic Chert: A case study from the Salkhan Limestone of the Semri Group, Vindhyan Supergroup and its implication on life in extreme conditions



Name of Ph.D. Scholar	Subject	Date of Award/ Registration	University	Supervisor(s)	Title of Ph.D. Thesis
Arun Joshi	Botany	March 2013 Continuing	Garhwal University, Srinagar	Dr. Rajni Tewari (BSIP) Dr. RK Jain	The <i>Glossopteris</i> flora of Manuguru area, Godavari graben: palaeoecological implications, evolutionary perspectives and basinal correlation
Debarati Nag	Geology	March 2013 Continuing	Banaras Hindu University, Varanasi	Dr. Binita Phartiyal (BSIP) Prof. Mallickarjun Joshi	Geomorphology, palaeoclimate and neotectonics during Quaternary Period of the Indus Valley between Leh and Batalik, Ladakh Himalaya
Randheer Singh	Geology	March 2013 Continuing	Banaras Hindu University, Varanasi	Dr. Binita Phartiyal (BSIP) Dr. Bindhyachal Pandey	Geomorphology, Tectonics and Climate during Quaternary Period of the Tangtse Valley Ladakh, NW Himalaya
Surabhi Garg	Geology	September 2013 Continuing	Banaras Hindu University, Varanasi	Dr. Jyotsana Rai (BSIP) Prof. AK Jaitely	Integrated nannofossil-ammonite biostratigraphy of Wagad, Kachchh: palaeonvironmental and palaeobiogeographic implications
Kriti Misra	Geology	September 2013 Continuing	University of Lucknow, Lucknow	Dr. Ratan Kar (BSIP) Prof. Munendra Singh	Holocene Climatic variability around Chora-Bari Glacier (Kedarnath), Western Himalaya, India
Veeru Kant Singh	Geology	September 2013 Continuing	Banaras Hindu University, Varanasi	Dr. Mukund Sharma (BSIP) Prof. RK Srivastava	Biostratigraphy of the Mesoproterozoic Chhattishgarh Basin exposed in the Bargarh District, Odisha, India
Harinam Joshi	Botany	November 2013 Continuing	Kumaun University, Nainital	Dr. Neerja Jha (BSIP) Dr. Yogesh Joshi	Palynology of subsurface Gondwana sediments in Chintalapudi sub-basin, south India, its stratigraphical and palaeoenvironmental implication
Shreya Mishra	Botany	November 2013 Continuing	Kumaun University, Nainital	Dr. Neerja Jha (BSIP) Prof. SS Gahlain	Permian and Triassic palynology, correlation of Gondwana sediments in Ayyanapalli-Sattupalli-Chintalapudi coal belt and its palaeoenvironmental implications
Priyanka Monga	Botany	November 2013 Continuing	Kumaun University, Nainital	Dr. Madhav Kumar (BSIP) Dr. Yogesh Joshi	Palynostratigraphy, palynofacies and depositional environment of Early Tertiary sediments of Cambay Basin, Gujarat
Ranjana	Botany	November 2013 Continuing	Kumaun University, Nainital	Dr. Anjum Farooqui (BSIP) Dr. Yogesh Joshi	Climate induced relative sea level changes and coastal vegetation in Krishna delta, south east coast of India
Premraj Uddandam	Botany	November 2013 Continuing	Kumaun University, Nainital	Dr. Vandana Prasad (BSIP) Prof. Hema Joshi	High resolution palaeoclimatic studies from the western Bay of Bengal
Tarasha Chitkara	Geology	July 2014 Continuing	Kurusketra University, Kurukshetra	Dr. Anupam Sharma (BSIP) Dr. Om Prakash Thakur	Quaternary palaeoclimatic studies using multi-proxy approach around Kurukshetra, Haryana, India,
Nanda Kishore Sahoo	Geology	November 2014 Continuing	Indian School of Mines, Dhanbad	Dr. Sunil Bajpai Dr. Jyotsana Rai (BSIP) Dr. AK Bhaumik	Late Neogene biostratigraphy and climatic changes at Andaman Sea: Planktic foraminiferal and nannoplankton study
Uttam Pandey	Geology	November 2014 Continuing	University of Lucknow, Lucknow	Dr. SK Shah (BSIP) Supervisor (assigned after pre Ph.D. course)	Dendroclimatology of northeastern region of Kashmir Valley








#### Journal— The Palaeobotanist

This year two issues of BSIP's flagship journal *The Palaeobotanist* were published. The first 63(1)



incorporated 9 research papers and 3 reports. The second 63(2) contained 5 research papers. The abstracts of all the research papers were also published in Hindi.

#### **Annual Report**

Bilingual Annual Report of the Institute was published in English and Hindi containing pertinent information



related to research work carried out under different projects during the period April 01, 2013 to March 31, 2014. Besides, research papers published, conference participation, training/deputation, awards/honours, Foundation/Founders' Day celebrations, reports of different units, annual accounts and related aspects with relevant photographs and graphics were included.

#### Abstract Volume & Field Guide

An abstract volume containing thematic abstracts for *National Conference on Quaternary Climate* 

*Change: New Approaches and Emerging Challenges* held during December 15-16, 2014 was published. A fieldguide folder for the said conference was also published.



Another abstract volume for *International Conference on Current Perspectives and Emerging Issues in Gondwana Evolution* held during February 19-20, 2015 was published. Both these conferences were hosted at BSIP. A comprehensive field-guide book for the post-International Conference field trip was also published.



#### Souvenir

A Souvenir volume was published on the occasion of the National Conference on *Quaternary Climate Change* held during December 2014.

#### Miscellaneous

Biographical profiles and abstracts of lectures delivered by eminent speakers on various occassions were printed.



### **Knowledge Resource Centre**

Knowledge Resource Centre (KRC) is committed to provide best information services and support to its users in the era of information sharing and fulfill its mission to disseminate the knowledge. Besides holding an excellent collection of Palaeobotany and its allied subjects, KRC also provides immediate access of articles by subscribing online databases, e-journals and through National Knowledge Resource Consortium (NKRC) of CSIR-DST. Weekly services of 'New Arrivals' having content pages of journals/ books acquired by KRC and 'News Clippings' having scientific contents from newspapers and magazines purchased are regularly being communicated to its users by e-mail. Libsys software supports all in-house operations like cataloguing, circulation, serial control and binding management. The holdings are accessible by OPAC (Online Public Access Catalogue). OPAC is searchable by author, title, accession number, subject and several other fields. The procured new literature is continuously added to the database.

The current holdings of library are as under:

Particulars	Additions during 2014-15	Total
Books in English	78	6,250
Journals	246	16,897
(bound volumes)		
Reprints	1	40,100
Reference Books	3	351
Books in Hindi	67	597
Ph.D. Thesis	-	103
Reports	-	46
Maps & Atlases	-	61
Microfilm/ Fisches	-	294
Compact Disk	-	74

(Working hours 09:30-18.00 Monday-Friday)

Currently the library is receiving 172 journals (103 through subscription and 69 through exchange). There are 172 registered card holders using the library facilities.

#### e-Journals

Web based access of the journals is available over the Institutes' LAN from the following publishers–Elsevier (Science Direct: http://www.sciencedirect.com/), Nature Publishing Group: (Nature: http://www.nature.com/nature/ index.htmal), Oxford University Press (http:// www.oxfordjournals.org/), AAAS Science (<u>http://</u> <u>www.sciencemag.org/</u>), and Taylor and Francis (<u>http://</u> <u>www.tandf.co.uk/journals/</u>).

#### Databases

Scopus (<u>http://www.scopus.com/</u>), Web of Science (<u>http://apps.isiknowledge.com</u>), and Online access of GeoRef database (<u>http://search.proquest.com/science/</u>?accountid=145004).

#### **KRC Facilities**

**KRC resource sharing activities**— The library shares its resources with all important academic/ research institutions in India. As a member of NKRC, the library keeps close contacts with libraries under DST and CSIR.

**Book exhibition**— KRC has conducted book exhibition within the Centre's campus for selection of useful books for the KRC. Book suppliers attended the exhibition with their variety of publications. Scientists enjoyed the exhibition and selected books for the Library.

**Library is for leisure**— Library has a separate section for Hindi and English fiction, classic literature, novels, books on general interest and six daily news papers, etc.

**Institutional repository**— Library has an institutional digital repository available over the web (<u>http://</u>203.190.147.141:8080/pbrep/) and the institute in-house Journal *The Palaeobotanist*, Prof. Sahni's work, Annual Reports, and Institute Special Publications are accessible over it

**Reprographic activity**— KRC has a printer cum photocopy machine, photocopying facility of relevant scientific literature is being extended to institute scientists, as well as to out side scientists on their demand. KRC also has lamination machine to preserve the old and fragile scientific literature.

#### **Exchange Facility**

Institutions on exchange panel with our Journal 35 *The Palaeobotanist* 

Journals received from different institutions on 69 exchange basis

#### Training

KRC is providing 12 months training to two Apprentice trainees for library working.

The following Institutions availed the Library facilities: Department of Geology, Anna University, (Chennai), Department of Botany, Allahabad University (Allahabad), Department of Geography, University of Burdwan (WB), Archaeological Science Centre, IIT Gandhinagar (Gujarat), and Department of Botany, Lucknow University (Lucknow).



### Museum

Museum plays a vital role in popularizing and dissemination of the palaeontological knowledge amongst scholars and the students within the country and abroad. Institute's museum continued to remain an attraction and a large number of visiters viewed museum all through the year. Research materials (plant fossils & rock/sediment samples) were collected from 286 localities spreading in different parts of the country by the scientists working on different projects as well as on various sponsored projects. Type materials of 33 research papers were submitted by the scientists in the repository during this period. Besides, three sets of plant fossils and slides were gifted to various colleges within the country, and fossil specimens were also presented to the distinguished guests as gifts (Mementos) from time to time.



#### **Museum Holdings**

Particulars	Addition during 2014-2015	Total
Type and Figured specimens	176	8,110
Type and figured slides	278	14,709
CDs	30	95

Specimens/samples collected during the field work under various projects:

Project	Specimens (Megafossils)	Samples
Project-1	6	1100
Project-2	255	38
Project-4	143	143
Project-5	2	17
Project-6	225	231
Project-7	-	55
Project-8	79	798
Project-10	-	15
Project-11	31	11
Project-13	10	251

Samples deposited under Sponsored/ Collaborative Projects:

DST Project No. SB/S4/ES-621/2012	26
DST Project No. DST/CCP/PP-2011/G	35
DST Project No. SR/DGH/44/2012	174
DST Project No. SR/FTP/ES-49/2012	3
DST Project No. SR/S4/ES-521/2010 & 6.2	62
DST Project No. SR/FTP/ES-81/2013	278
SB/EMEQ-225/2014	180
IV/BSIP/SA/Collaborative/2014-15/L-1183	9
BSIP/GSI Collaborative Project	73
Collaborative work	82
S&T Visiting Fellowship (for Developing,	183
Non- aligned countries,) under DST	



Specimens / Slides gifted to:

- Smt. Allum Sumangalamma Memorial College for Women, Gandhi Nagar, Bellary (Karnataka)
- Jagdamba Saran Singh Educational Institute, Belsar, Gonda (UP)
- Millenium National School and Junior College, Karvenagar, Pune (Maharashtra)

#### Institutional Visitors

Department of Botany, Gauhati University, Guwahati (Assam) Pratibha Shikhsa Niketan High School, Naraini, Dewa, Barabanki (UP)

National Post Graduate College, Rana Pratap Marg, Lucknow C.L.G. Inter College, Ran Ganj Parwat Pur, Pratapgarh (UP)

- St. John's College, Agra (UP)
- St. Dawarika Parasd P.G. College, Kotwa Mohamad Pur, Akbarpur, Ambedkar Nagar (UP)
- Seth M.R. Jaipuria School, Lucknow
- Department of Botany, Kuvempu University, Shankaraghatta, Shimoga (Karnataka)
- Students of Lucknow University Lucknow
- Delegates of National and International Conference



### **Electronic Data Processing**

National Knowledge Network (NKN) connectivity in the Institute has been commissioned. Internet connection 2 MBPS (1:1) with Radio link facility from Software Technology Park of India, Lucknow is running in the Institute as a backup. Proxy, Mail and DNS servers are successfully running and provide 24 hours internet facility to the Institute staff. E-mail accounts for staff and various Units/Sections have been opened through Google Mail Server on Institute Domain (BSIP.RES.IN). An anti virus program Quick Heal Endpoint Security 6.0 Business has been procured with 150 user license to protect the system from viruses/worms. One colour Laser Printer HP LaserJet Enterprise 500 Color M 551 has been

procured for computer section.

Computer Section is maintaining and updating the Institute's website regularly. Intranet website has also been launched for Institute users and various utility forms are uploaded in PDF and word format. Notices are regularly updated in Intranet Website. Wireless Internet Connectivity is running within the campus. In addition, Payroll, Form16 and pension packages are also modified as per the requirements of the Accounts Section. Computer Section is providing help to the scientists in preparing the multimedia presentations, charts, graphs, lithologs and diagrams for their scientific documentation and publications.

### **Scanning Electron Microscopy**

The SEM unit of Institute is dedicated for providing help in research and developments for observing morphological and structural characterization of the scientist's samples in the range of micro/ nano scale. Scientists of various discipline studied their variety of samples for structural analysis and microphotographs were recorded as required. Besides the Institute work, number of research scholars from various organizations utilize our expertise for study their samples. The rendering consultancy is not only provides the source income but also helps to disperse the scientific knowledge/ publicity of the Institute. The Institute is going to install new SEM machine FESEM -7610F from JEOL India Pvt. Ltd. for the better analysis of the samples, which meet the present requirements of the Institute.

### Section Cutting Workshop

About 525 rock/fossil samples were cut in the Institute workshop, and over 2,325 slides were prepared during the year. In addition, about 275 slices were made and polished. A number of scientists and teachers/students visited the workshop. The visitors were given live demonstration of cutting, grinding, polishing and preparation of thin slides of the fossil material.





### **Distinguished Visitors**

- Shri Ram Naik, Honourable Governor of Uttar Pradesh
- Dr. S.K. Wadhawan, Director General, Geological Survey of India, Kolkata
- Shri Harbans Singh, Director General, Geological Survey of India, Kolkata
- Dr. H.S. Das, Principal Secretary, DST, Govt. of UP and Director General, UPCST
- Dr. S.K. Acharya, Ex-Director General, Geological Survey of India, Kolkata
- Shri I.R. Kirmani, Additional Director General, GSI (Western Region), Jaipur
- Prof. J.G. Meert, Department of Geological Sciences, University of Florida, USA
- Prof. N.J. Butterfield, Department of Earth Sciences, University of Cambridge, UK
- Prof. A.K. Singhvi, Physical Research Laboratory, Ahmedabad
- Dr. Marcela Svobodova, Institute of Geology, Prague, Czech Republic
- Dr. Rajeev Mohan, Director (Offtg.), UP Remote Sensing Agency, Lucknow.
- Dr. Geetha Ramkumar, Vikram Sarabhai Space Centre, ISRO, Trivandrum, Kerala

- Prof. Sun Weiguo, Museum of Nanjing Institute of Geology & Palaeontology, Nanjing, China
- Prof Pieter Baas, National Herbarium Leiden, The Netherlands
- Prof. Steve Manchester, Florida Museum of Natural History, Gainesville, USA
- Prof. Elisabeth Wheeler, N.C. State University & North Carolina Museum of Natural Sciences, USA
- Dr. V.S. Kale, Department of Earth Sciences, IIT Bombay, Mumbai
- Prof. David A. Grimaldi, American Museum of Natural History, New York, USA
- Prof. M.N.V. Prasad, Department of Plant Sciences, University of Hyderabad, Hyderabad
- Dr. Paramjeet Singh, Director, Geological Survey of India, Kolkata
- Prof. David L. Dilcher, Indiana Uiversity, Bloomington, USA
- Prof. Christopher J. Cleal, Natural History Museum, Wales, UK
- Dr. Amita Dubey, Uttar Pradesh Hindi Sansthan, Lucknow
- Dr. Martin Pickford, National Museum of Natural History, Sorbonne University, Paris, France







### Activities in Official Language

The Institute is constantly striving to attain the set target for official language implementation. The Institute participated in the meeting of *Nagar Rajbhasha Kaaryaanvayan Samiti* during the year 2014-15. The Institute was represented in its meeting in Karyaalaya-3 situated in Indian Institute of Sugarcane Research, Lucknow. Newly constituted committee's first meeting was held on December 03, 2014. Scientists and Technical Officers/Employees of the Institute also took active part in science communication in Hindi through various media. These included popular Science Lectures in various institutions/ schools; radio-talks, interactions during exhibitions and popular science articles.

#### **Hindi Month**

Hindi Month (September 01-30, 2014) was celebrated in the Institute. During the Month, 67 staff members participated in a series of competitions including *Spot the Errors, Hindi Typing* (Computer), *Noting* and *Scientific lectures. Kavi Sammelan* was also organized on 30<sup>th</sup> September in which 5 guest-poets, in addition to Institute talents, participated. Prize distribution was held on same day in the main auditorium, in which Hindi books of reputed authors were given away as prizes. The Winners were:

Spot the Error	s : I – Dr. Anju Saxena II – Mr. Rahul Gupta & Mr. P.K. Mishra III – Dr. Deepa Agnihotri Encouragement - Mr. Avinash K.
	Srivastava, Mr. Avanish Kumar, Dr. Abha Singh & Mr. Harinam Joshi
Noting	: I – Mr. Rahul Gupta

II – Mr. V.K. Nigam III – Mr. P. K. Mishra

Encouragement- Ms. Kriti Mishra & Mr. Avanish Kumar

I – Mr. Rahul Gupta
 II – Ms. Anupam Jain
 III – Mr. Raj Kumar
 Encouragement-Mrs. Sudha Kureel



Typing

A view of Hindi Month celebrations



#### Scientific Lecture

Scientific Category	: I – Mr. Harinam Joshi & Mr. Arun Joshi II – Ms. Shreya Mishra
General Category:	I – Dr. Neelam II – Mr. Y.P. Singh III – Ms. Sandhya Singh
Non-Hindi :	I – Mr. J. Baskaran Encouragement-Mrs. Sunita Khanna

#### Hindi Workshop

Hindi Workshops were organized on the following subjects. The Workshops were followed by lively discussions related to the topics of talks and related terminology.

Hindi ki Asmita ka Prashna, and Hindi mein Vijnan Lekhan ke Samasyaen [by Dr. Amita Dubey,



Uttar Pradesh Hindi Sansthan, Lucknow] on June 30, 2014.

Vilambit Chaturthmahakalp se Assom Sankatkaari Aadrabhoomi mein Puravanaspati evam Jalvaayu Parivartan [by Dr. Swati Tripathi, BSIP, Lucknow] on September 01, 2014.

*Nawabi Yug ka Lucknow* [by Shri Ravi Bhatt] on December 04, 2014.

*Sudoor Samvedan: Samaj ke liye* [by Dr. Rajiv Mohan, Director, UP Remote Sensing Application Centre, Lucknow] on February 27, 2015.

#### Miscellaneous

The computers of the Institute with net facility have access to multi-lingual software. The process of making forms bilingual is near completion. Annual Report of the Institute for the year 2013-14 was published in Hindi also. Abstracts of all the research papers in Hindi were also published in the international journal of the Institute *'The Palaeobotanist'*. In adherence to the section 3(3) of the Official Language Act 1963, efforts are continued to improve correspondence in Hindi.

The Quarterly and Half yearly reports to DST and *Nagar Rajbhasha Kaaryaanvayan Samiti*, respectively were prepared and regularly sent. Thus, the Institute continues its efforts towards implementations of the Official Language policy.



A view of prize distribution during Hindi Month



## **Governing Body**

(w.e.f. 11.03.2014 to 10.03.2017)

#### Chairman

Prof. Deepak Pental Former VC, University of Delhi Director (R&A) Centre for Genetic Manipulation of Crop Plants University of Delhi, South Campus, Benito Juarez Road Dhaula Kuan, New Delhi-110 021

#### Members

Secretary (or his nominee) Department of Science and Technology Technology Bhavan, New Mehrauli Road New Delhi-110 016

**Prof. Talat Ahmad** Vice Chancellor Jamia Millia Islamia Central University Jamia Nagar, New Delhi-110 025

Dr. V. Purnachandra Rao Chief Scientist CSIR-National Institute of Oceanography Dona Paula, Goa-403 004

Dr. K.J. Ramesh Scientist-G Ministry of Earth Sciences Prithvi Bhavan, IMD Campus, Lodhi Road New Delhi-110 003

Prof. Sunil Bajpai Director Birbal Sahni Institute of Palaeobotany Lucknow-226 007 Finance Adviser (or his/her nominee) Department of Science and Technology Technology Bhavan, New Mehrauli Road New Delhi-110 016

> Prof. G.V.R. Prasad Department of Earth Sciences University of Delhi Delhi-110 007

**Prof. L.S. Chamyal** Department of Geology M.S. University Fatehganj, Vadodara-390 002

Director General (Ex-Officio Member) Geological Survey of India 27, Jawaharlal Nehru Road Kolkata-700 016

Director (Ex-Officio Member) Botanical Survey of India CGO Complex, 3rd MSO Building, Block F, DF Block, Sector I, Salt Lake City, Kolkata-700 064

Member Secretary

Registrar Birbal Sahni Institute of Palaeobotany Lucknow-226 007





### **Research Advisory Council**

(w.e.f. 23.06.2014 to 22.06.2017)

#### Chairman

#### Prof. S.K. Tandon

MoES Chair Professor Department of Earth Science Indian Institute of Technology, Kanpur-208 016

Member-Convener (Ex-officio) Director Birbal Sahni Institute of Palaeobotany, Lucknow Members

Prof. R. Geeta Department of Botany University of Delhi Delhi-110 007

Prof. G.V.R. Prasad Department of Earth Sciences University of Delhi Delhi-110 007

#### Dr. V.P. Misra Ex-Dy. Director General, GSI 4/490, Vivek Khand Gomti Nagar, Lucknow-226 010

Dr. S.D. Biju School of Environmental Studies University of Delhi Delhi-110 007

#### Shri S.N. Choudhuri

Director (Geology) Geological Survey of India Natural Energy Resources, Mission IIB Bhu-Bijnan Bhavan, DK-6 Salt Lake Sector II, Kolkata-700 091 **Dr. V. Ravikant** Department of Geology & Geophysics Indian Institute of Technology Kharagpur-721 302

> **Prof. N.N. Dogra** Department of Geology Kurukshetra University Kurukshetra-136 119

#### Dr. Suryendu Dutta

Department of Earth Sciences Indian Institute of Technology Bombay Powai, Mumbai-400 076

#### Shri S.K. Srivastava

Chairman & Managing Director Corporate Office, Oil India Limited Plot No. 9, Near Film City, Sector 16A Noida-201 301

#### Member (Ex-officio)

Sr. Deputy Director General In-charge, Northern Region Geological Survey of India GSI Complex, Vasundhara Sector-E, Aliganj, Lucknow-226 020



### **Finance and Building Committee**

(w.e.f. 23.06.2014 to 22.06.2017)

Chairman (Ex-officio)

Prof. Deepak Pental Chairman, Governing Body Birbal Sahni Institute of Palaeobotany

Members

Finance Adviser, DST, New Delhi

Shri B.K. Mishra Finance and Accounts Officer Indian Institute of Toxicology Research M.G. Marg, Lucknow-226 001

Shri V.B. Singh Ex-Chief Engineer (Civil), UPPCL 4/125, Vishal Khand Gomti Nagar, Lucknow-226010

Director Birbal Sahni Institute of Palaeobotany, Lucknow

#### Non-Member Secretary

Registrar Birbal Sahni Institute of Palaeobotany, Lucknow



Independence Day (August 15, 2014)

Republic Day (January 26, 2015)





#### **Director** Prof. Sunil Bajpai

#### Scientists

#### Scientist 'G'

- Dr. (Mrs) Neerja Jha (w.e.f. 01.07.2014)
- Dr. Samir Sarkar (retired w.e.f. 30.04.2014 AN)
- Dr. Ram R. Yadav

#### Scientist 'F'

Dr. Rupendra Babu Dr. Samir K. Bera Dr. Mohan S. Chauhan (retired w.e.f. 31.12.2014 AN) Dr. Madhav Kumar Dr. Rakesh C. Mehrotra Dr. Mahesh Prasad Dr. (Mrs) Jyotsana Rai Dr. Dinesh C. Saini (w.e.f. 01.07.2014, voluntary retirement w.e.f. 30.11.2014 AN) Dr. Omprakash S. Sarate (w.e.f. 01.07.2014) Dr. Mukund Sharma Dr. (Mrs) Alpana Singh Dr. Bhagwan D. Singh Dr. Kamal J. Singh Dr. Rama S. Singh Dr. (Mrs) Chanchala Srivastava (w.e.f. 01.07.2014) Dr. (Mrs) Rashmi Srivastava (w.e.f. 01.07.2014) Dr. (Mrs) Rajni Tewari Scientist 'E'

- Dr. (Mrs) Anjum Farooqui Dr. Amit K. Ghosh Dr. Bhagwan D. Mandaokar Dr. Kindu L. Meena Dr. Chandra M. Nautiyal Dr. (Mrs) Neeru Prakash Dr. (Mrs) Vandana Prasad
- Dr. Annamraju Rajanikanth
- Dr. Anupam Sharma
- Dr. Gyanendra K. Trivedi

#### Scientist 'D'

Dr. Ratan Kar Dr. (Mrs) Binita Phartiyal Dr. Anil K. Pokharia

#### Scientist 'C'

Dr. Sadhan K. Basumatary Dr. (Ms) Ruby Ghosh (w.e.f. 01.01.2015) Dr. Pawan Govil Dr. Abhijit Mazumder Dr. Krishna G. Misra Dr. Srikanta Murthy Dr. S. Suresh K. Pillai Dr. Parminder S. Ranhotra Dr. (Mrs) K. Pauline Sabina Dr. (Mrs) Anju Saxena Dr. Santosh K. Shah Dr. Hukam Singh Dr. (Ms) Vartika Singh Mr. Veeru K. Singh Dr. Biswajeet Thakur Dr. (Mrs) Anjali Trivedi (w.e.f. 01.01.2015) Dr. (Mrs) Poonam Verma (w.e.f. 01.01.2015)

#### Scientist 'B'

Dr. (Mrs) Neha Aggarwal Dr. (Mrs) Deepa Agnihotri Dr. Shailesh Agrawal Dr. Sheikh N. Ali Dr. Arif H. Ansari Dr. Vivesh V. Kapur Dr. Kamlesh Kumar Mr. Manoj M.C. Dr. Runcie P. Mathews Dr. P. Morthekai Dr. (Mrs) Neelam Dr. Santosh K. Pandey Dr. (Mrs) Shilpa Pandey Dr. Mohammad F. Quamar Dr. (Mrs) Anumeha Shukla Dr. Sunil K. Shukla Dr. (Mrs) Abha Singh Dr. Gaurav Srivastava Dr. (Mrs) Jyoti Srivastava Dr. (Mrs) Swati Tripathi

#### **Scientist Emeritus**

Dr. Rahul Garg Dr. Mulagalapalli R. Rao

#### Birbal Sahni Research Associate

Dr. S. Mahesh (tenure completed w.e.f. 27.06.2014 AN)



#### Birbal Sahni Research Scholar

Ms. Reshmi Chatterjee Mr. Chinnappa Chopparapu Ms. Bandana Dimri Ms. Kanupriya Gupta (resigned w.e.f. 21.06.2014 AN) Mr. Arun Joshi Mr. Harinam Joshi Ms. Shreya Mishra Ms. Shreya Mishra Ms. Priyanka Monga Ms. Debrati Nag Ms. Ranjana Mr. D.S. Seetharam (resigned w.e.f. 23.06.2014) Mr. Vikram P. Singh

#### **Technical Personnel**

#### Technical Officer 'D'

Mr. P.S. Katiyar Mrs. Sunita Khanna Mrs. Kavita Kumar (w.e.f. 01.04.2014) Mr. T.K. Mandal Mr. Prem Prakash (retired w.e.f. 31.12.2014 AN) Mr. V.K. Singh Mr. Avinesh K. Srivastava (w.e.f. 01.04.2014)

#### Technical Officer 'C'

Mr. Madhukar Arvind Mrs. Reeta Banerjee Dr. Subodh Kumar Mr. R.L. Mehra Mr. R.C. Mishra Mr. Pradeep Mohan Mr. V.K. Nigam Mr. Chandra Pal Mr. Keshav Ram (retired w.e.f. 31.10.2014 AN) Mr. V.P. Singh Mr. Y.P. Singh

#### Technical Officer 'A'

Mr. S.R. Ali Mr. D.S. Bisht Mr. D.K. Pal Mr. Dhirendra Sharma Dr. S.K. Singh Dr. S.M. Vethanayagam

#### Technical Assistant 'E'

Mr. Chandra Bali Mr. Sumit Bisht Dr. Nilay Govind (w.e.f. 01.04.2014) Mr. Avanish Kumar (w.e.f. 01.04.2014) Mr. M.S. Rana (w.e.f. 01.04.2014) Mr. Subhas C. Singh Mr. Ajay K. Srivastava (w.e.f. 01.04.2014) Mr. C.L. Verma

#### Technical Assistant 'D'

Mr. Pawan Kumar Mr. Om Prakash Ms. Kirti Singh

#### Technical Assistant 'A'

Mr. J. Baskaran Mr. A.K. Sharma Ms. Richa Tiwari Mr. Ram Ujagar

#### **Administrative Personnel**

Accounts Officer: Mr. N.B. Tewari

**Private Secretary** Mrs. M. Jagath Janani

#### Section Officer

Mrs. Ruchita Bose Mr. Hari Lal Mrs. Swapna Mazumdar Mrs. Pennamma Thomas **Stenographer:** Mr. Murukan Pillai

#### Assistant

Mr. Mishri Lal Mr. S.S. Panwar Mr. Rameshwar Prasad (Officiating) Mr. Gopal Singh Mr. K.P. Singh Mr. Avinash K. Srivastava Mrs. Renu Srivastava Mr. Koshy Thomas Mr. N.Unnikannan

Hindi Translator: Mr. Ashok K. Sharma

#### **Upper Division Clerk** Ms. Chitra Chatterjee Mrs. Sudha Kureel Ms. Manisha Tharu

**Lower Division Clerk** Mr. Rahul Gupta Ms. Anupam Jain

(The names are in alphabetical order according to 'surnames')



Mr. R.K. Mishra Mr. Mahesh Nayar Mr. Manoj Singh

#### Driver

Mr. Nafis Ahmed ('IV') Mr. D.K. Mishra ('IV') Mr. M.M. Mishra ('IV) Mr. V.P. Singh ('IV') Mr. P.K. Mishra ('III', w.e.f. 13.01.2015)

#### **Multi Tasking Staff**

MTS: Mr. K.C. Chandola

#### MTS 'II'

Mr. K.K. Bajpai Mr. Prem Chandra (retired w.e.f. 28.02.2015AN) Mr. Kesho Ram Mr. D.B. Kunwar Mr. Mohammad Shakil Mr. Mani Lal Pal Mr. Ram Dheeraj Mr. Bam Singh Mr. Ram Singh

#### MTS 'I'

Mr. R.K. Awasthi Ms. Bhawana Bajpai Mrs. Beena Mr. V.S. Gaikwad Mr. Hari Kishan Mr. Deepak Kumar Mr. Inder Kumar Mr. Raj Kumar Mr. Ramesh Kumar Mr. Shailesh Kumar Mr. Suneet Kumar Mr. Haradhan Mahanti Ms. Nandani Mr. Kailash Nath Mr. Mathura Prasad Mr. Ram Chander Mrs. Ram Kali Mr. Ram Kewal Mr. Ravi Shankar Mr. Ankit P. Singh Ms. Sandhya Singh

#### Attendant 'II'

Mr. K.N.Yadav (under suspension w.e.f. 25.05.2011)

#### **Sponsored Project Personnel**

- Mr. Mayank Shekhar, RA
- Ms. Nivedita Mehrotra, SRF
- Mr. Suman Sarkar, SRF
- Mr. Shamim Ahmad, SRF
- Ms. Ruchika Bajpai, JRF
- Mr. Arindam Chakraborty, JRF
- Ms. Surabhi Garg, JRF (tenure completed w.e.f. 12.09.2014)
- Ms. Jooly Jaiswal, JRF (resigned w.e.f. 30.04.2014 AN)
- Mr. Deepanshu Jayaswal, JRF (resigned w.e.f. 26.09.2014 AN)
- Ms. Kriti Mishra, JRF
- Mr. Premraj Uddandam, JRF
- Mr. Randheer Singh, JRF (tenure completed w.e.f. 28.03.2015)
- Mr. Akhilesh K. Yadava, JRF (tenure completed w.e.f. 30.06.2014)
- Mr. Syed Azharuddin, JRF
- Mr. Saurabh Gautam, JRF
- Mr. Raja Ram Verma, Project Assistant (resigned w.e.f. 06.02.2015)
- Mr. Saheb Lal Yadav, Field Assistant (tenure completed w.e.f. 30.06.2014)

#### **Retired Staff**



Mr. Keshav Ram

Dr. D.C. Saini Mr. Prem Chandra





### **Appointments**

- Dr. Ram Shukla, Registrar w.e.f. 01.01.2015.
- Dr. B. Sekar, Consultant w.e.f. 22.07.2014.
- Mr. Prem Praksh, Consultant w.e.f. 01.01.2015.


#### **Sponsored Project Personnel**

- Dr. Shambhu Kumar, Young Scientist (DST Project) w.e.f. 03.07.2014.
- Mr. Akhilesh Kumar Yadava, Research Associate w.e.f. 03.02.2015.
- Ms. Ipshita Roy, Junior Research Fellow w.e.f. 15.09.2014.
- Mr. Nand Kishore Sahoo, UGC-Junior Research Fellow w.e.f. 28.10.2014.

- Mr. Uttam Pandey, Junior Research Fellow w.e.f. 03.11.2014.
- Ms. Priyanka Joshi, Junior Research Fellow w.e.f. 27.01.2015.
- Mr. Vikram Singh, Junior Research Fellow w.e.f. 06.02.2015.
- Mr. Ashish Kumar Pal, Junior Research Fellow w.e.f. 13.03.2015.
- Ms. Shazi Farooqui, Project Assistant w.e.f. 01.09.2014.
- Mr. Saheb Lal Yadav, Project Assistant w.e.f. 03.02.2015.
- Mr. Raja Ram Verma, Field Assistant w.e.f. 06.02.2015.

### **Reservations and Concessions**

The Institute is following General Reservation Orders of the Government of India as applicable to Autonomous Bodies and amended from time to time for the reservations and concessions of Scheduled Castes (SC), Scheduled Tribes (ST), Other Backward Classes (OBC) and Physically Handicapped Persons for the posts meant for direct recruitment in Group 'A', 'B', 'C' and 'D' as per Govt. of India Orders.







From the Archives

Prof. Birbal Sahni, FRS delivering speech on the occasion of Foundation Stone laying ceremony



### AUDITOR'S REPORT

#### To,

### The Governing Body of The Birbal Sahni Institute of Palaeobotany 53, University Road, Lucknow

We have audited the attached Balance Sheet of "*Birbal Sahni Institute of Palaeobotany, Lucknow*" as at 31-Mar-2015 and also the Income and Expenditure account and Receipt & Payment account for the year ended on that date annexed thereto. These financial statements are the responsibility of Institute's management. Our responsibility is to express an opinion on these financial-statements based on our audit.

We conducted our audit in accordance with auditing standards generally accepted in India. Those Standards require that we plan and perform the audit to obtain reasonable assurance about whether the financial statements are free of material misstatement. An audit includes examining, on a test basis, evidence supporting the amounts and disclosures in the financial statements. An audit also includes assessing the accounting principles used and significant estimates made by management, as well as evaluating the overall financial statement presentation. We believe that our audit provides a reasonable basis for our opinion

Further to our comments in the "Annexure-A" attached to above, we report that:

- (i) We have obtained all the information and explanations, which to the best of our knowledge and belief were necessary for the purposes of our audit;
- (ii) In our opinion, proper books of account as required by law have been kept by the Institute so far as appears from our examination of those books;
- (iii) The Balance Sheet, Income & Expenditure account and Receipt & Payment account dealt with by this report are in agreement with the books of account;
- (iv) In our opinion and to the best of our information and according to the explanations given to us, the said accounts give the information, in the manner so required and give a true and fair view in conformity with the accounting principles generally accepted in India;
  - a) In the case of the Balance Sheet, of the state of affairs of the Institute as at 31st March 2015;
  - b) In the case of the Income and Expenditures account, of the surplus for the year ended on that date; and
  - c) In the case of Receipt & Payment account, of the receipts and payments of the Institute for the year ended on that date.

#### For Khanna Thaker & Company Chartered Accountants



CA. Abhinav Khanna (Partner) Membership No- 405987 FRN-001265C

Place : Lucknow Date : September 7, 2015



# ANNEXURE - 'A'

#### (Annexed to and forming part of the Audit Report for the year ended 31.03.2015) BIRBAL SAHNI INSTITUTE OF PALAEOBOTANY, 53 UNIVERSITY ROAD, LUCKNOW AUDIT OBSERVATIONS F.Y.2014-15

Sl. No.	Particulars	Action Taken			
1.	ACCOUNTS: Single entry system was prevalent till 2012, in current year double entry system have been adopted throughout the year as per cash system of accounting but still it needs improvement in some areas. Further, the Institute has also implemented computerised accounting from FY 2012-13 onwards.	required to b administration	e implement with the gui	ed in other idance/super	r Sections/Units of the rvision of the Chartered
2.	Advances unsettled and pending for recovery/ adjustment as on 31.03.2015			ce, adjustm	ents have been made as
	(₹ 12,48,47,158.89) under different heads out of amount advanced upto 14-15, are to	Detail/purpose	Amount	Adjustment	Remarks
	be properly taken care at Institute level for early adjustment thereof. Details of which are available in annexed schedule of		₹15,49,600/-	₹13,72,176/-	Adjustment of outstanding advance of ₹ 1,77,424/- is in process
	unsettled advances.	Advance to members of staff for House Building, Conveyance and festivals	₹40,77,521/-	salary of the s	being made from the monthly members of staff regularly
		Advance to Parties by means of letter of credit for purchase of equipments	₹9,79,94,240/-	advance paid are received are in progres installation at	e equipments against the by means of letters of credit and installation of the same ss. On receipt of satisfactory nd bills, adjustments will be lement of the advance.
3.	A certificate in prescribed format from school principals should be taken from employees while claiming RTF but such format found blank in all cases.	submitted in certificate from	prescribed n the Principa is made on	form either al as per ru submission	fee is required to be with fee receipts or les on the subject and as of fee receipts without bl.
4.	TDS amounting to Rs. 50,78,171.00 is pending for refund/ adjustment with Income Tax Department. Mainly this issue is pending for want of Exemption Certificate from the Department and as per concerned authority of the institute, it is pending at their end and being followed up by the Institute. However serious efforts are required to be made by the Institute to recover said amount.	financial year of Direct Taxe refund of TDS efforts are bein	2013-2014 a es, Govt. of I 5 deducted a	s per Notifi ndia. Req re pending	cation of Central Board uests of the Institute for with the authorities and

Sl. No.	Particulars					Action Taken
	Fund wise TDS details are given as follows:				's:	
	Financial Year	GPF	CPF	Pension	Total	
	2014-15 2013-14	1,76,942.00 295,674.00		4,45,207.00	6,22,149.00 11,41,660.00	
	2012-13	284,217.00	8,483.00	785,487.00	1,078,187.00	
	2011-12 2010-11	161,052.00 354,549.00			759,852.00 848,068.00	
	2009-10	125,377.00		108,904.00	236,519.00	
	2008-09 2007-08	116,654.00 21,033.00	-	2,223.00 2,880.00	118,877.00 23,913.00	
	2006-07	28,916.00	-	71,663.00	100,579.00	
	2005-06 Total	86,188.00 16,50,602.00	- 46,827.00	62,179.00 33,80,742.00	148,367.00 50,78,171.00	
5.	properly, acquired and closin shows acc result in Fixed as	FAR shot assets durin ng balances quisition/ di difficulty sets schedu d with Curi	uld discl ng the ye . But FA isposal du of calcu ule of p	ose openin ear, assets o R kept by in uring the yea lation of o previous co		Efforts are being made for preparation of Assets Registers as required by the Auditors and will be shown to the next Audit.
6.	Year 20 Assets cr Depreciat Assets cr charging	14-2015 fig eated upto tion while eated durin, of Deprecia ag policy sh	gures rep 2013-201 figures re g the repo ation. It is	orted under 4 are after eported und orting perio	er the head	
	Register should d during th balances. acquisitio in difficu assets so	haven't be isclose opene year, as But FAR on/ disposal alty of cal- chedule of d with Cur	een mair ening bal ssets disp kept by during th culation previou	tained pro lances, acq posed off institute le year and of deprecia s year cou	ixed Assets perly, FAR uired assets and closing only shows it will result ation. Fixed ald not be k of proper	as required by the Auditors and will be shown to the next Audit.
7					aintained in them from	

(N B Tewari) Accounts Officer

Rand

(Ram Shukla) Registrar

Smail hope

(Sunil Bajpai) Director



#### Form of Financial Statements (Non-Profit Organizations)

### Birbal Sahni Institute of Palaeobotany, Lucknow Balance Sheet as at March 31, 2015

(Amount - Rs.)

CORPUS/CAPITAL FUND AND LIABILITIES	Schedule	Current Year	Previous Year
CORPUS/CAPITAL FUND	1	207,331,084.72	168,225,772.24
RESERVES ANS SURPLUS	2	33,210,903.00	33,210,903.00
EARMARKED/ENDOWMENT FUNDS	3	302,959,341.98	258,014,208.49
SECURED LOANS AND BORROWINGS	4	-	-
UNSECURED LOANS AND BORROWINGS	5	-	-
DEFERRED CREDIT LIABILITIES	6	-	-
CURRENT LIABILITIES AND PROVISIONS	7	18,060,814.64	5,787,756.64
TOTAL		561,562,144.34	465,238,640.37
ASSETS			
FIXED ASSETS	8	93,519,397.54	101,084,811.67
INVESTMENTS-FROM EARMARKED/ENDOWMENT FUNDS	9	302,959,341.98	258,014,208.49
INVESTMENTS-OTHERS	10	23,187,598.00	22,063,744.00
CURRENT ASSETS,LOANS,ADVANCES ETC.	11	141,895,806.82	84,075,876.21
MISCELLANDEOUS EXPENDITURE			
(to the extent not written off or adjusted)			
TOTAL		561,562,144.34	465,238,640.37
SIGNIFICANT ACCOUNTING POLICIES	24		
CONTINGENT LIABILITIES AND NOTES ON ACCOUNTS	25		

For Khanna Thaker & Company

Chartered Accountants



CA. Abhinav Khanna (Partner)

(N B Tewari) Accounts Officer

Tenandi

Rand

Ina

(Ram Shukla) *Registrar* 

(Sunil Bajpai) Director



For Khanna Thaker & Company

Chartered Accountants

Form of Financial Statements (Non-Profit Organizations)

## Birbal Sahni Institute of Palaeobotany, Lucknow

Income and Expenditure Account for the period / year ending March 31, 2015

Fig. in Rupees

INCOME	Schedule	<b>Current Year</b>	Previous Year
Income from Sales/Services	12	1,088,937.00	892,668.00
Grants/subsidies ( OB, Deposit A/C and Transfer from Cap. Fund)	13	276,770,000.00	264,825,000.00
fees/Subscriptions	14	-	-
Income from Investments (Income on Invest. From earmarked/endow. Funds transferred to Funds)	15	1,123,854.00	3,063,365.00
Income from Royalty, Publication etc.	16	435,364.00	122,700.00
Interest Earned	17	6,352,695.81	3,518,963.02
Other Income/Adjustments	18	2,044,594.00	1,095,433.00
Increase/(decrease)in stock of Finished goods and works-in-progress	19	-	-
TOTAL(A)		287,815,444.81	273,518,129.02
EXPENDITURE			
Establishment Expenses	20	189,703,311.00	171,663,177.00
Other Administrative Expenses etc.	21	39,700,098.20	42,821,062.80
Expenditure on Grants, Subsidies etc.	22	-	-
Interest	23	-	-
Depreciation (Net Total at the year-end-corresponding to Schedule 8)		13,862,953.13	14,128,086.43
TOTAL (B)		243,266,362.33	228,612,326.23
Balance being excess of Income over Expenditure( <b>A-B</b> )		44,549,082.48	44,905,802.79
Transfer to Special Reserve (Specify each)		6,000,000.00	13,100,000.00
Transfer to/from General Reserve to Pension Fund		-	
BALANCE BEING SURPLUS/DEFICIT CARRIED TO CORPUS/CAPITAL FUND		38,549,082.48	31,805,802.79
SIGNIFICANT ACCOUNTING POLICIES	24		
CONTINGENT LIABILITIES AND NOTES ON ACCOUNTS	25		

(N B Tewari) Accounts Officer

Jack

Rand

Registrar

Ina (Ram Shukla)

(Sunil Bajpai) Director

MIHAR TAB AND
$\smile$

Fig. in Rupees

-	ć
Form of Financial Statements (Non-Profit Organizations) Birbal Sahni Institute of Palaeobotany, Lucknow	and Demonte Account for the new of / more and all Meanly 31
izat	
gan Luc	
Š,	-
ofit	0
-Pr-	1
Von	•
ts () Pal	1
of	414
uten	J
Sta	
cial Ins	
nan hni	
f Fi Sal	
m o Dal	
Birk	1
	1

Receipts and Payments Account for the period / year ended March 31, 2015

RECEIPT			PAYMENTS		
	Current Year	Previous Year		Current Year	Previous Year
I. Opening Balances			1) Expenses		
a) Cash in hand			a) Establishment Expenses(Corresponding to Schedule 20)	189,703,311.00	171,663,177.00
b) Bank Balances	5,777,387.32	22,287,901.00	b) Administrative Expenses(Corresponding to Schedule 21)	39,700,098.20	42,821,062.80
i) In current accounts					
ii) In deposit accounts					
iii) Endowment deposits					
iv) Salary Account					
II. Grants Received					
a) From Government of India	214,603,000.00	181,225,000.00	II) Payments made against funds for various projects	12,159,790.00	7,197,862.00
b) From State Government			(Name of the fund or project should be shown along with		
c) From other sources (details)	-		the particulars of payments made for each project)		
(Grant for capital & revenue exp.	62,167,000.00	83,600,000.00			
To be shown separately)					
d) Deposit Account					
III. Income on Investment from			III. Investments and deposits made		
a) Earmarked/Endow. Funds	•		a) Out of Earmarked/Endowment funds		
b) Own Funds ( Utilized)			b) Out of Own Funds (Investments-Others)		
IV. Interest Received			IV. Expenditure on Fixed Assets & Capital Work-in-Progress		
a) On Bank deposits	5,344,125.81	2,432,424.02	a) Purchase of Fixed Assets	6,297,539.00	23,867,520.29
b) Loans, Advances etc.	1,008,570.00	1,086,539.00	b) Expenditure on Capital Work-in-Progress		
V. Other Income (specify)			V. Refund of surplus money/ Loans		
i) Sale proceeds of Publications	435,364.00	93,411.00			
ii) Miscellaneous Income	2,044,594.00	1,124,722.00	a) To the Government of India		
iii) Sale of Services (Consultancy)	1,088,937.00	892,668.00	b) To the State Government		
iv) Group Insurance			c) To other providers of funds		
VI. Amount Borrowed			VI. Finance Charges (Interest)		
VII. Any other receipts (give details)			VII. Other Payments (Specify)		
(Pension Contribution)			i) Advances to Staff	12,939,753.00	11,656,440.00
Transfer from Reserve Fund	40,000,000.00	65,000,000.00	ii) Earnest Money Refunded	138,200.00	227,200.00
Net Receipt from Project	24,434,448.00	9,340,509.00	iii) Advances to Parties	75,564,488.39	80,528,265.00
TDS Refund	556,230.00		iv) Pension Fund	6,000,000.00	6,000,000.00
i) Recovery of Advances	41,965,128.39	41,634,540.39	v) Transfer to reserve & surplus	40,000,000.00	60,000,000.00
ii) Earnest Money Deposit	133,400.00	1,021,200.00	VIII. Closing Balances		
iii) FDR Matured			a) Cash in hand		
iv) Recovery from Parties			b) Bank Balances		
			i) In current accounts		
			ii) In deposit accounts		
			iii) Saving account	16,992,424.93	5,777,387.32
			iv) Endowment deposit account		
			v) TDS on other grant	62,580.00	
TOTAL	399,558,184.52	409,738,914.41		399,558,184.52	409,738,914.41

Annual Report 2014-2015





(Ram Shukla) Registrar



For Khanna Thaker & Company Chartered Accountants



www.bsip.res.in



Staff participating in Swatchh Bharat Mission

**army printing press** www.armyprintingpress.com Lucknow (0522) 6565333